




Better Naito Forever





Project Map



Better Naito Forever

SW Naito Fixing Our Streets Project

Project Timeline

Pre-2015: SW Naito Pkwy status quo

2015: Better Block volunteers implement Better Naito pilot

Two-week implementation during Rose Festival

2016: Better Block reinstalls pilot for three months

2017: PBOT takes over installation and maintenance

Five-month installation through summer

2018: City Council adopts Central City in Motion plan

- Proposed permanent Better Naito
- Seasonal installation remains indefinitely

2019: Design begins on Better Naito Forever

2022: PBOT completes construction on Better Naito Forever



Pre-2015: SW Naito Pkwy Status Quo



Google Streetview Image of SW Naito Pkwy at SW Yamhill St, Looking North (2009)

Pre-2015: SW Naito Pkwy Shortcomings


Festival Season in Waterfront Park





Photos showing festival operations along SW Naito Pkwy (~14 events annually)

Pre-2015: SW Naito Pkwy Shortcomings Congestion Along Waterfront Park Path



Waterfront Park Path Dimensions

Pre-2015: SW Naito Pkwy Shortcomings

Congestion Along Waterfront Park Path



Typical Waterfront Path Congestion







Waterfront Park altercations leave path users injured and scared



BikePortland Headlines

2015: Better Block Pilot

Better Block Volunteers



Festival Entrance During Pilot

Non-Entrance During Pilot

2017: Seasonal Installation Begins




Seasonal Better Naito Configuration

2022: Completed Project at SW Harvey Milk



2022: Completed Project at SW Harvey Milk



2022: Completed Project at NW Couch

