

INITIAL STUDY WITH PROPOSED MITIGATED NEGATIVE DECLARATION

Alameda CTC Rail Safety Enhancement Project

Project Location: Cedar Street, Addison Street, Bancroft Way, Berkeley, California, 94710 (APN: Cedar Street - 59-2318-4, Addison Street - 56-1954-11, Bancroft Way - 56-1950-5)

General Plan Designation: Manufacturing, Manufacturing Mixed-Use & Avenue Commercial

Project Description: The project proposes safety improvements to three existing at-grade rail crossings on Cedar Street, Addison Street, and Bancroft Way in the City of Berkeley in Alameda County. The improvements are designed to increase safety for motorists and pedestrians. Currently all three crossings consist of two-lane streets with paved median, sidewalks, and landscaping. Single-arm gates are present in each direction of traffic. Safety improvements include restricting access to Union Pacific Railroad (UPRR) tracks, improving signage, accessibility improvements, and other safety features. The safety improvements will require the construction of new driveway access to adjacent parcels. Additional improvements include new roadside signs, Americans with Disabilities Act (ADA) detectable pavers, "No Trespassing" signs, and security access gates/fencing.

March 2023

PREPARED FOR:

Alameda County Transportation Commission

PREPARED BY:

Circlepoint 42 S First Street, Suite D San José, CA 95113

INITIAL STUDY

Table of Contents

IN	ITIAL ST	UDY	1
1.		Introduction	1
	1.1	Purpose of an Initial Study	1
	1.2	Organization of this Initial Study	2
	1.3	CEQA Process	2
2		Executive Summary	6
	2.1	Project Overview	6
	2.2	Environmental Setting	6
	2.3	Environmental Factors Potentially Affected	7
3		Project Description	8
	3.1	Project Location and Setting	8
	3.2	Site Conditions	10
	3.3	Project Components	15
	3.4	Construction	15
	3.5	Operation	16
	3.6	Permits and Approvals	16
4		Evaluation of Environmental Impacts	17
	4.1	Aesthetics	18
	4.2	Agriculture and Forest Resources	21
	4.3	Air Quality	
	4.4	Biological Resources	31
	4.5	Cultural Resources	38
	4.6	Energy	44
	4.7	Geology and Soils	48
	4.8	Greenhouse Gas Emissions	53
	4.9	Hazards and Hazardous Materials	58
	4.10	Hydrology and Water Quality	64
	4.11	Land Use and Planning	
	4.12	Mineral Resources	
	4.13	Noise and Vibration	77
	4.14	Population and Housing	
	4.15	Public Services	91
	4.16	Parks and Recreation	
	4.17	Transportation/Traffic	
	4.18	Tribal Cultural Resources	
	4.19	Utilities and Service Systems	
	4.20	Wildfire	
	4.21	Mandatory Findings of Significance	

Technical Memoranda

All technical memoranda are incorporated by reference into the Initial Study. The technical memoranda referenced herein are available upon request.

List of Figures

Figure 1 Pr	oject Site Map	9
Figure 2 Ce	edar Street Crossing - Existing Conditions	11
_	ddison Street Crossing - Existing Conditions	
Figure 4 Ba	ncroft Way Crossing - Existing Condition	13
Figure 5 Illi	ustration of Typical Improvements	14
	pise Sensitive Receptors Locations	
list o	f Tables	
LIST O		
Table 3-1	Crossing Locations	8
Table 3-2	Existing Conditions	10
Table 3-3	Proposed Safety Improvements	15
Table 3-4	Permits and Approvals	16
Table 4-1	Federal and Ambient Air Quality Standards	25
Table 4-2	BAAQMD Air Quality Significance Thresholds	27
Table 4-3	Construction-Related Emissions	29
Table 4-4	Closest Sensitive Receptors	78
Table 4-5	Significance of Increases in Exposure to Traffic Noise	80
Table 4-6	Noise Standard for Mobile Equipment	81
Table 4-7	Noise Standard for Stationary Equipment	82
Table 4-8	Typical Construction Equipment Noise Levels	
Table 4.0	Project Construction Noise Levels	

Attachments

Attachment A. Basis of Design Drawings

List of Acronyms and Abbreviations

AB Assembly Bill

ABAG Association of Bay Area Governments

Alameda CTC Alameda County Transportation Commission

BAAQMD Bay Area Air Quality Management District

BFD Berkeley Fire Department

BMPs Best Management Practices

BPD Berkeley Police Department

Caltrans California Department of Transportation

CARB California Air Resources Board

CDFW California Department of Fish and Wildlife

CEQA California Environmental Quality Act

CO₂ carbon dioxide

CO₂e carbon dioxide equivalents

City City of Berkeley

CNEL Community Noise Equivalent Level

CRHP California Register of Historic Places

CRHR California Register of Historic Resources

dB Decibel

dBA A-weighted decibel scale

DTSC Department of Toxic Substances Control

EBMUD East Bay Municipal Utility District

EIR Environmental Impact Report

FHSZ Fire Hazard Severity Zones

GHG Greenhouse gas

O₃ Ground-level Ozone

I-80 Interstate 80

Ldn Day-Night Noise Level

MBTA Migratory Bird Treaty Act

NAHC Native American Heritage Commission

NFIP National Flood Insurance Program

NRHP National Register of Historic Places

NO_x nitrogen oxides

PG&E Pacific Gas and Electric

PM particulate matter

PRC California Public Resource Code

ROG reactive organic gases

RWQCB Bay Regional Water Quality Control Board

SLF Sacred Lands File

SB Senate Bill

SMARA Surface Mining and Reclamation Act

SWPPP Storm Water Pollution Prevention Plan

SPRR Southern Pacific Railroad

SSMP Sewer System Management Plan

SWRCB State Water Resources Control Board

TAC toxic air contaminants

U.S. EPA United States Environmental Protection Agency

UPRR Union Pacific Railroad

VMT vehicle miles travelled

INITIAL STUDY

1. Introduction

An application for proposed safety improvements at three existing at-grade rail crossings in the City of Berkeley has been submitted to the Berkeley Planning and Development Department for discretionary review. The Alameda County Transportation Commission ("Alameda CTC"), as Lead Agency, has determined that the project is subject to the California Environmental Quality Act ("CEQA"), and that the preparation of an Initial Study is required.

This Initial Study evaluates the potential environmental effects that could result from the construction and operation of the proposed Project. This Initial Study has been prepared in accordance with CEQA (Public Resources Code §21000 et seq.), and the State CEQA Guidelines (Title 14, California Code of Regulations, §15000 et seq.). The Alameda CTC uses Appendix G of the State CEQA Guidelines as the thresholds of significance unless another threshold of significance is expressly identified in the document.

Based on the analysis provided within this Initial Study, the Alameda CTC has concluded that, with incorporation of the identified mitigation as agreed to by the Applicant, the Project would not result in significant impacts on the environment and, therefore, that the preparation of an Initial Study/Mitigated Negative Declaration is appropriate under CEQA.

1.1 Purpose of an Initial Study

The CEQA was enacted in 1970 with several basic purposes, including: (1) to inform governmental decision makers and the public about the potential significant environmental effects of proposed projects; (2) to identify ways that environmental damage can be avoided or significantly reduced; (3) to prevent significant, avoidable damage to the environment by requiring changes in projects through the use of feasible alternatives or mitigation measures; and (4) to disclose to the public the reasons behind a project's approval even if significant environmental effects are anticipated.

An Initial Study is a preliminary analysis conducted by the Lead Agency, in consultation with other agencies (responsible or trustee agencies, as applicable), to determine whether there is substantial evidence that a project may have a significant effect on the environment. If the Initial Study shows that there is no substantial evidence, in light of the whole record before the agency, that the project may have a significant effect on the environment, the Lead Agency shall prepare a Negative Declaration. If the Initial Study identifies potentially significant effects but that revisions have been made by or agreed to by the applicant that would avoid the effects or mitigate the effects to a point where clearly no significant effects would occur, a Mitigated Negative Declaration is appropriate. If the Initial Study concludes that neither a Negative Declaration nor Mitigated Negative Declaration is appropriate, an Environmental Impact Report ("EIR") is normally required.¹

¹ State CEQA Guidelines Section 15063(b)(1) identifies the following three options for the Lead Agency when there is substantial evidence that the project may cause a significant effect on the environment: "(A) Prepare an EIR, or (B) Use a previously prepared EIR which the Lead Agency determines would adequately analyze the project at hand, or (C) Determine, pursuant to a

1.2 Organization of this Initial Study

This Initial Study is organized into sections as follows:

1. Introduction

Describes the purpose and content of the Initial Study and provides an overview of the CEQA process.

2. Executive Summary

Provides Project information, identifies key areas of environmental concern, and includes a determination whether the project may have a significant effect on the environment.

3. Project Description

Provides a description of the environmental setting and the Project, including project characteristics and a list of discretionary actions.

4. Evaluation of Environmental Impacts

Contains the completed Initial Study Checklist and discussion of the environmental factors that would be potentially affected by the Project.

1.3 CEQA Process

In compliance with the State CEQA Guidelines, the Alameda CTC, as the Lead Agency for the project, will provide opportunities for the public to participate in the environmental review process. As described below, throughout the CEQA process, efforts will be made to inform, contact, and solicit input on the project from various government agencies and the general public, including stakeholders and other interested parties.

Initial Study

At the onset of the environmental review process, the Alameda CTC prepared this Initial Study to determine if the proposed Project may have a significant effect on the environment. This Initial Study determined that the proposed Project could have potentially significant environmental impacts, but that the identified mitigation measures which the Applicant agreed to incorporate into the Project would avoid or reduce such impacts to a point where clearly no significant impacts would occur.

A Notice of Intent to Adopt a Mitigated Negative Declaration ("MND") or Negative Declaration ("ND") is provided to inform the general public, responsible agencies, trustee agencies, and the county clerk of the availability of the document and the locations where the document can be reviewed. A 20-day review period (or 30-day review period when the document is submitted to the State Clearinghouse for state agency review) is identified to allow the public and agencies to review the document. The notice is mailed to any interested parties and is noticed to the public through publication in a newspaper of general circulation.

The decision-making body then considers the Mitigated Negative Declaration or Negative Declaration, together with any comments received during the public review process, and may adopt the MND or ND

program EIR, tiering, or another appropriate process, which of a project's effects were adequately examined by an earlier EIR or negative declaration.

and approve the project. In addition, when approving a project for which an MND or ND has been prepared, the decision-making body must find that there is no substantial evidence that the project will have a significant effect on the environment, and that the ND or MND reflects the lead agency's independent judgement and analysis. When adopting an MND, the lead agency must also adopt a mitigation monitoring and reporting program to ensure that all proposed mitigation measures are implemented to mitigate or avoid significant environmental effects.

2 Executive Summary

Project Title	Alameda CTC Rail Grade Crossing Safety Enhancement Program – Berkeley (Cedar, Addison, Bancroft)		
Lead Agency and address	Alameda County Transportation Commission 1111 Broadway #800, Oakland, CA 94607		
Staff Contact	Jhay Delos Reyes		
Phone Number	510-208-7469		
Email Address	jdelosreyes@alamedactc.org		
Project Location	Cedar Street, Addison Street and Bancroft Way		
Property Owner/Project Sponsor	City of Berkeley/Alameda County Transportation Commission		
Property APN	Cedar Street - 59-2318-4, Addison Street - 56-1954-11, Bancroft Way - 56-1950-5		
General Plan Designation	Manufacturing, Manufacturing Mixed-Use & Avenue Commercial		
Zoning	Mixed Use/Light Industrial ("MULI"), Manufacturing & West Berkeley Commercial ("C-W")		
Council District	Rashi Kesarwani-District 1 Terry Taplin-District 2		
Applicant	Alameda County Transportation Commission		
Address	1111 Broadway #800, Oakland, CA 94607		
Phone Number	(510) 208-7400		
	1		

2.1 Project Overview

The project proposes safety improvements to three existing at-grade rail crossings on Cedar Street, Addison Street, and Bancroft Way in the City of Berkeley in Alameda County. The improvements are designed to increase safety for motorists and pedestrians. Currently all three crossings consist of two-lane streets with paved median, sidewalks, and landscaping. Single-arm gates are present in each direction of traffic. Safety improvements include restricting access to UPRR tracks, improving signage, accessibility improvements, and other safety features. The safety improvements will require the construction of new driveway access to adjacent parcels. Additional improvements include new roadside signs, Americans with Disabilities Act ("ADA") detectable pavers, "No Trespassing" signs, and security access gates/fencing.

2.2 Environmental Setting

The project site consists of three existing at-grade rail crossings in the City of Berkeley in Alameda County. The crossings are in the same general area of western Berkeley in predominantly business, commercial, and light industrial areas. The crossings are along UPRR tracks where UPRR tracks intersect

with local streets. The crossings are listed in Table 3-1 below and Figure 1. Detailed drawings of each crossing are included in this initial study as Attachment A.

2.3 Environmental Factors Potentially Affected

The environmental factors checked below would be potentially affected by this project, involving at least one impact that is a "Potentially Significant Impact" as indicated by the checklist included in Section 4, Evaluation of Environmental Impacts.

Aesthetics	Agriculture & Forestry Resources
	⊠ Biological Resources
□ Cultural Resources	Geology & Soils
Greenhouse Gas Emissions	🔀 Hazards & Hazardous Materials
Hydrology & Water Quality	Land Use & Planning
Mineral Resources	Noise & Vibration
Population & Housing	Public Services
Parks & Recreation	☐ Transportation & Circulation
☐ Tribal Cultural Resources	Utilities & Service Systems
Mandatory Findings of Significance	

All impacts would be reduced to less-than-significant levels with adherence to applicable policies, and regulations, and incorporation of best management practices ("BMPs") and conditions of approval, and mitigation measures discussed in Section 4, Evaluation of Environmental Impacts.

3 Project Description

3.1 Project Location and Setting

The project site consists of three existing at-grade rail crossings in the City of Berkeley ("City") in Alameda County, California. Crossings are in the western portion of Berkeley in predominantly business, commercial, and light industrial areas. Alameda CTC is the Lead Agency under the CEQA. The crossings are along UPRR tracks where they intersect with local streets. Each crossing is listed from north to south in Table 3-1 below, which notes jurisdiction and local street intersections. The Map ID number corresponds to crossing locations as shown on Figure 1.

Table 3-1 Crossing Locations

Jurisdiction	Intersection	Map ID
Berkeley	Cedar Street	1
Berkeley	Addison Street	2
Berkeley	Bancroft Way	3

Source: Alameda CTC, 2021

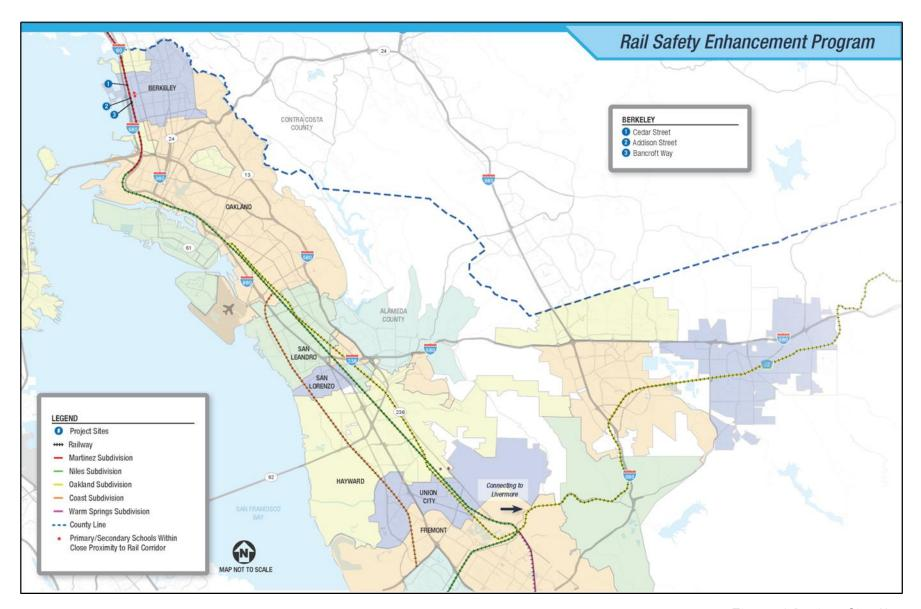


Figure 1 Project Site Map

3.2 Site Conditions

Land use and zoning surrounding the crossings consists of General Plan designations of Manufacturing, Manufacturing Mixed-Use, and Avenue Commercial. Zoning consists of Mixed Use/Light Industrial ("MULI"), Manufacturing, and West Berkeley Commercial ("C-W"). Development immediately surrounding the crossing locations is predominantly warehouse, aggregate distribution, parking lots, and manufacturing interspersed with commercial and business/office park uses.

The existing land within and around the crossings is predominantly impervious except for the gravel ballast associated with the UPRR tracks. All three local streets are two-lane streets. The existing railroad crossing consists of single-arm gates (one in each direction) with lights and street painting at the crossing location. The existing conditions at each crossing location are described in detail in Table 3-2.

Table 3-2 Existing Conditions

Intersection	Description	Map ID
Cedar Street	Two-lane street with paved median, sidewalks, and landscaping. Predominately impervious surfaces except at landscaped areas and UPRR gravel ballast. Single-arm gates in each direction of traffic.	1
Addison Street	Two-lane street with paved median, sidewalks, and landscaping. Predominately impervious surfaces except at landscaped areas and UPRR gravel ballast. Single-arm gates in each direction of traffic.	2
Bancroft Way	Two-lane street with paved median, sidewalks, and landscaping. Predominately impervious surfaces except at landscaped areas and UPRR gravel ballast. Single-arm gates in each direction of traffic.	3

Source: Circlepoint, 2021

Figure 2 shows existing conditions at the Cedar Street crossing, Figure 3 shows the existing conditions at the Addison Street crossing and Figure 4 shows the existing conditions at the Bancroft Way crossing. Each photograph is taken from the east side of the crossing looking west. Figure 5 depicts the typical improvements proposed at each crossing in the program for illustrative purposes.



Figure 2 Cedar Street Crossing - Existing Conditions



Figure 3 Addison Street Crossing - Existing Conditions



Figure 4 Bancroft Way Crossing - Existing Condition

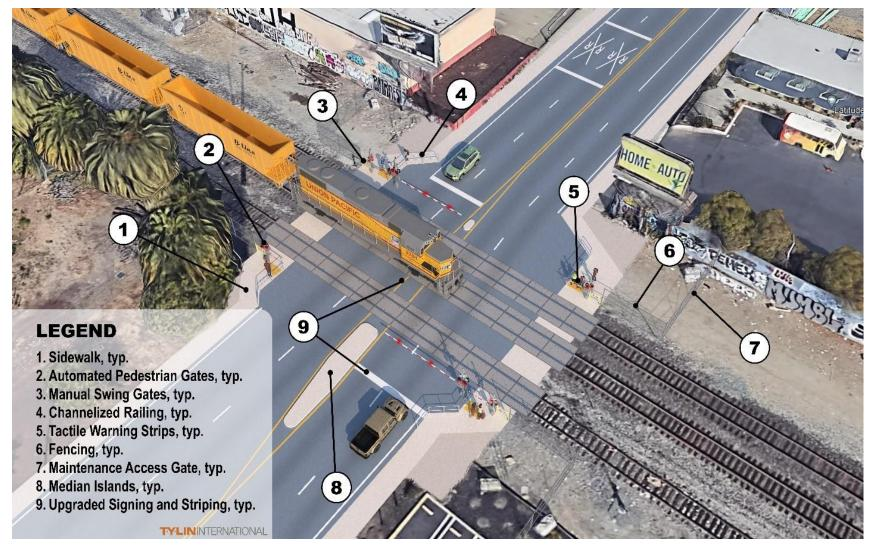


Figure 5 Illustration of Typical Improvements

3.3 Project Components

The project consists of rail safety improvements to existing at-grade rail crossings. The improvements will improve safety for motorists and pedestrians. This includes restricting access to UPRR tracks, improving signage, accessibility improvements, and other safety features. The safety improvements will require the construction of new driveway access to adjacent parcels. The proposed safety improvements at each crossing are listed in Table 3-3.

Table 3-3 Proposed Safety Improvements

Intersection	Description	Excavation/Grading	Map ID
Cedar Street	The following improvements are proposed: Remove portions of existing pavement/concrete Install new roadway striping/pavement marking, roadside signs, curb and gutter, security access gates/fencing, pavement, ADA detectable pavers, single-arm gate and cantilever, and "No Trespassing" signs Add new driveway	The project will require ground disturbing work, excavation, grading for creation of a new driveway.	1
Addison Street	The following improvements are proposed: Remove portions of existing pavement/concrete Relocate existing fire hydrant and lighting feature Install new roadside signs, delineators, curb and gutter, security access gates/fencing, pavement, ADA detectable pavers, "No Trespassing" signs, and new sidewalk Add new driveway	The project will require ground disturbing work, excavation, grading for creation of a new driveway.	2
Bancroft Way	The following improvements are proposed: Remove portions of existing pavement/concrete Install new roadway striping/pavement marking, roadside signs, raised medians, curb and gutter, security access gates/fencing, pavement, ADA detectable pavers, "No Trespassing" signs, and new sidewalk Add new driveway	The project will require ground disturbing work, excavation, grading for creation of a new driveway.	3

Source: Alameda CTC, 2021

3.4 Construction

Construction of the project is anticipated to take approximately 12 months, beginning in in the third quarter of 2023, and concluding in the third quarter of 2024. Construction at each crossing will generally include:

- Temporary closure of the crossing with an appropriate detour
- Removal of outdated or non-functioning crossing control equipment, fencing, signage, pavement, and other materials
- Installation of new fencing, crossing control equipment, signage, sidewalks and pavement, and other safety features

The following crossings have unique elements or requirements for their construction:

- Cedar Street: Construct new driveway and install new fencing at new driveway location on southwest side of intersection for aggregate distribution site.
- Addison Street: Construct new driveway further west on Addison Street, relocate existing fire
 hydrant and lighting feature, remove on-street parking and construct gate and curb and gutter
 in new location on southwest side of intersection for Pacific West Chemical.
- Bancroft Way: Construct new driveway and install new fencing at new driveway location further west on Bancroft Way on northwest side of intersection for aggregate distribution site.

3.5 Operation

During operation, vehicular traffic and pedestrians will be able to use the crossings as they do under existing conditions, but with improved safety. Operation of the project would require electricity for single-arm gates in each direction of traffic but would otherwise not require the use of utilities. Operation of the project would not change the frequency or speed of existing trains along UPRR tracks or effect the volume of vehicles using the crossing. The improvements may provide the groundwork for local agencies to pursue a federal "quiet zone" designation, but this would be completed by the local agencies as a separate project.

3.6 Permits and Approvals

Required permits and approvals are listed in Table 3-4 below. In addition, agreements for work within City ROW for which UPRR has an easement will be acquired prior to construction.

Table 3-4 Permits and Approvals

Permitting Agency	Permit/Approval	Timing
City of Berkeley	Encroachment Permit for construction in City ROW	Prior to ground disturbance

Source: Circlepoint, 2021

4 Evaluation of Environmental Impacts

This Initial Study evaluates impacts based on the CEQA Guidelines Appendix G Environmental Checklist:

- No Impact indicates that there is no impact.
- Less than Significant Impact indicates that, while there is some impact, the impact does not exceed identified thresholds.
- Less than Significant with Mitigation Incorporated indicates that a potentially significant and/or significant impact has been identified in the course of this analysis and mitigation measures have been provided to reduce a potentially significant impact and/or significant impact to a less-than-significant level.
- Significant Impact indicates that not all impacts have been reduced to less-than-significant and an EIR will be required. As noted previously, mitigation measures developed for this project reduce any significant impacts to a less-than-significant level and an EIR will not be required.
- Section XVIII, Mandatory Findings, discusses cumulative impacts. Cumulative impacts are two or more individual effects, which when combined, are considerable or which compound or increase other environmental impacts. Cumulative impacts can result from individually minor but collectively significant projects taking place over time. If a significant cumulative impact is identified, the project's contribution to the significant cumulative impact is considered.

The environmental factors checked below would be potentially affected by the project, involving at least one impact that is a potentially significant or significant impact as indicated by the checklist on the following pages. Mitigation measures have been provided for each significant impact, reducing all to a less-than-significant level.

Aesthetics	Agriculture & Forestry Resources
Air Quality	Biological Resources
Cultural Resources	Energy
Geology & Soils	Greenhouse Gas Emissions
Hazards & Hazardous Materials	☐ Hydrology & Water Quality
Land Use & Planning	Mineral Resources
Noise & Vibration	Population & Housing
Public Services	Parks & Recreation
Transportation/Traffic	Tribal Cultural Resources
Utilities & Service Systems	Wildfire
Mandatory Findings of Significance	

4.1 Aesthetics

	Significant Impact	Less than Significant with Mitigation	Less-than- Significant Impact	No Impact
Would the project:				
a) Have a substantial adverse effect on a scenic vista?				\boxtimes
b) Substantially damage scenic resources, including but not limited to: trees, rock outcroppings, and historic buildings within a state scenic highway?				
c) In nonurbanized areas, substantially degrade the existing visual character or quality of public views of the site and its surroundings? (Public views are those that are experienced from publicly accessible vantage point). If the project is in an urbanized area, would the project conflict with applicable zoning and other regulations governing scenic quality?				
d) Create a new source of substantial light or glare which would adversely affect day or nighttime views in the area?				

Environmental Setting

The City of Berkeley's ("City") General Plan EIR, in conjunction with City's General Plan, are the primary sources for identifying and determining scenic vistas and scenic routes throughout the City.² The City's General Plan EIR discusses in detail the existing environmental conditions as they relate to environmental resources such as aesthetics. According to the General Plan EIR, views from Berkeley include the San Francisco Bay ("Bay"), the skyline of San Francisco, the Bay Bridge, the Golden Gate Bridge, and the Berkeley Hills. Public views of the Bay are available from University Avenue, and other major streets and sidewalks facing east and west, the Lawrence Hall of Science, City Hall, the Berkeley Pier, the Rose Garden, and numerous other parks and open space areas. Streets, sidewalks, building facades, and street trees and furniture are all elements that comprise the urban streetscape. Addition, deletion, and modification of any of these elements would affect the visual quality of the City.

The California Department of Transportation ("Caltrans") Scenic Highway Program has designated Interstate 580 ("I-580") as a scenic highway in the project vicinity. The I-580 designated scenic highway portion is approximately 2.9 mile southeast of the crossings.

² City of Berkeley. 2001. Berkeley Draft General Plan EIR. Prepared by LSA Associates Inc. 2001. Available: https://www.cityofberkeley.info/uploadedFiles/Planning_(new_site_map_walk-through)/Level_3_-_General/1intro.pdf. Accessed March 2021.

Scenic viewsheds are also important factors to consider when analyzing the aesthetic character of a project site. While a scenic vista is typically a singular scene or view, scenic viewsheds are areas of particular scenic or historic value deemed worthy of preservation against development and other changes.

The City's General Plan does not identify any scenic vistas or view corridors near the existing UPRR corridor. The Berkeley Hills are slightly visible from the Cedar Street, Addison Street and Bancroft Way crossings.³ The existing at-grade crossings are not located near any natural or historic features that are considered scenic resources by the City. The existing at-grade crossings are predominantly surrounded by warehouses, aggregate distribution, parking lots, and manufacturing interspersed with commercial businesses. The project would require minor surface alterations such as new roadway striping, pavement marking, roadside signs, security access gates, fencing, and new sidewalks. These improvements would generally be visible to pedestrians, bicyclists and motor vehicle drivers.

Regulatory Setting

Local

Berkeley General Plan

Various policies in the City's General Plan have been adopted for avoiding or mitigation visual impacts resulting from project development within the City. After review of the Berkeley General Plan, the following policies apply to the project:

Policy LU-1	Maintain the character of Berkeley as a special, diverse, unique place to live and work.
Policy LU-4	Preserve and enhance the aesthetic, environmental, economic, and social character of Berkeley through careful land use and design review decisions.
Policy LU-6	Ensure that all residential areas are safe and attractive places to live.
Policy LU-7	Preserve and protect the quality of life in Berkeley's residential areas through careful land use decisions.

Impact Discussion

a) Have a substantial adverse effect on a scenic vista?

No Impact. The existing crossings are not located in or near any scenic vistas identified by the City. Additionally, existing views from the existing crossings lack continuity and are dominated by manufacturing, industrial buildings, and commercial uses. Therefore, the project would not result impacts to a scenic vista, and no mitigation is required.

b) Substantially damage scenic resources, including but not limited to: trees, rock outcroppings, and historic buildings within a State scenic highway?

No Impact. According to Caltrans' state scenic highway maps, there are no designated or eligible scenic highways near the existing crossings. Additionally, the project improvements would be confined to the

³ City of Berkeley. 2003. City of Berkeley General Plan: A Guide for Public Decision Making. 2003. Available: https://www.cityofberkeley.info/Planning_and_Development/Home/General_Plan__A_Guide_for_Public_Decision-Making.aspx. Accessed March 2021.

existing rail crossings and would not include tall structures or substantial vertical features that could affect scenic views of the bay. The project would not obstruct views from other public viewpoints.

The project is not located within the viewshed of a state scenic highway and, as a result would not damage any trees, rock outcroppings, or historic buildings along a scenic highway. As discussed in Section 4.4, Biological Resources, the project site does not contain any trees that have been identified as scenic resources or as landmark trees with historical significance. Tree removal or trimming is not currently planned as part of the project. As discussed in Section 4.5, Cultural Resources, there are no historic buildings within the project site. Additionally, there are no rock outcroppings on the project site that would be damaged by the project. As such, implementation of the project would not substantially damage scenic resources. Therefore, no impact would occur and no mitigation is required.

c) In nonurbanized areas, substantially degrade the existing visual character or quality of public views of the site and its surroundings? (Public views are those that are experienced from publicly accessible vantage point). If the project is in an urbanized area, would the project conflict with applicable zoning and other regulations governing scenic quality?

Less than Significant. The project is located in an urbanized area and would require minor improvements at the three existing crossings to enhance safety. As discussed in Section 3.3, Project Components, improvements would include new signs, street markings, and security access gates. The existing crossings are surrounded by manufacturing, industrial, and commercial uses. While the crossings afford partial views of the Berkeley Hills, views are limited and obstructed be surrounding development. The project would not conflict with applicable zoning and other regulations governing scenic quality as no scenic vistas or view corridors are located near or adjacent to the existing crossings. Therefore, the project would have a less-than-significant impact on the visual character and quality of the site and vicinity, and no mitigation is required.

d) Create a new source of substantial light or glare which would adversely affect day or nighttime views in the area?

Less than Significant. While there would be lights associated with the project, such as street lighting and warning lights, these would be similar in nature to existing lighting features onsite. Therefore, the project would not affect day or nighttime views in the area. The impact would be less than significant, and no mitigation measures are required.

4.2 Agriculture and Forest Resources

	Significant Impact	Less than Significant with Mitigation	Less-than- Significant Impact	No Impact
Would the project:				
a) Convert Prime Farmland, Unique Farmland, or Farmland of Statewide Importance (Farmland), as shown on the maps prepared pursuant to the Farmland Mapping and Monitoring Program of the California Resources Agency, to nonagricultural use?				\boxtimes
b) Conflict with existing zoning for agricultural use, or Williamson Act contract?				\boxtimes
c) Conflict with existing zoning for, or cause rezoning of, forest land (as defined in Public Resources Code Section 12220(g)), timberland (as defined by Public Resources Code Section 4526), or timberland zoned Timberland Production (as defined by Government Code Section 51104(g))?				\boxtimes
d) Result in the loss of forest land or conversion of forest land to non-forest use?				\boxtimes
e) Involve other changes in the existing environment which, due to their location or nature, could result in conversion of Farmland, to non-agricultural use or conversion of forest land to non-forest use?				\boxtimes

Environmental Setting

Virtually all of the City's early agricultural lands have been converted to urban uses today, agricultural use in the City is limited to personal and community gardens.

The proposed improvements would take place at existing rail crossings in urbanized parts of the City. A review of the California Department of Conservation's Important Farmland Finder Interactive Map revealed that the existing crossings are classified as Urban and Built-Up Land and are not located near any land under the Williamson Act contract. There is no forest or timberland on or near the existing crossings.⁴

The California Department of Conservation administers the Farmland Mapping and Monitoring Program ("FMMP"), California's statewide agricultural land inventory. Four classifications of farmland are considered valuable: Prime Farmland, Farmland of Statewide Importance, Unique Farmland, and

⁴ California Department of Conservation. 2016. California Important Farmland Finder. Available: https://maps.conservation.ca.gov/DLRP/CIFF/. Accessed: March 2021.

Farmland of Local Importance. Any conversion of land within these classifications is typically considered an environmental impact under CEQA. Other categories of land that are not protected by the Department of Conservation include Grazing Land, Urban and Built-up Land, and Other Land. The existing crossings are designated as Urban and Built-up Land by the FMMP. There is no important farmland on or adjacent to the existing crossings.⁵

Regulatory Setting

State

California Land Conservation Act

The California Land Conservation Act of 1965, also referred to as the Williamson Act, enables local governments to enter into contracts with private landowners for the purpose of restricting specific parcels of land to agricultural or related open space use. In return, landowners receive property tax assessments which are much lower than normal because they are based upon farming and open space uses as opposed to full market value.

Farmland Mapping and Monitoring Program

The California FMMP provides maps and data to decision makers to assist them in making informed decisions regarding the planning of the present and future use of California's agricultural land resources.

Public Resource Code/California Government Code

Public Resources Code ("PRC") Section 12220(g) identifies forest land as land that can support a 10 percent native tree cover of any species under natural conditions, and that allows for management of one or more forest resources, including timber, aesthetics, fish and wildlife, biodiversity, water quality, recreation, and other public benefits.

PRC Section 4526 identifies timberland as land available for and capable of growing a crop of trees of any commercial species used to produce lumber and other forest products, including Christmas trees. Land owned by the federal government and land designated by the State Board of Forestry and Fire Protection as experimental forest land is excluded as timberland.

Government Code Section 51104(g) identifies timberland production zones as areas which have been zoned and are devoted to and used for growing and harvesting timer, or for growing and harvesting timber and compatible uses.

Impact Discussion

a) Convert Prime Farmland, Unique Farmland, or Farmland of Statewide Importance ("Farmland"), as shown on the maps prepared pursuant to the Farmland Mapping and Monitoring Program of the California Resources Agency, to nonagricultural use?

No Impact. The existing crossings are located in areas surrounded by manufacturing and industrial buildings, with limited commercial uses. The existing crossings are not designated by the California Department of Conservation as farmland of any type. Additionally, no lands adjacent to the existing

⁵ California Department of Conservation. 2016. California Important Farmland Finder. Available: https://maps.conservation.ca.gov/DLRP/CIFF/. Accessed: March 2021.

crossings are designated as farmland. As such, implementation of the project would not convert any farmland. No impact would occur, and no mitigation is required.

b) Conflict with existing zoning for agricultural use, a Williamson Act contract?

No Impact. The existing crossings are located in areas surrounded by manufacturing and industrial buildings, with limited commercial uses. The existing crossings are not designated by the California Department of Conservation as farmland of any type, nor are they under a Williamson Act contract. Additionally, no lands adjacent to the existing crossings are designated as farmland. As the existing crossings are not being used for agriculture, implementation of the project would not impact farmland and would not conflict with zoning for agricultural use or a Williamson Act contract. Therefore, no impact would occur, and no mitigation is required.

c) Conflict with (as defined in Public Resources Code Section 12220(g)), timberland (as defined by Public existing zoning for, or cause rezoning of, forest land Resources Code Section 4526), or timberland zoned Timberland Production (as defined by Government Code Section 51104(g))?

No Impact. The existing crossings are zoned for manufacturing and industrial uses and do not contain forest land or other similar resources. Areas surrounding the existing crossings are currently developed with manufacturing, light industrial, and limited commercial uses. The project would not conflict with timberland or timberland zoned production. As such, no impact would occur, and no mitigation is required.

d) Result in the loss of forest land or conversion of forest land to non-forest use?

No Impact. The existing crossings are zoned for manufacturing and industrial uses and do not contain forest land or other similar resources. Areas surrounding the existing crossings are currently developed with manufacturing, light industrial, and limited commercial uses. The project would not conflict with timberland or timberland zoned production, nor would the project result in loss of forest land or conversion of forest land to non-forest use. As such, no impact would occur, and no mitigation is required.

e) Involve other changes in the existing environment which, due to their location or nature, could result in conversion of Farmland, to non-agricultural use or conversion of forest land to non-forest use?

No Impact. As discussed above, the existing crossings are not located on or adjacent to land designated as farmland. Implementation of the project would not conflict with timberland or timberland zoned production, nor would it result in loss of forest land or the conversion of forest land to non-forest use. Therefore, no impact would occur, and no mitigation is required.

⁶ California Department of Conservation. 2019. Important Farmland Categories. 2019. Available: https://www.conservation.ca.gov/dlrp/fmmp/Pages/Important-Farmland-Categories.aspx. Accessed March 2021.

4.3 Air Quality

	Significant Impact	Less than Significant with Mitigation	Less-than- Significant Impact	No Impact
Would the project:				
a) Conflict with or obstruct implementation of the applicable air quality plan?				\boxtimes
b) Result in a cumulatively considerable net increase of any criteria pollutant for which the project region is non-attainment under an applicable federal or State ambient air quality standard?				
c) Expose sensitive receptors to substantial pollutant concentrations?				
d) Result in other emissions (such as those leading to odors) adversely affecting a substantial number of people?			\boxtimes	

Environmental Setting

The existing crossings are located in Alameda County within the San Francisco Bay Area Air Basin. Ambient air quality standards have been established at both the state and federal level for the San Francisco Bay Area Air Basin. The San Francisco Bay Area ("Bay Area") currently meets all ambient air quality standards with the exception of ground-level ozone (" O_3 "), respirable particulate matter (" PM_{10} ") and fine particulate matter ($PM_{2.5}$). High O_3 levels are caused by the cumulative emissions of reactive organic gases (" PO_3 ") and nitrogen oxides (" PO_3 ") and can aggravate respiratory and cardiovascular diseases, reduce lung function, and increase coughing and chest discomfort. High particulate matter levels can aggravate respiratory and cardiovascular diseases, reduce lung function, increase mortality (e.g., lung cancer), and result in reduced lung function growth in children.

Toxic Air Contaminants

Toxic air contaminants ("TAC") are a broad class of compounds known to cause morbidity or mortality (usually because they cause cancer) and include, but are not limited to, the criteria air pollutants listed above. TACs are found in ambient air, especially in urban areas, and are caused by industry, agriculture, fuel combustion, and commercial operations (e.g., dry cleaners). TACs are typically found in low concentrations, even near their source (e.g., diesel particulate matter near a freeway). Because chronic exposure can result in adverse health effects, TACs are regulated at the regional, state, and federal level.

These contaminants include airborne carcinogens and nuisance sources, such as odors or dust. While the meteorology is generally favorable for minimizing air pollution, the Bay Area is a source region for air quality problems in downwind communities. This impact is exacerbated by the frequent traffic congestion in Berkeley. Consequently, emission reductions in Berkeley will have a limited local benefit but will be an important contributor to attaining/maintaining clean air standards in the region.

Transportation is the major contributor to regional air pollution. Stationary sources (e.g., smokestack industries) were once important sources of both regional pollution as well as a local nuisance. Their role in the pollution picture—regionally and locally—has been substantially reduced in recent years by pollution control programs of the Bay Area Air Quality Management District ("BAAQMD").

The California Air Resources Board ("CARB") and the United States Environmental Protection Agency ("U.S. EPA") have adopted and implemented a number of regulations and emission standards for stationary and mobile sources to reduce emissions of diesel particulate matter. These include emission standards for off-road diesel engines, including backup generators, and regulatory programs that affect medium and heavy-duty diesel trucks that represent the bulk of diesel particulate matter emissions from California highways. The federal air and ambient air quality standards are depicted in Table 4-1.

Table 4-1 Federal and Ambient Air Quality Standards

Pollutant	Average Time	Federal Primary Standards	California Standards
Ozone	1-Hour		0.09 ppm
	8-Hour	0.070 ppm	0.070 ppm
Carbon Monoxide	8-Hour	9.0 ppm	9.0 ppm
	1-Hour	35.0 ppm	20.0 ppm
Nitrogen Dioxide	Annual	0.053 ppm	0.030 ppm
	1-Hour	0.100 ppm	0.18 ppm
Sulfur Dioxide	Annual		
	24-Hour		0.04 ppm
	1-Hour	0.075 ppm	0.25 ppm
PM ₁₀	Annual	- -	20 μg/m3
	24-Hour	150 μg/m3	50 μg/m3
PM _{2.5}	Annual	12 μg/m3	12 μg/m3
	24-Hour	35 μg/m3	
Lead	30-Day Average		1.5 μg/m3
	3-Month Average	0.15 μg/m3	

Source: Environmental Protection Agency, 1990

ppm = parts per million; µg/m3 = micrograms per cubic meter

Regulatory Setting

Federal

40 Code of Federal Regulation 93.126

The 40 Code of Federal Regulation ("CFR") 93.126, Exempt Projects, lists highway and transit project types that are exempt from the requirement to determine conformity. Such projects may proceed toward implementation even in the absence of a conforming transportation plan and Transportation

Improvement Program ("TIP"). Such project is not exempt if the Metropolitan Planning Organization in consultation with other or the Federal Transit Administration ("FTA") (in the case of a transit project) concur that it has potentially adverse emissions impacts for any reason. States and Metropolitan Planning Organizations must ensure that exempt projects do not interfere with transportation control measures implementation.

State

CARB

CARB and the U.S. EPA have adopted and implemented a number of regulations and emission standards for stationary and mobile sources to reduce emissions of diesel particulate matter ("DPM"). These include emission standards for off-road diesel engines, including backup generators, and regulatory programs that affect medium and heavy-duty diesel trucks that represent the bulk of DPM emissions from California highways.

Sensitive Receptors

CARB has identified the following persons who are most likely to be affected by air pollution: infants, children under 18, the elderly over 65, athletes, and people with cardiovascular and chronic respiratory diseases. These groups are classified as sensitive receptors. Locations that may contain a high concentration of these sensitive population groups include residential areas, hospitals, daycare facilities, elder care facilities, elementary schools, churches and places of assembly, and parks. The closest sensitive receptors to the project sites are residential developments that include single-family homes located east of the Cedar Street rail crossing, a multi-family residential development adjacent to the Addison Street rail crossing, and single-family homes southwest of the Bancroft Way crossing.

Regional

BAAQMD

The BAAQMD is the regional agency tasked with managing air quality in the region. At the state level, CARB (a part of the California Environmental Protection Agency) oversees regional air district activities and regulates air quality at the state level. The BAAQMD has published CEQA Air Quality Guidelines that are used in this analysis to evaluate air quality impacts.

Significance Thresholds

In June 2010, BAAQMD adopted thresholds of significance to assist in the review of projects under CEQA. These thresholds were designed to establish the level at which BAAQMD believed air pollution emissions would cause significant environmental impacts under CEQA.

The significance thresholds identified by BAAQMD in their latest version of their BAAQMD CEQA Air Quality Guidelines issued in May 2017 and used in this analysis are summarized in Table 4-2. BAAQMD also notes for TACs that "[a]n excess cancer risk level of more than 10 in one million, or a non-cancer

(i.e., chronic or acute) hazard index greater than 1.0 would be a cumulatively considerable contribution."⁷

Table 4-2 BAAQMD Air Quality Significance Thresholds

Criteria Air Delluterat	Construction Thresholds	Operational Thresholds		
Criteria Air Pollutant	Average Daily Emissions (lbs./day)	Average Daily Emissions (lbs./day)	Annual Average Emissions (tons/year)	
ROG	54	54	10	
NO _x	54	54	10	
PM ₁₀	82 (Exhaust)	82	15	
PM _{2.5}	54 (Exhaust)	54	10	

Source: Kimley Horn, 2021

Note: ROG = reactive organic gases, NOx = nitrogen oxides, PM_{10} = course particulate matter or particulates with an aerodynamic diameter of 10 micrometers (μ m) or less, $PM_{2.5}$ = fine particulate matter or particulates with an aerodynamic diameter of 2.5 μ m or less.

Local

Various policies in the General Plans have been adopted for the purpose of avoiding or mitigating air quality impacts resulting from planned development within the City.

Berkeley General Plan

The General Plan outlines policies that have been adopted to address air quality concerns resulting from project development within the City. All future development allowed by the proposed land use designations would be subject to the policies listed in the General Plan. After review of the Berkeley General Plan, the following policies apply to the project:

Policy EM-1	City of Berkeley Leadership. Maintain Berkeley's position as a leader in the adoption and implementation of environmental management programs.
Policy EM-2	Sustainable Berkeley. Maintain Berkeley's position as a leader in the creation and implementation of sustainable community practices and programs.
Policy <i>EM-3</i>	Regional Coordination. Promote the City's environmental management and sustainability policies and programs and encourage other cities in the region to establish similar or better policies and programs.
Policy EM-18	Regional Air Quality Action Continue working with the Bay Area Air Quality Management District and other regional agencies to:
	1. Improve air quality through pollution prevention methods.
	2. Ensure enforcement of air emission standards.

⁷ BAAQMD, CEQA Air Quality Guidelines, LOCAL COMMUNITY RISK AND HAZARD IMPACTS – PROJECT LEVEL, https://www.baaqmd.gov/~/media/files/planning-and-research/ceqa/ceqa_guidelines_may2017-pdf.pdf#page=23.

3. Reduce local and regional traffic (the single largest source of air pollution in the city) and promote public transit.

4. Promote regional air pollution prevention plans for business and industry.

Policy EM-19 15% Emission Reduction: Global Warming Plan - Make efforts to reduce local

emissions by 15% by the year 2010.

Action EM-19A Continue to support and implement local emission reduction programs, such as

the City of Berkeley's Employee Fleet Bicycle Program, the Police Bicycle Program, and the actions recommended in the City of Berkeley Resource's

Conservation and Global Warming Abatement Plan.

Impact Discussion

Information in this section is based on the Air Quality Analysis prepared for this project by Kimley Horn in May 2022.⁸

a) Conflict with or obstruct implementation of the applicable air quality plan?

No Impact. The project is exempt from the requirement to determine conformity per 40 CFR 93.126, because it is considered a railroad/highway crossing safety improvement. The project would not conflict with or obstruct implementation of the air quality plan of the area. Therefore, no impact would occur, and no mitigation is required.

b) Result in a cumulatively considerable net increase of any criteria pollutant for which the project region is non-attainment under an applicable federal or State ambient air quality standard?

Less than Significant with Mitigation. The Bay Area is considered a nonattainment area for ground-level O_3 and $PM_{2.5}$ under both the federal Clean Air Act and the California Clean Air Act. The area is also considered non-attainment for PM_{10} under the California Clean Air Act, but not under the federal Act. The area is in attainment for both state and federal ambient air quality standards for CO. As part of an effort to attain and maintain ambient air quality standards for O_3 , PM_{10} and $PM_{2.5}$, BAAQMD has established thresholds of significance for air pollutants. These thresholds are for O_3 precursor pollutants ("ROG" and "NO_{x"}), PM_{10} and $PM_{2.5}$ and apply to both construction period and operational period impacts.

As shown in Table 4-3, construction of the project would not cause exceedances for ROG, NO_x, PM_{2.5}, PM₁₀. The calculated emission results for ROG, NO_x, PM2.5, and PM10 from CalEEMod demonstrate that the construction of this project would not exceed maximum daily thresholds created by the BAAQMD. Project emissions would not worsen ambient air quality, create additional violations of federal and state standards, or delay the Basin's goal for meeting attainment standards. Construction impacts of the project would be less than significant.

Additionally, **Mitigation Measure AQ-1**, which outlines BAAQMD's Basic Construction Mitigation Measures Recommended for All Projects, would be implemented at all crossings during construction.

⁸ Kimley Horn. 2022. Alameda County Rail Safety Enhancement Program – Air Quality Analysis Berkeley ISMND.

Mitigation Measure AQ-1: BAAQMD's Basic Construction Measures Recommended for All Projects

These conditions include the following: water exposed surfaces two times daily; cover haul trucks; clean track outs with wet powered vacuum street sweepers; limit speeds on unpaved roads to 15 miles per hour; complete paving as soon as possible after grading; limit idle times to 5 minutes; properly maintain mobile and other construction equipment; and post a publicly visible sign with contact information to register dust complaints and take corrective action within 48 hours.

With implementation of **Mitigation Measure AQ-1** at all crossings during construction, project emissions would not worsen ambient air quality, create additional violations of federal and state standards, or delay the Basin's goal for meeting attainment standards. Construction impacts would be less than significant with mitigation.

Table 4-3 Construction-Related Emissions

	Pollutant (maximum pounds per day) ¹			
Year	Reactive Organic Gases (ROG)	Nitrogen Oxide (NO _x)	Exhaust	
			Coarse Particulate Matter (PM ₁₀)	Fine Particulate Matter (PM _{2.5})
2022	1.45	12.08	12.74	0.02
2023	1.69	14.09	19.60	0.03
BAAQMD Significance Threshold	54	54	82	54
Exceed BAAQMD Threshold?	No	No	No	No

Source: Kimley-Horn, 2021

Notes: 1. Emissions were calculated using CalEEMod. Mitigated emissions include compliance with the BAAQMD's Basic Construction Mitigation Measures Recommended for All Projects. These measures include the following: water exposed surfaces two times daily; cover haul trucks; clean track outs with wet powered vacuum street sweepers; limit speeds on unpaved roads to 15 miles per hour; complete paving as soon as possible after grading; limit idle times to 5 minutes; properly maintain mobile and other construction equipment; and post a publicly visible sign with contact information to register dust complaints and take corrective action within 48 hours. Emission quantities in this table are the sum of all emissions generated by the construction of all nine project locations throughout Alameda County for each year.

Operations of the project would not lead to additional emissions during the operational phase. As the project would operate similar to existing conditions, the project would not increase of any criteria pollutants. Therefore, the project would not result in a cumulatively considerable net increase of criteria pollutants. Operational impacts would be less than significant, and no mitigation is required.

c) Expose sensitive receptors to substantial pollutant concentrations?

Less than Significant. The closest sensitive receptors to the existing crossings are residential developments that include single-family homes located east of the Cedar Street rail crossing, a multi-

family residential development adjacent to the Addison Street rail crossing, and single-family homes southwest of the Bancroft Way crossing. Construction equipment would not operate more than 12 hours daily on the weekdays and 11 hours on the weekends. This equipment would be staged within the Alameda CTC right-of-way. As discussed under threshold (b), above, construction activities would not generate PM_{2.5} exhaust that exceeds BAAQMD significance threshold.

Additionally, construction activities would be minor and temporary and limited to the existing crossing footprints. These activities would be temporary, lasting for approximately 12 months. Furthermore, project operations would not result in a net increase in pollutant emissions because no additional capacity would be added to any of the intersections.

Construction would result in the generation of DPM emissions from the use of off-road diesel equipment. The amount to which the receptors are exposed (a function of concentration and duration of exposure) is the primary factor used to determine health risk (i.e., potential exposure to TAC emission levels that exceed applicable standards). Health-related risks associated with diesel-exhaust emissions are primarily linked to long-term exposure and the associated risk of contracting cancer. The use of diesel-powered construction equipment would be temporary and episodic. The proposed project includes limited demolition, earth moving, excavation and construction using heavy-duty off-road equipment. The duration of exposure would be short and exhaust from construction equipment dissipates rapidly. Current models and methodologies for conducting health risk assessments are associated with longer-term exposure periods of 9, 30, and 70 years, which do not correlate well with the temporary and highly variable nature of construction activities. Therefore, construction activities are not anticipated to generate high sources of TACs which would result in cancer risk for nearby receivers.

California Office of Environmental Health Hazard Assessment has not identified short-term health effects from DPM. Construction is temporary and would be transient throughout the site (i.e., move from location to location) and would not generate emissions in a fixed location for extended periods of time. Construction would be subject to and would comply with California regulations limiting the idling of heavy-duty construction equipment to no more than 5 minutes to further reduce nearby sensitive receptors' exposure to temporary and variable DPM emissions. For these reasons, DPM generated by construction activities, in and of itself, would not be expected to expose sensitive receptors to substantial amounts of air toxics and the reason no Health Risk Analysis was performed. The project would have a less than significant impact on sensitive receptors. Therefore, this impact would be less than significant, and no mitigation is required.

d) Result in other emissions (such as those leading to odors) adversely affecting a substantial number of people?

Less than Significant. During construction activities, only short-term, temporary odors from vehicle exhaust and construction equipment engines would occur. While the existing crossings are located near residential neighborhoods, construction-related odors would disperse and would not cause substantial odors near the existing crossings. Sensitive receptors closest to the existing crossings are single family residences. In addition, construction-related odors would be temporary and would cease upon completion of construction.

Once operational, the project is not expected to produce any offensive odors that would result in odor complaints, based on BAAQMD's guidelines for odor-generating uses and activities. Therefore, the impact would be less than significant, and no mitigation is required.

4.4 Biological Resources

	Significant Impact	Less than Significant with Mitigation	Less-than- Significant Impact	No Impact
Would the project:				
a) Have a substantial adverse effect, either directly or through habitat modifications, on any species identified as candidate, sensitive, or special status species in local or regional plans, policies, regulations, or by the California Department of Fish and Wildlife or U.S. Fish and Wildlife Service?				
b) Have a substantial adverse effect on any riparian habitat or other sensitive natural community identified in local or regional plans, policies, regulations, or by the California Department of Fish and Wildlife or U.S. Fish and Wildlife Service?				\boxtimes
c) Have a substantial adverse effect on state or federally protected wetlands (including but not limited to: marsh, vernal pool, coastal, etc.) through direct removal, filling, hydrological interruption, or other means?				
d) Interfere substantially with the movement of any native resident or migratory fish or wildlife species or with an established resident or migratory wildlife corridors, or impede the use of native wildlife nursery sites?				\boxtimes
e) Conflict with any local policies or ordinances protecting biological resources, such as a tree preservation policy or ordinance?				
f) Conflict with the provisions of an adopted Habitat Conservation Plan, Natural Community Conservation Plan, or other approved local, regional, or State habitat conservation plan?				

Environmental Setting

The existing crossings are dispersed along the UPRR tracks in the City, approximately 0.3 mile east of the Bay. The climate in this region is generally mild and temperate and the majority of rainfall occurs during the winter months. Due to the coastal location, fog and cool temperatures are common in the summer months. The average annual high temperature is 68°F and the average annual low temperature is 48°F. Average annual precipitation is 26.7 inches.⁹

⁹ Western Regional Climate Center. 2016. Hayward Air Terminal, California (043861). Available: https://wrcc.dri.edu/cgibin/cliMAIN.pl?ca3861. Accessed: September 2021.

The existing crossings are all located on relatively flat ground with elevations ranging from approximately 12 to 21 feet above mean sea level. In general, the existing crossings are surrounded by industrial buildings, high density apartments, and commercial buildings within the larger urban context of the city. All the existing crossings are paved except for gravel ballast along the UPRR tracks. Shrubbery to the south of Cedar Street crossing is present, other ornamental landscaping is present to the north of Addison Street crossing. The Cedar Street and Addison Street crossings do not have trees present at their respective crossings. The Bancroft Way crossing has 3 mature trees adjacent to the existing crossing.

The biological study area includes the project sites at the crossings of Cedar Street, Addison Street, Bancroft Way and the Union Pacific Railroad, plus a 50-foot buffer around each crossing location. No special-status plant species have potential to occur within the biological study area. Four special-status species have some potential to occur within the study areas. The pallid bat (*Antrozous pallidus*, state species of special concern) has a low potential to occur; the merlin (*Falco columbarius*, state watchlist species) has a moderate potential to occur; the Cooper's hawk (*Accipter cooperii*, state watchlist species) has a high potential to occur; and the American peregrine falcon (*Falco peregrinus anatum*, state fully protected) is present. No federally listed species have potential to occur within the study area. For purposes of the CEQA analysis, species with low potential to occur will not be addressed further. No sensitive natural communities, essential wildlife corridors or habitat linkages exist within the study area.

No jurisdictional waters or wetlands occur within the study area. The Bay is located approximately 0.3 mile west of the Cedar Street crossing, approximately 0.5 mile west of the Addison Street crossing, and approximately 0.4 mile west of the Bancroft Way crossing. The Berkeley Aquatic Park is located approximately 0.5 mile southwest of the Cedar Street crossing, approximately 0.1 mile west of the Addison Street crossing, and approximately 0.1 mile west of the Bancroft Way crossing. Wetland habitat associated with Bay is located approximately 0.3 mile southwest of the Cedar Street crossing, approximately 0.3 mile west of the Addison Street crossing, and approximately 0.2 mile west of the Bancroft Way crossing.

Regulatory Setting

Federal

Federal Endangered Species Act

The U.S. Fish and Wildlife Service Endangered Species Act protects listed wildlife species from harm or "take" which is broadly defined as to harass, harm, pursue, hunt, shoot, wound, kill, trap, capture, collect, or attempt to engage in any such conduct. Take can also include habitat modification or degradation that directly results in death or injury to a listed wildlife species.

Federal Migratory Bird Treaty Act

The federal Migratory Bird Treaty Act ("MBTA"; 16 U.S.C., §703, Supp. I, 1989) prohibits killing, possessing, or trading of migratory birds except in accordance with regulations prescribed by the Secretary of the Interior. Migratory birds protected under this law include all native birds and certain game birds (e.g., turkeys and pheasants). The MBTA encompasses whole birds, parts of birds, and bird nests and eggs. The MBTA protects active nests from destruction and all nests of species protected by the MBTA, whether active or not, cannot be possessed. An active nest under the MBTA, as described by

the Department of the Interior in its April 15, 2003 Migratory Bird Permit Memorandum, is one having eggs or young. Nest starts, prior to egg laying, are not protected from destruction. All native bird species in the City are protected under the MBTA.

State

California Endangered Species Act and California Native Plant Protection Act

The California Endangered Species Act ("CESA") prohibits the take of any plant or animal listed or proposed for listing as rare (plants only), threatened, or endangered (California Fish and Game Code, Chapter 1.5, Sections 2050-2116). In accordance with the California Endangered Species Act, the California Department of Fish and Wildlife ("CDFW") has jurisdiction over state-listed species. The CDFW regulates activities that may result in "take" of individuals listed under the Act (i.e., "hunt, pursue, catch, capture, or kill, or attempt to hunt, pursue, catch, capture, or kill"). Habitat degradation or modification is not expressly included in the definition of "take" under the Fish and Game Code. The CDFW, however, has interpreted "take" to include the "killing of a member of a species which is the proximate result of habitat modification." The California Native Plant Protection Act preserves, protects, and enhances endangered and rare plants in California. It specifically prohibits the importation, take, possession, or sale of any native plant designated by the CDFW as rare or endangered, except under specific circumstances identified in the Act.

California Fish and Game Code

The California Fish and Game Code includes regulations governing the use of, or impacts to, many of the state's fish, wildlife, and sensitive habitats. The CDFW exerts jurisdiction over the bed and banks of rivers, lakes, and streams according to provisions of Sections 1601 - 1603 of the Fish and Game Code. The Fish and Game Code requires a Streambed Alteration Agreement for the fill or removal of material within the bed and banks of a watercourse or waterbody and for the removal of riparian vegetation. Provisions of these sections may apply to modifications of sensitive aquatic habitats and riparian habitats within the City.

Other regulations in the Fish and Game Code provide protection for native birds, including their nests and eggs (Sections 3503, 2513, and 3800). These regulations prohibit all forms of take, including disturbance that causes nest abandonment and/or loss of reproductive effort. Raptors (i.e., eagles, falcons, hawks, and owls) are specifically protected under Fish and Game Code Section 3503.5.

Local

Berkeley General Plan

The Environmental Management element of the City's General Plan establishes policies for the management and conservation of the city's natural resources and the protection of the community from hazards. After review of the Berkeley General Plan, the following actions and policies are applicable to the project:

Policy EM-1	City of Berkeley Leadership. Maintain Berkeley's position as a leader in the
	adoption and implementation of environmental management programs.

Policy EM-2 Sustainable Berkeley. Maintain Berkeley's position as a leader in the creation

and implementation of sustainable community practices and programs.

Policy EM-3	Regional Coordination. Promote the City's environmental management and sustainability policies and programs and encourage other cities in the region to establish similar or better policies and programs.
Policy EM-28	Restore and protect valuable, significant, or unique natural habitat areas.
Policy EM-29	Maintain, enhance, and preserve street and park trees to improve the environment and provide habitat.
Action EM-29C	Ensure that new development preserves existing trees, wherever feasible, and adds trees in the public right-of-way, where appropriate.
Action EM-29F	Preserve and protect heritage trees, including native oaks and other significant trees on public and private property whenever feasible.
Policy EM-30	Use native tree and plant species to enhance ecological richness.
Action EM-30A	Where appropriate, use native landscaping in new and replacement plantings, and remove non-native plants to create ecological corridors for wildlife habitation.

Berkeley Tree Ordinance

Chapter 12.44 of the Berkeley Municipal Code ("BMC") contains various codes and polices related to the planting or removal of trees and shrubs within the City. City trees are defined as any tree growing on the City-maintained portion of the public right-of-way, or on City-owned property. Additional protections are specified for coast live oak (*Quercus agrifolia*).

Impact Discussion

Information in this section is based on the Biological Resources Assessment prepared for this project by Rincon Consultants in April 2022.¹⁰

a) Have a substantial adverse effect, either directly or through habitat modifications, on any species identified as candidate, sensitive, or special status species in local or regional plans, policies, regulations, or by the California Department of Fish and Wildlife or U.S. Fish and Wildlife Service?

Less than Significant with Mitigation. A Biological Resources Assessment for the project was conducted in April 2022 to assess potential impacts to sensitive biological resources. Due to the highly developed nature of the project site and surrounding area and lack of suitable habitat for special-status species, no special-status plant species are expected to occur within any of the crossing.

No federally protected wildlife species have potential to occur in the project area. Four special-status wildlife species, including three raptor species have potential to occur within the study area. The American peregrine falcon is present but does not have any suitable nesting habitat at the existing crossings. As such, there is a low potential for the species to nest on buildings within 500 feet of the existing crossings.

Cooper's hawk is a special-status raptor species with a moderate potential to forage, fly over, or nest within the study areas. Should this species be present on-site during construction, direct effects could include injury or mortality from construction activity, or nest abandonment from construction noise,

¹⁰ Rincon Consultants, Inc. 2022. Alameda County Transportation Commission Rail Safety Enhancement Program – Berkeley Biological Resources Assessment.

dust, and other project activities. These impacts would be considered potentially significant, but mitigable. Due to the relatively small size and previously developed nature of the existing crossings, it is unlikely that project activities would result in a significant impact to foraging habitat for Cooper's hawk. **Mitigation Measure BIO-1** would be implemented at all crossing locations prior to construction to minimize risks to birds.

Nesting special-status bird species and other nesting birds protected under MBTA and the California Fish and Game Code have potential to occur at the exiting crossings during nesting season. Suitable nesting habitat could include man-made structures, ground surface, shrubs, and trees. Several sparrow nests were observed near the existing crossings. If nesting birds are present during construction, direct impacts including destruction and disturbance of nesting habitat could occur. **Mitigation Measure BIO-1** would be implemented at all crossing locations to reduce impacts on nesting birds.

Mitigation Measure BIO-1: Pre-construction Survey and Impact Avoidance for Raptors and Other Nesting Birds

Ground disturbing activities should be restricted to the non-breeding season (September 1 to January 31) when feasible. If construction activities occur during the nesting bird season (February 1 to August 31), the following mitigation measures are recommended to reduce impacts to nesting special-status avian species, and other nesting birds protected by the California Fish and Game Code and the MBTA:

- A preconstruction nesting bird survey should be conducted by a qualified biologist no more
 than 14 days prior to initiation of ground disturbance and vegetation removal. The survey
 area should include all work areas and, at a minimum, a 150-foot buffer for passerines and a
 500-foot buffer for raptors. The survey should be conducted by a biologist familiar with the
 identification of avian species known to occur in the region and should focus on trees,
 human-made structures, and vegetated areas.
- If nests are found, an appropriate avoidance buffer will be determined and demarcated by the qualified biologist with high visibility material. Avoidance buffers should be established based on the nest location in relation to project activity, the line-of-sight from the nest to the project activity and observed behavior at the nest.
- All construction personnel should be notified as to the existence of the buffer zones and to avoid entering buffer zones during the nesting season. No ground disturbing activities should occur within the buffer until the qualified biologist has confirmed that breeding/nesting is complete, and the young have fledged the nest. Encroachment into the buffer should occur only at the discretion of the qualified biologist.

With implementation of **Mitigation Measure BIO-1** at all crossing locations, raptors and nesting birds would be protected from disturbance and other direct and indirect impacts from construction. Therefore, the impact would be less than significant with mitigation.

b) Have a substantial adverse effect on any riparian habitat or other sensitive natural community identified in local or regional plans, policies, regulations, or by the California Department of Fish and Wildlife or U.S. Fish and Wildlife Service?

No Impact. There are no sensitive natural communities, riparian habitat, or federally designated critical habitats located within or around the existing crossings. Therefore, no impact would occur, and no mitigation is required.

c) Have a substantial adverse effect on state or federally protected wetlands (including but not limited to: marsh, vernal pool, coastal, etc.) through direct removal, filling, hydrological interruption, or other means?

Less than Significant with Mitigation. No jurisdictional waters or wetlands occur near the existing crossings and no direct impacts are anticipated. However, indirect impacts from project activities could occur if sediment or pollutants were allowed to enter nearby waters, including the Berkeley Aquatic Park, and San Francisco Bay, and its associated wetlands. In addition to the required Water Quality Management Plan addressing construction site runoff, Mitigation Measure BIO-2 would be implemented at all crossing locations to prevent impacts to nearby jurisdictional areas.

Mitigation Measure BIO-2: Mitigation Measures for Waters and Wetlands

At a minimum, the following Best Management Practices ("BMPs") will be implemented on-site during and following construction to prevent any indirect impacts to downstream waters and wetlands:

- Vehicles and equipment should be checked at least daily for leaks and maintained in good working order. Spill kits should be available on-site at all times and a spill response plan should be developed and implemented.
- Sediment and erosion control measures (e.g., sand or gravel bags, hay bales, check dams) should be implemented and maintained throughout the project site to prevent the entry of sediment and/or pollutants into any waterways or jurisdictional areas. No monofilament plastic (i.e., sheets of single plastic threads woven together, which can easily fray and result in microplastic pollution) will be used for erosion control.

With implementation of **Mitigation Measure BIO-2** at all crossing locations, indirect impacts from project activities would be minimized with BMPs. Therefore, this impact would be less than significant with mitigation.

d) Interfere substantially with the movement of any native resident or migratory fish or wildlife species or with an established resident or migratory wildlife corridors, or impede the use of native wildlife nursery sites?

No Impact. The existing crossings are in a developed urban area at the crossings of an active railway and paved city streets. No Essential Connectivity Areas or Natural Landscape Blocks¹¹,occur near the existing crossings. Wildlife movement within the study area and surrounding land has long been disrupted by train and vehicular traffic, and wildlife would not be prevented from moving around the area of project disturbance. Project activities are not expected to interfere substantially with the movement of any wildlife species or to impede the use of wildlife corridors or wildlife nursery sites. Therefore, there would be no impact to wildlife movement, and no mitigation is required.

e) Conflict with any local policies or ordinances protecting biological resources, such as a tree preservation policy or ordinance?

¹¹ The California Department of Transportation (Caltrans) and California Department of Fish and Game (CDFG) commissioned the California Essential Habitat Connectivity Project because a functional network of connected wildlands is essential to the continued support of California's diverse natural communities in the face of human development and climate change. The Essential Connectivity Map depicts large, relatively natural habitat blocks that support native biodiversity (Natural Landscape Blocks) and areas essential for ecological connectivity between them (Essential Connectivity Areas).

Less than Significant with Mitigation. Project activities are subject to the City's General Plan and Municipal Codes. The City's General Plan Environmental Management Element establishes policies for the management and conservation of the City's natural resources and the protection of the community from hazards, pollution, and excessive noise. Protected resources include watercourses, natural habitats, and trees.

Impacts to waterways from project activities are not anticipated, as no open or culverted creeks are in the vicinity of the existing crossings. **Mitigation Measure BIO-2** includes recommendations for reducing any potential impacts to nearby waters, including the Berkeley Aquatic Park and San Francisco Bay, which are both within a 0.5 mile distance from all crossings. Project activities would not conflict with any local policies or ordinances protecting biological resources. Therefore, with incorporation of **Mitigation Measure BIO-2** at all crossing locations, potential impacts would be less than significant.

f) Conflict with the provisions of an adopted Habitat Conservation Plan, Natural Community Conservation Plan, or other approved local, regional, or State habitat conservation plan?

No Impact. The project does not fall within the boundaries of any adopted Habitat Conservation Plan or Natural Community Conservation Plan areas. Therefore, the project would not conflict with any adopted Habitat Conservation Plan, Natural Conservation Community Plan, or other approved local, regional, or state habitat conservation plan. Therefore, no impact would occur, and no mitigation is required.

4.5 Cultural Resources

	Significant Impact	Less than Significant with Mitigation	Less-than- Significant Impact	No Impact
Would the project:				
a) Cause a substantial adverse change in the significance of a historical resource as defined in Section 15064.5?			\boxtimes	
b) Cause a substantial adverse change in the significance of an archaeological resource, pursuant to Section 15064.5?				
c) Disturb any human remains, including those interred outside of dedicated cemeteries?				

Environmental Setting

Important historical buildings and sites throughout the city have been recognized and designated as landmarks by the Landmarks Preservation Commission. Structures such as historical wharfs, landings and small house structures are present throughout the city.

According to the City's 2016 Historical Resources Map, the historic landmarks of the Southern Pacific Railroad Station, West Berkeley Shellmound Historic Site, and the Spencer's Fish Grotto, Berkeley's oldest restaurant, are located near Addison Street and Bancroft Way.¹² Two prehistoric archaeological sites are in proximity to the Addison Street crossing.

A search of the California Historical Resources Information System was requested at the Northwest Information Center ("NWIC") at Sonoma State University. The records search was intended to identify previously recorded cultural resources, as well as previously conducted cultural resource studies within the project site and a 0.25-mile radius. The records search also included a review of the National Register of Historic Places ("NRHP"), the California Register of Historical Resources ("CRHR"), the Office of Historic Preservation Historic Properties Directory, the California Built Environment Resources Directory, and the Archaeological Determinations of Eligibility list. The NWIC records search was completed in May 2021 by NWIC staff. The records search identified one cultural resource within the project site: a portion of the Southern Pacific Railroad ("SPRR").

The Area of Potential Effects for a project is defined in 36 Code of Federal Regulations 800.16(d) as the "geographic area or areas within which an undertaking may directly or indirectly cause alterations in the character or use of historic properties, if any such property exists." The Area of Potential Effects of the project is confined to the boundaries of the existing railroad intersections of the project site.

¹² City of Berkeley Planning and Development Department. 2016. City of Berkeley Historic Resources. 2016. Available: https://www.cityofberkeley.info/uploadedFiles/Planning and Development/Level 3 - LPC/COB LM update 20160927.pdf. Accessed March 2021.

Regulatory Setting

Federal

National Register of Historic Places

The NRHP has specific criteria for evaluating the eligibility of historic resources. The criteria apply to the quality of significance in American history, architecture, archaeology, engineering, and culture as present in districts, sites, buildings, structures, and objects that possess integrity of location, design, setting, materials, workmanship, feeling, and association, and that: (a) are associated with events that have made a significant contribution to the broad patterns of our history; or (b) that are associated with the lives of persons significant in our past; or (c) that embody the distinctive characteristics of a type, period, or method of construction, or that represent the work of a master, or that possess high artistic values, or that represent a significant distinguishable entity whose components may lack individual distinction; or (d) that have yielded or may be likely to yield information important in history or prehistory.

State

California Public Resources Code

Archaeological, paleontological, and historical sites are protected by a wide variety of policies and regulations under the PRC. Under the Public Resources Code, the State Historical Resources Commission is responsible for oversight of the CRHR and designation of State Historical Landmarks and Historical Points of Interest. Key provisions of the Public Resources Code that provide protection to cultural and paleontological resources are outlined below.

- PRC Sections 5097.9–5097.991 protects Native American historical and cultural resources and sacred sites and identifies the powers and duties of the Native American Heritage Commission ("NAHC"). It also requires notification of discoveries of Native American human remains and provides for treatment and disposition of human remains and associated grave goods.
- PRC Sections 5097.98 provides that in the event of discovery or recognition of any human remains in any location other than a dedicated cemetery, there shall be no further excavation until the coroner has determined that the remains are not subject to provisions of law concerning investigation of the circumstances, manner and cause of any death, and the recommendations concerning the treatment and disposition of the human remains have been made to the person responsible. The coroner shall make his or her determination within two working days from the time the person responsible for the excavation, or his or her authorized representative, notifies the coroner of the discovery or recognition of the human remains. If the coroner determines that the remains are not subject to his or her authority and has reason to believe that they are those of a Native American, he or she shall contact, by telephone within 24 hours, the NAHC.
- PRC Section 5097.5 prohibits "knowing and willful" excavation, removal, destruction, injury, and defacement of any paleontological feature on public lands (lands under state, county, city, district, or public authority jurisdiction, or the jurisdiction of a public corporation), except where the agency with jurisdiction has granted permission.

Health and Safety Code Section 7052 and 7050.5

Section 7052 of the Health and Safety Code states that the disturbance of Native American cemeteries is a felony. Section 7050.5 requires that construction or excavation be stopped in the vicinity of discovered human remains until the County coroner can determine whether the remains are those of a Native American. If determined to be Native American, the coroner must contact the NAHC

State Historic Resources Inventory

The CRHR, enacted in 1992, is an authoritative guide to be used to identify the state's historical resources. The CRHR program encourages public recognition of resources of architectural, historical, archaeological and cultural significance; identifies historical resources for state and local planning purposes; and defines threshold eligibility for state historic preservation grant funding.

13 Code of Federal Regulations, Title 36, Part 60. By law, properties may be added to the California Register of Historic Places ("CRHP") in two ways. At this time, the CRHP consists of resources that are listed automatically by status through the CRHP enabling legislation ("AB 2881"). The CRHP includes properties listed in, or formally determined eligible for, the National Register, and selected California Registered Historical Landmarks. Formal Guidelines and Procedures for the direct nomination of properties must be adopted by the State Historical Resources Commission before other resources can be added. As an informational resource, the State Historic Preservation Office ("SHPO") also maintains the Directory of Properties in the Historic Property Data File. This inventory is considered the most comprehensive list of historic properties for the State of California currently in existence.

This State survey produced a representative rather than a comprehensive inventory. The scope and reliability of the data within the listing varies depending upon the availability of information. Many properties exist which have been locally designated as City Landmarks or "Architecturally Significant" buildings that are not within the Historic Property Data File maintained by SHPO. The information contained in the SHPO directory indicates whether a property is listed in the National Register or is determined eligible for listing in the National Register or through another federal agency. In addition, the SHPO must be consulted on any federally-assisted project which involves any building 50 years of age or older.

California Environmental Quality Act

Historical Resources

The CEQA Guidelines define a significant resource as any resource listed in or determined to be eligible for listing in the CRHP [refer to Public Resources Code, Section 21084.1 and CEQA Guidelines Section 15064.5 (a) and (b)]. The CRHP includes resources listed in or formally determined eligible for listing in the NRHP, as well as some California State Landmarks and Points of Historical Interest. The criteria are nearly identical to those of the NRHP, which includes resources of local, state, and region or national levels of significance. In general, the CRHP defines historical resources as any object, building, structure, site, area, place, record, or manuscript that is historically or archaeologically significant; or is significant in the architectural, engineering, scientific, economic, agricultural educational, social, political, or cultural annals of California; and meets the criteria for listing on the CRHP including the following:

• Is associated with events that have made a significant contribution to the broad patterns of California's history and cultural heritage;

- Is associated with the lives of persons important in our past;
- Embodies the distinctive characteristics of a type, period, region, or method of construction, or represents the work of an important creative individual, or possesses high artistic values; or
- Has yielded, or may be likely to yield, information important in prehistory or history.

Archeological Resources

CEQA also requires lead agencies to consider whether projects will affect "unique archaeological resources" (Public Resources Code, Section 21083.2(g)) which are defined as an archaeological artifact, object, or site about which it can be clearly demonstrated that, without merely adding to the current body of knowledge, there is a high probability that it meets any of the following criteria:

- Contains information needed to answer important scientific research questions and that there is a demonstrable public interest in that information.
- Has a special and particular quality such as being the oldest of its type or the best available example of its type.
- Is directly associated with a scientifically recognized important prehistoric or historic event or person.

Treatment options for unique archaeological resources include preservation in place in an undisturbed state; excavation and curation or study in place without excavation and curation (if the study finds that the artifacts would not meet one or more of the criteria for defining a "unique archaeological resource").

Paleontological Resources

Treatment of paleontological resources under CEQA is generally similar to treatment of cultural resources, requiring evaluation of resources in a project's area of potential affect, assessment of potential impacts on significant or unique resources, and development of mitigation measures for potentially significant impacts, which may include monitoring combined with data recovery and/or avoidance.

Native American Burials

California law protects Native American burials, skeletal remains, and associated grave goods regardless of their antiquity and provides for the sensitive treatment and disposition of those remains (Section 7050.5(b) of the California Health and Safety Code). CEQA Guidelines section 15064.5(e) requires that excavation activities be stopped whenever human remains are uncovered, and that the county coroner or medical examiner be contacted to assess the remains. If the county coroner or medical examiner determines that the remains are those of Native Americans, the NAHC must be contacted within 24 hours. The property owner is required to consult with the appropriate Native Americans identified by the NAHC as a "most likely descendant" to develop an agreement for the treatment and disposition of the remains.

Local

Berkeley General Plan

The Berkeley General Plan outlines policies that have been adopted for preserving the City's cultural resources and for minimizing impacts that may result from development. All future development

allowed by the proposed land use designations would be subject to the policies listed in the General Plan. After review of the Berkeley General Plan, the following policies apply to the project:

Action UD-A Identify and protect historically significant structures, sites, districts, and

neighborhoods.

Policy UD-2 Regulation of Significant Properties Increase the extent of regulatory protection

that applies to structures, sites, and areas that are historically or culturally

significant.

Action UD-C For any public or private project that may adversely affect an archaeological

site, consult with the North Central Information Center of the California Historical Resources Information System, require site evaluation as may be

indicated, and attempt to prevent or mitigate any adverse impacts.

Policy S-11 Encourage and support the long-term protection of historic or architecturally

significant structures to preserve neighborhood and community character

Impact Discussion

The information in this section is based on the Cultural resources Study prepared for this project by Rincon Consultants in July 2021.¹³

a) Cause a substantial adverse change in the significance of a historical resource as defined in Section 15064.5?

Less than Significant. A pedestrian field survey was conducted for all of the railroad crossings comprising the project between June 1, 2021 and June 3, 2021. The survey consisted of inspecting areas of exposed ground for prehistoric artifacts (e.g., flaked stone tools, tool-making debris, stone milling tools, ceramics, fire-affected rock), ecofacts (marine shell and bone), soil discoloration that might indicate the presence of a cultural midden, soil depressions, and features indicative of the former presence of structures or buildings (e.g., standing exterior walls, postholes, foundations) or historic debris (e.g., metal, glass, ceramics). Historic rail lines were observed in each location.

The SPRR has not been recorded or evaluated for the CRHR, due to track materials having been upgraded and replaced with newer materials over the years. Thus, there is limited potential for the SPRR to be materially impaired regardless of its potential historical resources eligibility as defined in Section 15064.5 of the CEQA Guidelines, as the tracks no longer retain historic integrity. The alignment and tracks will not be altered by project operation and the proposed safety improvements are consistent with the existing conditions of the railway crossings. Therefore, this impact would be less than significant, and no mitigation is required.

b) Cause a substantial adverse change in the significance of an archaeological resource, pursuant to Section 15064.5?

Less than Significant with Mitigation. Site conditions and previous land uses indicate that the existing crossings have been extensively disturbed by the extant rail lines and utilities associated with the surrounding development. However, previously conducted cultural resources studies and monitoring

¹³ Rincon Consultants, Inc. 2021. Cultural Resources Study, Alameda County Transportation Commission Rail Safety Enhancement Program: Berkeley, Alameda County, California.

programs conducted within the project site indicate the area of West Berkeley has high sensitivity for the presence of historic-period and prehistoric archaeological resources.

If archeological resources are uncovered during subsurface disturbance activities, **Mitigation Measure CUL-1** would be implemented at all crossing locations.

Mitigation Measure CUL-1: Unanticipated Discovery of Archaeological Resources

In the event archaeological resources are encountered during construction, work shall be halted within 100 feet of the discovered materials and workers shall avoid altering the materials and their context until a qualified professional archaeologist has evaluated the situation and provided appropriate recommendations.

If an archaeological resource is encountered in any stage of development, a qualified archaeologist will be consulted to determine whether the resources qualify as historical resources or unique archaeological resources. In the event that the encountered resources qualify, the archaeologist will prepare a research design and archaeological data recovery plan to be implemented prior to resuming construction at the affected area. The archaeologist shall also prepare a written report of the finding, file it with the appropriate agency, and arrange for curation of recovered materials.

With implementation of **Mitigation Measure CUL-1** at all crossing locations, potential subsurface cultural resources would be properly recovered and other direct and indirect impacts from construction would be limited. Therefore, project impacts would be less than significant with mitigation.

c) Disturb any human remains, including those interred outside of dedicated cemeteries?

Less than Significant with Mitigation. In the event that human remains are discovered during construction, the project applicant would comply with the California Health and Safety Code Section 7050.5 regarding human remains, and the PRC Section 5097.98 regarding the treatment of Native American human remains. In addition, **Mitigation Measure CUL-2** would be implemented at all crossing locations.

Mitigation Measure CUL-2: Unanticipated Discovery of Human Remains

In the event that human remains are discovered during project construction, all activity within a 50-foot radius of the site shall be halted. The Alameda County Coroner would be notified and would make a determination as to whether the remains are of Native American origin or whether an investigation into the cause of death is required. If the remains are determined to be Native American, the Coroner will notify the NAHC immediately. Once NAHC identifies the most likely descendants, the descendants will make recommendations regarding proper burial, which will be implemented in accordance with Section 15064.5(e) of the CEQA Guidelines.

With implementation of **Mitigation Measure CUL-2** at all crossing locations, potential disturbance of human remains would be properly recovered and other direct and indirect impacts from construction would be limited. Therefore, project impacts would be less than significant with mitigation.

4.6 Energy

	Significant Impact	Less than Significant with Mitigation	Less-than- Significant Impact	No Impact
Would the project:				
a) Result in potentially significant environmental impact due to wasteful, inefficient, or unnecessary consumption of energy resources, during project construction or operation?			\boxtimes	
b) Conflict with or obstruct a state or local plan for renewable energy or energy efficiency?			\boxtimes	

Environmental Setting

California is one of the lowest per capita energy users in the United States, ranked 48th in the nation, due to its energy efficiency programs and mild climate. California consumed 272,576 gigawatt-hours of electricity and approximately 2,250 trillion British thermal units of natural gas in 2019¹⁴. Most of California's electricity is generated in-state with approximately 30 percent imported from the northwest and southwest in 2019. In addition, approximately 34 percent of California's electricity supply comes from renewable energy sources, such as wind, solar photovoltaic, geothermal, and biomass¹⁵.

To reduce statewide vehicle emissions, California requires that all motorists use California Reformulated Gasoline, which is sourced almost exclusively from in-state refineries. Gasoline is the most used transportation fuel in California and is used by light-duty cars, pickup trucks, and sport utility vehicles. Diesel is the second most-used fuel in California and is used primarily by heavy duty-trucks, delivery vehicles, buses, trains, ships, boats and barges, farm equipment, and heavy-duty construction and military vehicles. Both gasoline and diesel are primarily petroleum-based, and their consumption releases greenhouse gas ("GHG") emissions, including CO₂ and N₂O.

Regulatory Setting

State

The 100 Percent Clean Energy Act of 2018 (Senate Bill 100)

SB 100 sets a 2045 goal of powering all retail electricity sold in California and state agency electricity needs with renewable and zero-carbon resources — those such as solar and wind energy that do not

¹⁴ U.S. Energy Information Administration. 2022. California State Energy Profile. 2019. Available: https://www.eia.gov/state/print.php?sid=CA. Accessed April 12, 2022.

¹⁵ California Energy Commission. 2020 Total System Electric Generation. 2022. Available: <a href="https://www.energy.ca.gov/data-reports/energy-almanac/california-electricity-data/2020-total-system-electric-generation#:~:text=Total%20generation%20for%20California%20was,to%2057%20percent%20in%202019. Accessed April 12, 2022.

emit climate-altering greenhouse gases. SB 100 also requires updates the state's Renewables Portfolio Standard to ensure that by 2030 at least 60 percent of California's electricity is renewable. Additionally, SB 100 requires the Energy Commission, Public Utilities Commission and Air Resources Board to use programs under existing laws to achieve 100 percent clean electricity and issue a joint policy report on SB 100 by 2021 and every four years thereafter.

Building Energy Efficiency Standards - Title 24

The Energy Efficiency Standards for Residential and Nonresidential Buildings, as specified in Title 24, Part 6 of the California Code of Regulations ("Title 24"), was established in 1978 in response to a legislative mandate to reduce California's energy consumption. Title 24 is updated approximately every three years. Compliance with Title 24 is mandatory at the time new building permits are issued by city and county governments. ¹⁶ Executive Order B-55-18 To Achieve Carbon Neutrality

In September 2018, Governor Brown issued an executive order, EO-B-55-18 To Achieve Carbon Neutrality, setting a statewide goal "to achieve carbon neutrality as soon as possible, and no later than 2045, and achieve and maintain net negative emissions thereafter." The executive order requires CARB to "ensure future Scoping Plans identify and recommend measures to achieve the carbon neutrality goal." EO-B-55-18 supplements EO S-3-05 by requiring not only emissions reductions, but also that, by no later than 2045, the remaining emissions be offset by equivalent net removals of CO2 from the atmosphere through sequestration.

Local

Various policies in the General Plans have been adopted for the purpose of avoiding or mitigating impacts resulting from energy deficiencies.

Berkeley Climate Action Plan

The City of Berkeley's Climate Action Plan ("CAP") sets forth a vision of a more sustainable, livable, equitable, and economically vibrant community. By using energy more efficiently, harnessing renewable electricity to power our buildings, enhancing access to sustainable transportation, reducing waste, and building local food systems, we can keep dollars in our local economy, create new green jobs, and improve quality of life.¹⁷ After review of the Berkeley Climate Action Plan, the following policies apply to the project:

Policy TLU-5.1	Integrate bicycle boulevards and pedestrian networks into broader alternative transportation system and identify mobility gaps that could be addressed through additional bicycle/pedestrian infrastructure.
Policy TLU-5.4	Identify opportunities to modify City streets to better serve the safety and needs of pedestrians and cyclists
Policy TLU-5.7	Provide adequate sidewalk width, pedestrian crossing time, "count down" signals, and universal access signal features at all signalized crossings.

¹⁶ California Energy Commission. 2022. Building Energy Efficiency Standards - Title 24. Available: https://www.energy.ca.gov/programs-and-topics/programs/building-energy-efficiency-standards. Accessed February 2023.

¹⁷ City of Berkeley, 2009. *City of Berkeley. Climate Action Plan.* Available: https://berkeleyca.gov/sites/default/files/2022-01/Berkeley-Climate-Action-Plan.pdf. Accessed: November 2022.

The Berkeley General Plan

The Environmental Management element sets forth goals and policies for topics related to the City's continuing commitment to energy efficiency. After review of the Berkeley General Plan, the following policies apply to the project:

Policy EM-35 Promote high-efficiency design and technologies that provide cost-effective

methods to conserve energy and use renewable energy sources.

Action EM-36A Encourage patterns of development, building designs, and construction

methods that are energy-efficient and reduce pollution.

Action EM-36B Encourage the use of lighting that is energy-efficient and non-intrusive.

Impact Discussion

a) Result in potentially significant environmental impact due to wasteful, inefficient, or unnecessary consumption of energy resources, during project construction or operation?

Construction

Less than Significant. Project construction activities such as grading, and sidewalk replacement would require energy resources primarily in the form of fuel consumption to operate heavy equipment, lightduty vehicles, machinery, and generators. Temporary power may also be provided for construction trailers and electric construction equipment.

Electrical power would be required to construct the project and would be supplied from existing electrical infrastructure in the area. However, construction activities would not be expected to have any adverse impact on available electricity supplies or infrastructure. Therefore, energy consumption from project construction would be negligible compared to the overall consumption of electricity in Alameda County or California.

Energy use during construction would be temporary in nature, and construction equipment used would be typical of similar-sized construction projects in the region. Therefore, project construction would not result in potentially significant environmental effects due to the wasteful, inefficient, or unnecessary consumption of energy, and no mitigation is required.

Operation

Energy demand from project operation would include electricity consumed by crossing arms and lights. Electricity would be provided by Pacific Gas & Electric ("PG&E") and East Bay Community Energy. East Bay Community Energy supplies renewable energy, which would reduce the amount of nonrenewable fuels consumed to supply electricity to the crossings. The project would operate at energy levels similar to existing energy usage. Therefore, the project's impact on energy consumption would be less than significant, and no mitigation is required.

b) Conflict with or obstruct a state or local plan for renewable energy or energy efficiency?

Less than Significant. Senate Bill 100 mandates 100 percent clean electricity for California by 2045. Because the project would be powered by the existing electricity grid, the project would eventually be powered by renewable energy and would not conflict with this statewide plan. Furthermore, the project would comply with all applicable Title 24 requirements pertaining to energy efficiency and renewable energy. Therefore, the Project would be consistent with renewable energy plans.

The City's General Plan and CAP include several goals and policies related to renewable energy and energy efficiency. The project is consistent with these goals and policies. The project would be consistent with energy efficiency plans because the Project would require minimal energy us for operation in general, and would include features such as energy efficient bulbs in new lighting. As mentioned above, the Project would be consistent with renewable energy plans because the Project is powered by the existing electricity grid, which is increasingly powered by renewable energy. This impact would be less than significant, and no mitigation is required.

4.7 Geology and Soils

	Significant Impact	Less than Significant with Mitigation	Less-than- Significant Impact	No Impact
Would the project:				
a) Directly or indirectly cause potential substantial adverse effects, including the risk of loss, injury or death involving:				
i) Rupture of a known earthquake fault, as delineated on the most recent Alquist-Priolo Earthquake Fault Zoning Map issued by the State Geologist for the area or based on other substantial evidence of a known fault? Refer to Division of Mines and Geology Special Publication 42.				\boxtimes
ii) Strong seismic ground shaking?				
iii) Seismic-related ground failure, including liquefaction?				
iv) Landslides?				
b) Result in substantial soil erosion or the loss of topsoil?				
c) Be located on a geologic unit or soil that is unstable, or that would become unstable as a result of the project, and potentially result in on- or offsite landslide, lateral spreading, subsidence, liquefaction or collapse?				
d) Be located on expansive soil, as defined in table 18-1b of the Uniform Building Code (1994), creating substantial risks to life or property?				\boxtimes
e) Have soils incapable of adequately supporting the use of septic tanks or alternative wastewater disposal systems where sewers are not available for the disposal of wastewater?				\boxtimes
f) Directly or indirectly destroy a unique paleontological resource or site or unique geologic feature?		\boxtimes		

Environmental Setting

The existing crossings have a flat topography, and no known active or potentially active faults cross any of the existing crossings. The existing crossings are not within an Earthquake Fault Zone as delineated by the Alquist-Priolo Earthquake Fault Zoning Act. The closest earthquake fault is the Hayward Fault located

along the eastern region of the City. ¹⁸ Other regional faults near the City include: the San Andreas Fault, located approximately 15 miles west of the City; the Calaveras Fault, located approximately 18 miles to the southeast, and the Rogers Creek Fault, located approximately 20 miles northwest. The existing crossings are located within the Liquefaction Seismic Hazard Zone. While the project is not within an Earthquake Fault Zone, the Bay Area region has several known seismically active faults, making the area subject to strong ground shaking in the event of an earthquake.

Regulatory Setting

State

Alquist-Priolo Earthquake Zoning Act

The Alquist-Priolo Earthquake Zoning Act (1972) and the Seismic Mapping Act (1990) direct the State Geologist to delineate regulatory zones to prevent the construction of buildings used for human occupancy on the surface trace of active faults. The project site is not located within the Alquist-Priolo Earthquake Zone, and no active faults have been mapped on the project site. However, the project does not propose the construction of a structure for human inhabitance. Therefore, the Project would not trigger the Alquist Priolo Act.

As described in the Alquist-Priolo Hazard Zone Act of 1972, a State Geologist is required to delineate wide special study zones in order to encompass all active and potentially active traces of the San Andreas, Calaveras, Hayward, San Jacinto, and other such faults or fault segments as necessary. The established hazard zones are to be a minimum of one-quarter wide.

Local

Berkeley General Plan

Various policies in the General Plan have been adopted for the purpose of avoiding or mitigating geological impacts resulting from planned development within the City. All future development allowed by the proposed land use designations would be subject to the policies listed in the General Plan. After review of the Berkeley General Plan, the following policies apply to the project:

Policy S-13	Hazards Identification Identify, avoid and minimize natural and human-caused hazards in the development of property and the regulation of land use.
Policy S-14	Land Use Regulation Require appropriate mitigation in new development, in redevelopment/reuse, or in other applications.
Actions S-14A	When appropriate utilize the environmental review process to ensure avoidance of hazards and/or adequate mitigation of hazard-induced risk.
Actions S-14B	Require soil investigation and/or geotechnical reports in conjunction with development/redevelopment on sites within designated hazard zones such as areas with high potential for soil erosion, landslide, fault rupture, liquefaction and other soil-related constraints.

¹⁸ City of Berkeley Planning and Development Department. 2021. California Geological Hazard Study Zones by Berkeley Parcel Excluding Right-of-Way.no date. Available: https://www.cityofberkeley.info/uploadedFiles/IT/Level_3_-_General/cgsjuly.pdf. Accessed March 2021.

Actions S-14C

Place structural design conditions on new development to ensure that recommendations of the geotechnical/soils investigations are implemented.

Impact Discussion

- a) Directly or indirectly cause potential substantial adverse effects, including the risk of loss, injury or death involving:
 - i. Rupture of a known earthquake fault, as delineated on the most recent Alquist-Priolo Earthquake Fault Zoning Map issued by the State Geologist for the area or based on other substantial evidence of a known fault? Refer to Division of Mines and Geology Special Publication 42.

No Impact. The closest faults to the existing crossings are the Hayward Fault, San Andreas Fault, Calavera Fault, and Rogers Creek Fault. The project site is not within a currently established State of California Earthquake Fault Zone for surface fault rupture hazards. No active or potentially active faults are known to pass directly beneath the existing crossings. Therefore, the potential for surface rupture due to faulting occurring beneath the site during the design life of project is low. Due to the distances of faults from the project site, and the absence of known faults within or near the project, implementation of the project would not expose people or buildings to known risks of fault rupture. Given this, there would be no impact, and no mitigation is required.

ii. Strong seismic ground shaking?

Less than Significant. Earthquakes along several nearby active faults in the region could cause moderate to strong ground shaking at the project site. The intensity of the earthquake ground motions and the damage done by shaking would depend on the characteristics of the generating fault, distance to the fault and rupture zone, earthquake magnitude, earthquake duration, and site-specific geologic conditions. Given that the entire Bay Area region is subject to strong seismic ground shaking during a large earthquake event, the project would not expose people or structures to any greater risks involving seismic ground shaking than similar transportation features in the surrounding area. Because the project does not involve habitable structures and is limited to safety improvements at the three existing crossings, no additional risk due to ground shaking would occur. Therefore, impacts related to seismic ground shaking would be less than significant, and no mitigation is required.

iii. Seismic-related ground failure, including liquefaction?

Less than Significant. Soil liquefaction is a condition where saturated granular soils near the ground surface undergo a significant loss of strength during seismic events. Loose, water-saturated soils are transformed from a solid to a liquid state during ground shaking. Liquefaction can result in significant deformations and ground rupture. Soils most susceptible to liquefaction are loose, uniformly graded, saturated, fine-grained sands that lie close to the ground surface.

The project site is located within a state-designated Liquefaction Hazard Zone. The likely consequence of potential liquefaction at the site would be settlement. However, the limited scope of the improvements at the existing crossings would not change any risk from liquefaction or settlement. No structures are proposed. Therefore, impacts related to liquefaction would be less than significant, and no mitigation is required.

iv. Landslides?

No Impact. The project site and surrounding area is relatively flat and there are no adjacent steep slopes or hillsides that would be susceptible to landslides. Improvements proposed as part of the project do not include substantial mounding of earth or other substantive changes to grade that would create slope instability hazards. The project would not, therefore, be exposed to landslide-related hazards. No impact would occur, and no mitigation is required.

b) Result in substantial soil erosion or the loss of topsoil?

Less than Significant. Project construction would involve ground disturbing activities that would temporarily expose soils and increase the potential for soil erosion from wind or stormwater runoff. The project would be subject to the requirements of Alameda County Stormwater Quality BMPs and would be required to comply with the City's BMPs for erosion and sedimentation control during the construction period. As a result, impacts related to erosion and loss of topsoil would be less than significant, and no mitigation is required.

c) Be located on a geologic unit or soil that is unstable, or that would become unstable as a result of the project, and potentially result in on- or off-site landslide, lateral spreading, subsidence, liquefaction or collapse?

Less than Significant. As discussed in **Section 4.7, Geology and Soils**, **a.ii** and **a.iii**, liquefaction and landslide risk at the project sites are very low. Lateral spreading is a type of ground failure related to liquefaction. It consists of the horizontal displacement of flat-lying alluvial material toward an open face, such as the steep bank of a stream channel. Berkeley Aquatic Park, which includes three lagoons, is located west of the project site. However, it is not steep and is lined with retaining walls. ¹⁹ Large scale lateral spreading is considered unlikely because the project site is relatively flat and the probability for liquefaction at the site is considered low, as discussed above.

Subsidence is the settlement of organic soils and/or saturated mineral soils of low density following drainage. Soils susceptible to lateral spreading, sloughing, or caving pose a risk to human health and structures when located near a steep or vertical slope (e.g., basement foundation). Settlement is a common concern for new buildings because the weight of newly constructed buildings can cause significant compaction of the underlying soils. As the project site is relatively flat and no buildings or subsurface structures are included as part of the project, impacts related to subsidence would be less than significant.

As described above, the project site is not at risk of landslides, lateral spreading, subsidence or significant liquefaction. Therefore, impacts related to soil stability would be less than significant, and no mitigation is required.

d) Be located expansive soil, as defined in table 18-1b of the Uniform Building Code (1994), creating substantial risks to life or property?

No Impact. Moderate to highly expansive soils may be present at the existing crossings. Expansive soils can undergo significant volume changes when moisture content in the soil fluctuates. However, due to

¹⁹ City of Berkeley. 2012. Berkeley Aquatic Park Improvement Program Draft EIR. November 2012. Available: https://www.cityofberkeley.info/uploadedFiles/Parks_Rec_Waterfront/Level_3_-General/3_ProjectDescription.pdf. Accessed: June 23, 2021.

the limited nature of the improvements at the crossings and that no structures are proposed, there would be no risks related to expansive soils. No impact would occur, and no mitigation is required.

e) Have soils incapable of adequately supporting the use of septic tanks or alternative wastewater disposal systems where sewers are not available for the disposal of wastewater?

No Impact. No septic tanks or alternative wastewater disposal systems are proposed, and no wastewater would be generated by the project. Therefore, no impact would occur, and no mitigation is required.

f) Directly or indirectly destroy a unique paleontological resource or site or unique paleontological feature?

Less than Significant with Mitigation. The project site is currently developed with existing at-grade rail crossings. Ground disturbance from project construction activities would be primarily limited to previously disturbed areas. In addition, grading depths to install the improvements are not typically deep enough to encounter paleontological resources. As such, it is not anticipated that project construction would encounter paleontological resources. However, in the event that paleontological resources are encountered during construction, they may be inadvertently damaged or destroyed. This is a potentially significant impact. Mitigation Measure GEO-1 would require the implementation of procedures should paleontological resources be encountered during construction. Implementation of Mitigation Measure GEO-1 at all crossing locations would reduce potential impacts to paleontological resources.

Mitigation Measure GEO-1: Discovery of Paleontological Resources

Discovery of a paleontological specimen during any phase of the project shall result in a work stoppage in the vicinity of the find until it can be evaluated by a professional paleontologist. Should loss or damage be detected, additional protective measures or further action (e.g., resource removal), as determined by a professional paleontologist, shall be implemented to mitigate the impact.

With implementation of **Mitigation Measure GEO-1**, potential impacts to paleontological resources would be reduced to be less than significant at all crossing locations.

4.8 Greenhouse Gas Emissions

	Significant Impact	Less than Significant with Mitigation	Less-than- Significant Impact	No Impact
Would the project:				
a) Generate greenhouse gas emissions, either directly or indirectly, that may have a significant impact on the environment?			\boxtimes	
b) Conflict with an applicable plan, policy or regulation adopted for the purpose of reducing the emissions of greenhouse gases?			\boxtimes	

Environmental Setting

Unlike emissions of criteria and toxic air pollutants, which have local or regional impacts, GHG emissions have a broader, global impact. Global warming associated with the "greenhouse effect" is a process whereby GHGs accumulating in the atmosphere contribute to an increase in the temperature of the earth's atmosphere. The most common GHGs contributing to global warming and associated climate change are carbon dioxide (" CO_2 ") perfluorocarbons, and sulfur hexafluoride, methane (" CH_4 "), nitrous oxide (" N_2O "), and hydrofluorocarbons ("HFCs"). Emissions of GHGs contributing to global climate change are attributable to a variety of natural processes and human activities. Emissions of GHGs by human activities are associated with the transportation, industrial and manufacturing, utility, residential, commercial, and agricultural sectors. The operation of the existing crossings generates GHGs; however, to provide a conservative estimation of GHG emissions for the project, this analysis assumed that the project site currently produces the same quantity of GHG emissions.

Regulatory Setting

State

Assembly Bill 32 and CEQA

The Global Warming Solutions Act (also known as "AB 32") codified the state's GHG emissions target by directing CARB to reduce the state's global warming emissions to 1990 levels by 2020. AB 32 was signed and passed into law by Governor Schwarzenegger on September 27, 2006. Since that time, the CARB, California Energy Commission ("CEC"), California Public Utilities Commission ("CPUC"), and Building Standards Commission have all been developing regulations that will help meet the goals of AB 32 and Executive Order S-3-05.

A Scoping Plan for AB 32 was adopted by CARB in December 2008. It contains the state's main strategies to reduce GHGs from business-as-usual emissions projected in 2020 back down to 1990 levels. Business-as-usual is the projected emissions in 2020, including increases in emissions caused by growth, without any GHG reduction measures. The Scoping Plan has a range of GHG reduction actions, including direct regulations, alternative compliance mechanisms, monetary and non-monetary incentives, voluntary

actions, and market-based mechanisms such as a cap-and-trade system. Per AB 32, the Scoping Plan must be updated every five years to evaluate the mix of AB 32 policies to ensure that California is on track to achieve the 2020 GHG reduction goal. The first update to the Scoping Plan was approved by CARB in May 2014. Additional state law and regulations related to the reduction of GHG emissions includes SB 375, the Sustainable Communities and Climate Protection Act, the State's Renewables Portfolio Standard for Energy Standard ("SB 2X") and fleet-wide passenger car standards (Pavley Regulations).

The California Natural Resources Agency, as required under state law (Public Resources Code Section 21083.05) has amended the state guidelines to address the analysis and mitigation of GHG emissions. In these changes to the guidelines, Lead Agencies, such as the City, retain discretion to determine the significance of impacts from GHG emissions based upon individual circumstances. Neither CEQA nor the Guidelines provide a specific methodology for analysis of GHGs and under the amendments to the Guidelines, a Lead Agency may describe, calculate, or estimate GHG emissions resulting from a project and use a model and/or qualitative analysis or performance-based standards to assess impacts.

Executive Order B-30-15 and Senate Bill 350

In April 2015, the Governor issued Executive Order B-30-15, which established a GHG reduction target of 40 percent below 1990 levels by 2030. Senate Bill 350 ("SB 350") advanced these goals through two measures. First, the law increases the renewable power goal from 33 percent renewables by 2020 to 50 percent by 2030. Second, the law requires the CEC to establish annual targets to double energy efficiency in buildings by 2030. In October 2017, the CEC issued their final report on a strategy to double energy efficiency by 2030. The report sets targets for utility providers and "nonutility" program savings. Nonutility program savings focus on energy efficiency savings from programs such as Building Efficiency Standards and Appliance Efficiency regulation. SB 350 requires large publicly owned utilities and all load-serving entities under the jurisdiction of the California Public Utilities Commission ("CPUC") to file integrated resource plans with the CEC and CPUC, respectively. Integrated resource plans must detail how each utility will meet their customers resource needs, reduce greenhouse gas emissions, and ramp up the deployment of clean energy resources in order to meet the 2030 target, pursuant to SB 350. The law also requires the CPUC to direct electric utilities to establish annual efficiency targets and implement demand-reduction measures to achieve this goal.

Senate Bill 100

Adopted on September 10, 2018, Senate Bill 100 supports the reduction of GHG emissions from the electricity sector by accelerating the state's Renewables Portfolio Standard Program, which was last updated by SB 350 in 2015. SB 100 requires electricity providers to increase procurement from eligible renewable energy resources to 33 percent of total retail sales by 2020, 60 percent by 2030, and 100 percent by 2045.

Senate Bill 32

In September 2016, the Governor signed Senate Bill 32 ("SB 32") into legislation, which builds on AB 32 and requires the state to cut GHG emissions to 40 percent below 1990 levels by 2030. With SB 32, the Legislature also passed Assembly Bill 197, which provides additional direction for updating the Scoping Plan to meet the 2030 GHG reduction target codified in SB 32. CARB published California's 2017 Climate

Change Scoping Plan Update in November 2017 ("2017 Scoping Plan"). The 2017 Scoping Plan establishes a strategy that will reduce GHG emissions in California to meet the 2030 target. Key features of this plan are:

- Cap and Trade program places a firm limit on 80 percent of the State's emissions;
- Achieving a 50-percent Renewable Portfolio Standard by 2030;
- Increase energy efficiency in existing buildings;
- Develop fuels with an 18-percent reduction in carbon intensity;
- Develop more high-density, transit-oriented housing;
- Develop walkable and bikeable communities;
- Greatly increase the number of electric vehicles on the road and reduce oil demand in half;
- Increase zero-emissions transit so that 100 percent of new buses are zero emissions;
- Reduce freight-related emissions by transitioning to zero emissions where feasible and nearzero emissions with renewable fuels everywhere else; and
- Reduce "super pollutants" by reducing methane and hydrofluorocarbons by 40 percent.

As presented in the 2017 Scoping Plan, various changes and measures are needed to achieve the 2030 target. The Scoping Plan has established a proposed reduction scenario that requires specific reductions through programs and changes to fossil fuel consumption. Based on the Scoping Plan scenario, a significant portion of GHG emission reductions will result from statewide programs and existing and proposed policies, including Cap and Trade, a doubling of energy efficiency as required by SB 350, Renewable Portfolio Standard requirements, and Low Carbon Fuel standards. Other significant reductions will be achieved through an increase in zero-emission vehicles, trucks and buses.

Assembly Bill 1279

Assembly Bill 1279 requires the state to achieve net zero GHG emissions as soon as possible, but no later than 2045, and achieve and maintain net negative greenhouse gas emissions thereafter. The bill also requires California to reduce statewide GHG emissions by 85 percent compared to 1990 levels and directs the California Air Resources Board to work with relevant state agencies to achieve these goals.

Senate Bill 1020

Senate Bill 1020 adds interim targets to the policy framework originally established in Senate Bill 100, requires state agencies to rely on 100% renewable energy and zero-carbon resources to serve their own facilities by 2030, and establishes a Climate and Equity Trust fund to address rising electricity rates that threaten the affordability of basic service and undermine the economics of beneficial building and transportation electrification

BAAQMD CEQA Guidelines and 2010 Bay Area Clean Air Plan

BAAQMD identifies thresholds of significance for operational GHG emissions from land-use development projects in its guidelines. These guidelines include recommended significance thresholds, assessment methodologies, and mitigation strategies for GHG emissions. Under the Guidelines, if a project would result in operational-related GHG emissions of 1,100 metric tons (also called the "bright line" threshold), or 4.6 metric tons per service population of CO₂e per year or more, it would make a cumulatively considerable contribution to GHG emissions and result in a cumulatively significant impact to global climate change. In jurisdictions where a qualified Greenhouse Gas Reduction Strategy has been

reviewed under CEQA and adopted by decision-makers, compliance with the Greenhouse Gas Reduction Strategy would reduce a project's contribution to cumulative GHG emission impacts to a less-thansignificant level. The Guidelines also outline a methodology for estimating GHGs.

The Clean Air Plan is a multi-pollutant plan that addresses GHG emissions along with other air emissions in the Bay Area Air Basin. One of the key objectives in the Clean Air Plan is climate protection. The Clean Air Plan includes emission control measures in five categories: Stationary Source Measures, Mobile Source Measures, Transportation Control Measures, Land Use and Local Impact Measures, and Energy and Climate Measures. Consistency of a project with current control measures is one measure of its consistency with the Clean Air Plan. The current Clean Air Plan also includes performance objectives, consistent with the state's climate protection goals under AB 32 and SB 375, designed to reduce emissions of GHGs to 1990 levels by 2020 and 40 percent below 1990 levels by 2035.

Local

Various policies in the General Plans have been adopted for the purpose of avoiding or mitigating impacts associated with GHG emission resulting from planned development within the project area.

Berkeley Climate Action Plan

The Berkeley CAP sets the target for the City to reduce the City's GHG emissions by 80% by the year 2050. After review of the Berkeley Climate Action Plan, the following policies apply to the project:

Goal 5	Accelerate Implementation of the City's Bicycle & Pedestrian F	Dlanc
G001 5	Accelerate implementation of the city's bicycle & Pedestrian r	rialis

Policy Continue to expand and improve the City's bicycle and pedestrian infrastructure

Implementing Actions

Identify opportunities to modify City streets to better serve the safety and needs of pedestrians and cyclists. Street modifications that serve to slow or reduce automobile traffic and make walking and cycling more safe and viable include traffic circles and allocating additional roadway space to cyclists. The City should develop and adopt "Complete Streets" design standards, and routinely accommodate bicycle and pedestrian improvements in all streets and sidewalks projects;

Provide adequate sidewalk width, pedestrian crossing time, "count down" signals, and universal access signal features at all signalized crosswalks;

Regularly update the Bicycle and Pedestrian Plans, including updating indicators

of pedestrian and cyclist safety.

Goal 6 Make public transit more frequent, reliable, integrated and accessible

Policy Encourage additional passenger rail service and ridership in Berkeley

Implementing Actions Improve bicycle and pedestrian access to passenger rail line, including installing

additional signage.

Goal 3 Increase recycling of construction and demolition debris.

Implementing Actions Pending site design and feasibility analysis, create capacity to process C&D

> materials at new Berkeley Transfer Station. Until the new Transfer Station is built, the City is sending mixed C&D materials to an outside facility for recycling

Impact Discussion

a) Generate greenhouse gas emissions, either directly or indirectly, that may have a significant impact on the environment?

Construction

Less than Significant. BAAQMD has not established a threshold for construction-period GHG emissions. Project-related construction emissions are confined to a short period in relation to the overall life of the project. Based on BAAQMD's guidelines and the short nature of construction, GHG emissions during construction would be minor and temporary. Thus, GHG emissions from project construction are considered less than significant, and no mitigation is required.

Operation

Less than Significant. Operation of the project would result in emissions similar to existing conditions. Operation of the project would not change the frequency or speed of existing trains or effect the volume of vehicles using the crossings. As such, GHG emissions from operation of the project would be less than significant, and no mitigation is required.

b) Conflict with an applicable plan, policy or regulation adopted for the purpose of reducing the emissions of greenhouse gases?

Less than Significant. The project would not conflict with an applicable local plan, policy or regulation adopted for the purpose of reducing the emission of GHGs. Key planning and policy documents in the City include the General Plan, Clean Air Plan, and CAP. Relevant policies and goals are listed above. The project is consistent with the goals and policies of the General Plan, Clean Air Plan, and CAP because project-related construction would be minimal, short, and temporary in nature. Additionally, energy use during operation (and GHG emissions associated with such energy use) would be roughly equivalent to existing conditions. Therefore, the impact would be less than significant, and no mitigation is required.

4.9 Hazards and Hazardous Materials

	Significant Impact	Less than Significant with Mitigation	Less-than- Significant Impact	No Impact
Would the project:				
a) Create a significant hazard to the public or the environment through the routine transport, use, or disposal of hazardous materials?			\boxtimes	
b) Create a significant hazard to the public or the environment through reasonably foreseeable upset and accident conditions involving the release of hazardous materials into the environment?				
c) Emit hazardous emissions or handle hazardous or acutely hazardous materials, substances, or waste within one-quarter mile of an existing or proposed school?				
d) Be located on a site which is included on a list of hazardous materials sites complied pursuant to Government Code Section 65962.5 and as a result, would it create a significant hazard to the public or the environment?				
e) For a project located within an airport land use plan or, where such a plan has not been adopted, within two miles of a public airport or public use airport, would the project result in a safety hazard or excessive noise for people residing or working in the project area?				
f) Impair implementation of or physically interfere with an adopted emergency response plan or emergency evacuation plan?				\boxtimes
g) Expose people or structures, either directly or indirectly, to a significant risk of loss, injury or death involving wildland fires?				\boxtimes

Environmental Setting

The following discussion qualitatively analyzes potential impacts on the potential hazardous materials adjacent to the existing crossings.

Hazardous Materials Use and Storage Regulation

Within the City, a number of local, state, and federal regulations govern the use, transport, and storage of hazardous materials. A Hazardous Materials Business Plan is generally required of any facility which generates any quantity of hazardous waste, or which handles hazardous materials in amounts greater than 55 gallons for liquids, 500 pounds for solids, and 200 cubic feet for compressed gases. The implementation and enforcement of these local, and state and federal regulations regarding the use, storage and transport of hazardous materials (including setbacks for flammable storage from property lines) reduce the potential for impacts to off-site land uses, in the event of an accidental release.

Potential Sources of Contamination

The existing crossings are located in industrial and commercial areas. Surrounding land uses consist of commercial and industrial operations, and a high-density apartment complex. Based on a desktop search of the California Department of Toxic Substances Control ("DTSC"), Envirostor database, the crossings would be constructed in areas where potential contamination sources could occur.

Within a 1,000-foot radius of the Cedar Street crossing, three sites contain hazardous waste: Dupont Chemical, Mussen Property, and Inter Mountain Trading Corporation site. The Inter Mountain Trading Corporation site closed in 1994.

Both the Addison Street and Bancroft Way crossings are within 1,000 feet of three voluntary cleanup sites. These sites include the Aquatic Park Science Center, Triangle Coatings, and Peerless Electric. The Aquatic Park Science Center is split into four areas and was leased to various tenants including paint, forensic product testing and biotechnology companies. Area 3 of the Aquatic Park Science Center houses the Triangle Coatings site, which has a separate EnviroStor entry. The Triangle Coatings site had TPH contamination associated with the former underground storage tanks that were removed from this area in 1999 under the City's oversight. Both sites have had a Preliminary Endangerment Assessment Report completed in 2008. The Peerless Electric site previously housed several pesticide companies. A soil investigation conducted in 1983 identified aldrin, heptachlor, and chlordane at hazardous levels and the underlying groundwater detected chlordane and heptachlor. As of 2019, the San Francisco Bay Regional Water Quality Control Board ("RWQCB")sent a letter to the property owner requesting a low-threat closure evaluation.

The Bancroft Way crossing is within 1,000 feet of six additional sites: Peerless Electric Company, Engineering Science Incorporated, Veriflo, Imo Delaval Berkeley Machine Shop, Berkeley Properties and Berkeley Pump. Peerless Electric Company, Engineering Science Incorporated, Veriflo, and Imo Delaval Berkeley Machine Shop sites were closed in 1995 and 2000, respectively. The former Berkeley Pump site included a former coal storage area, 2 pump test pits, a former chemical manufacturing area, a machine shop, an abandoned building formerly used as a macaroni factory and a former greenhouse area. The case was completed in 2005, after confirmation that no petroleum hydrocarbons or volatile organic compounds were present. The Berkeley Properties site is a voluntary cleanup site led by the DTSC.

Regulatory Setting

State

In California, the U.S. EPA has granted most enforcement authority over federal hazardous materials regulations to the California Environmental Protection Agency. In turn, local agencies including the Berkeley Fire Department and the City of Berkeley Toxics Management Division have been granted responsibility for implementation and enforcement of many hazardous materials regulations under the Certified Unified Program Agency program.

<u>Department of Toxic Substances Control and Regional Water Quality Control Board</u>

The DTSC regulates hazardous waste and remediation of existing contamination and evaluates procedures to reduce the hazardous waste produced in California. DTSC regulates hazardous waste in California primarily under the authority of the federal Resource Conservation and Recovery Act and the California Health and Safety Code. The Bay Regional Water Quality Control Board ("RWQCB") also provides regulatory oversight for sites with contaminated groundwater or soils.

Government Code §65962.5 (Cortese List)

Section 65962.5 of the Government Code requires the California Environmental Protection Agency to develop and annually update a list of hazardous waste and substances sites, known as the Cortese List. The Cortese List is used by state and local agencies and developers to comply with CEQA requirements. The Cortese List includes hazardous substance release sites identified by DTSC and the State Water Resource Control Board ("SWRCB").

Local

Berkeley General Plan

The Environmental Management element of the City's General Plan establishes policies for the management and conservation of the City's natural resources and the protection of the community from hazards. After review of the Berkeley General Plan, the following policies apply to the project:

Action S-12	Enforce applicable provisions of the Zoning and Building Ordinances.
Policy S-13	Identify, avoid and minimize natural and human-caused hazards in the development of property and the regulation of land use.
Policy S-14	Require appropriate mitigation in new development, in redevelopment/reuse, or in other applications.
Action S-14A	When appropriate utilize the environmental review process to ensure avoidance of hazards and/or adequate mitigation of hazard-induced risk.
Policy S-15	Construction Standards. Ensure proper design and construction of hazard-resistant structures through careful plan review/approval and thorough and consistent construction inspection.

Berkeley Municipal Code

After a review of the Berkeley Municipal Code, it was determined that the following policies are applicable to the project:

Section 14.48.040	Construction materials and barricades. This ordinance requires that materials used in the construction or repair of any building or structure, together with the necessary pedestrian walkways, barricades and warning signs, when required permits have been obtained from the City. (Ord. 7632-NS § 1 (part), 2018: Ord. 3262-NS § 12.1-b, 1952).
Section 16.04.060	Construction materials and standards—Specifications generally. This ordinance requires that no sidewalks, parking step, driveway approach, curb, or curb and gutter shall be constructed of other material or in other manner than that

prescribed by standard plans and specifications, current series, of the Public Works Department, and subject to the conditions set forth in Sections 16.04.070

and 16.04.080. (Ord. 4109-NS § 3 (part), 1965).

Hazardous Materials Use and Storage Regulation

Within the City, a number of local, state, and federal regulations govern the use, transport, and storage of hazardous materials. A Hazardous Materials Business Plan is generally required of any facility which generates any quantity of hazardous waste, or which handles hazardous materials in amounts greater than 55 gallons for liquids, 500 pounds for solids, and 200 cubic feet for compressed gases. The

implementation and enforcement of these local, and state and federal regulations regarding the use, storage and transport of hazardous materials (including setbacks for flammable storage from property lines) reduce the potential for impacts to off-site land uses, in the event of an accidental release.

Impact Discussion

The information in this section is based on the Hazardous Materials Technical Memo prepared for this project by Kimley Horn on July 7, 2021.²⁰

a) Create a significant hazard to the public or the environment through the routine transport, use, or disposal of hazardous materials?

Less than Significant. Construction of the project would involve the use of materials that are regarded as hazardous, such as gasoline, hydraulic fluids, paint, and other similar materials. Operation of the project would not require the use or storage on-site of cleaning supplies in small quantities. No hazardous materials would be used or stored on-site.

In accordance with federal and state law, the project would be required to disclose hazardous materials handled at reportable amounts. The small quantities of hazardous materials would not pose a risk to site users or adjacent land uses. Additionally, the project applicant would be required to prepare an emergency response and evacuation plan, conduct hazardous materials training (including remediation of accidental releases), and notify employees who work in the vicinity of hazardous materials, in accordance with the Federal Occupational Health and Safety Administration and California Division of Occupational Safety and Health requirements. Therefore, impacts related to the routine transport, use, or disposal of hazardous materials during construction and operation would be less than significant, and no mitigation is required.

b) Create a significant hazard to the public or the environment through reasonably foreseeable upset and accident conditions involving the release of hazardous materials into the environment?

Less than Significant. Construction of the project would include ground clearing, grading, sidewalk removal and replacement, and other construction activities, which may require the limited use of hazardous materials such as fuels, oils, solvents, glues, paint and building material finishing products. Such materials would be used temporarily and typically do not generate hazardous air pollutant emissions or pose a long-term threat to human health or the environment. The use of such products would not reasonably result in an accidental release of hazardous materials into the environment. Conditions at the crossings during operation of the project would be similar to the existing conditions of the crossings and would not handle or emit hazardous materials, substances, or waste. Thus, this impact would be less than significant, and no mitigation is required.

c) Emit hazardous emissions or handle hazardous or acutely hazardous materials, substances, or waste within one-quarter mile of an existing or proposed school?

Less than Significant. The Addison Street crossing is located within 0.25 miles of Via Center School. Hazardous materials such as paints, oils, and absorbents would be used in relatively small quantities during construction of the project. However, due to the nature of the project, the use of the hazardous materials and quantities would be temporary and limited. Currently, all existing crossings operate within the 0.25 mile radius of the respective schools, and do not handle or emit hazardous materials, substances, or waste. Conditions at the crossings during operation of the project would be similar to the

²⁰ Kimley Horn. 2021. Alameda County Rail Safety Enhancement Program – Hazardous Materials Technical Memo: Berkeley IS/MND.

existing conditions and would not handle or emit hazardous materials, substances, or waste. Therefore, this impact would be less than significant, and no mitigation is required.

d) Be located on a site which is included on a list of hazardous materials sites complied pursuant to Government Code Section 65962.5 and as a result, would it create a significant hazard to the public or the environment?

Less than Significant with Mitigation. A search of the DTSC EnviroStor database along with a search of the RWQCB GeoTracker database shows there are no known hazardous materials or spills on the project site. However, there are sites currently open within 1,000 feet of the project site which could expose workers to hazardous materials. This is a potentially significant impact. **Mitigation Measure HAZ-1** would require construction of all crossing locations (at Bancroft Way, Addison Street, and Cedar Street) to prepare a Health and Safety Plan ("HASP") for construction activities.

Mitigation Measure HAZ-1: Prepare a Site-specific HASP for Construction Activities

The construction contract specifications shall provide that a licensed hazardous materials professional shall prepare a site-specific HASP for construction activities The HASP will establish protocols for preventing uncontrolled worker exposure to contaminated media during construction. The HASP will implement the following State and federal regulations govern the protection of worker safety at potential hazardous material sites:

- Worker education and training (Hazard Communication Standard) 29 CFR 1910.1200, 1915.1200, 1917.28, 1918.90, and 1926.59, 1910.1018 (inorganic arsenic)
- Construction Safety Orders 8 CCR Division 1, Chapter 4
- Lead in Construction 8 CCR 1532.1
- General Industry Safety Orders 8 CCR 5214. Inorganic Arsenic.
- Environmental Health Standards for Management of Hazardous Waste 22 CCR Division 4.5

Upon operation of the project, no hazardous materials would be used at the crossings, and no hazardous materials would be released into the public. With implementation of **Mitigation Measure HAZ-1** at all crossing locations, this impact would be less than significant.

e) For a project located within an airport land use plan or, where such a plan has not been adopted, within two miles of a public airport or public use airport, would the project result in a safety hazard or excessive noise for people residing or working in the project area?

No Impact. The Oakland International Airport is located approximately 10.5 miles south of the project. The project is located outside of the 65 A-weighted decibel scale ("dBA") Community Noise Equivalent Level ("CNEL") noise contours for the Oakland International Airport. Therefore, no impact would occur, and no mitigation is required.

f) Impair implementation of or physically interfere with an adopted emergency response plan or emergency evacuation plan?

No Impact. The project would not change the local roadway circulation pattern in a way that would physically interfere with local emergency response plans. Instead, the project would improve safety by restricting access to UPRR tracks, improving signage, accessibility improvements, and other safety features. As the project would not change roadways, local roadway circulation would remain at existing

levels and would facilitate implementation of emergency response plans and emergency evacuation plans. Therefore, no impact would occur, and no mitigation is required.

g) Expose people or structures, either directly or indirectly, to a significant risk of loss, injury or death involving wildland fires?

No Impact. The project is located in a developed urban area that does not contain wildland areas. The existing crossings are not located adjacent to natural areas that would be subject to wildland fires. The project would not result in any significant exposure of people or structures to wildland fires. Therefore, no impact would occur, and no mitigation is required.

4.10 Hydrology and Water Quality

	Significant Impact	Less than Significant with Mitigation	Less-than- Significant Impact	No Impact
Would the project:				
a) Violate any water quality standards or waste discharge requirements or otherwise substantially degrade surface or groundwater quality?				
b) Substantially decrease groundwater supplies or interfere substantially with groundwater recharge such that the project may impede sustainable groundwater management of the basin?				
c) Substantially alter the existing drainage pattern of the site or area, including through the alteration of the course of a stream or river or through the addition of impervious surfaces, in a manner which would:				
i) result in substantial erosion or siltation on- or off-site;			\boxtimes	
ii) substantially increase the rate or amount of surface runoff in a manner which would result in flooding on- or off-site;			\boxtimes	
iii) create or contribute runoff water which would exceed the capacity of existing or planned stormwater drainage systems or provide substantial additional sources of polluted runoff; or			\boxtimes	
iv) impede or redirect flood flows?			\boxtimes	
d) In flood hazard, tsunami, or seiche zones, risk release of pollutants due to project inundation?				
e) Conflict with or obstruct implementation of a water quality control plan or sustainable groundwater management plan?			\boxtimes	

Environmental Setting

The following discussion qualitatively analyzes potential impacts on the hydrological area surrounding the project.

Water Supply

The East Bay Municipal Utility District ("EBMUD") supplies water services to the City. Ninety percent of EBMUD's potable water comes from the 577-square mile watershed of the Mokelumne River on the western slope of the Sierra Nevada.²¹

EBMUD has approved and adopted an Urban Water Management Plan and Water Shortage Contingency Plan in June 2021. The City did not include projected increases in water demand due to densification and intensification of both residential and non-residential land uses.

Stormwater

The federal Clean Water Act and California's Porter-Cologne Water Quality Control Act are the primary laws related to water quality. Regulations set forth by the U.S. EPA and the State Water Resources Control Board have been developed to fulfill the requirements of this legislation. U.S. EPA's regulations include the National Pollutant Discharge Elimination System ("NPDES") permit program, which controls sources that discharge pollutants into waters of the US (e.g., streams, lakes, bays, etc.). These regulations are implemented at the regional level by water quality control boards.

The RWQCB has issued a Municipal Regional Stormwater NPDES Permit (Permit Number CAS612008). The regional permit applies to 77 Bay Area municipalities, including the City. Under the Municipal Regional Stormwater NPDES Permit, development projects that create, add, or replace 10,000 square feet or more of impervious surface area are required to control post-development stormwater runoff through source control, site design, and treatment control BMPs. Additional requirements must be met by certain large projects that create one acre or more impervious surfaces.

In addition to water quality controls, the Municipal Regional Stormwater NPDES permit requires all projects that create or replace 1 acre or more of impervious surface to manage development-related increases in peak runoff flow, volume, and duration, where such hydromodification is likely to cause increased erosion, silt pollutant generation or other impacts to beneficial uses of local rivers, streams, and creeks. The overall project would not generate more than 1 acre of impervious surface. As such, implementation of hydromodification measures to satisfy NPDES permit conditions would not be required.

Additionally, the Bancroft Way, Addison Street, and Cedar Street crossings are defined as small projects as established by RWQCB provision C3.i and governed by the Alameda County Stormwater Control guidelines. These guidelines define small projects as those which create or replace at least 2,500 square feet but less than 10,000 square feet of impervious surface. For projects over 10,000 square feet post-construction stormwater treatment is required.

Groundwater

Fluctuations in groundwater levels are common due to seasonal fluctuation, underground drainage patterns, regional fluctuations, and otherfactors. The Cedar Street crossing is located within the

²¹ East Bay Municipal Utility District. 2021. Available: https://www.ebmud.com/water/about-your-water/drink-tap/#:~:text=Most%20of%20EBMUD's%20water%20comes,slope%20of%20the%20Sierra%20Nevada. Accessed: March 2021.

Strawberry watershed basin. Both the Addison Street and Bancroft Way crossings are located in the Aquatic Park watershed basin. ²²

Tsunamis and Seiches

Seismically-induced ocean waves are caused by displacement of the sea floor by a submarine earthquake and are called tsunamis. Seiches are waves produced in a confined body of water such as a lake or reservoir by earthquake ground shaking or landsliding. Seiches are possible at reservoir, lake or pond sites. The existing crossings are located within a Tsunami Hazard Area, which has the possibility of inundation during a tsunami.²³

Regulatory Setting

Federal

Federal Emergency Management Agency

The Federal Emergency Management Agency ("FEMA") administers the National Flood Insurance Program ("NFIP") to provide subsidized flood insurance to communities that comply with FEMA regulations protecting development in floodplains. As part of the NFIP, FEMA publishes Flood Insurance Rate Maps that identify flood hazard zones within a community. Flood Insurance Rate Maps designate 100-year floodplain zones and delineate other flood hazard areas. A 100-year floodplain zone is the area that has a one in one hundred (1 percent) chance of being flooded in any one year based on historical data. Areas subject to the 1 percent flood are designated as Zone AE, A, AH, or AO on the FEMA flood maps. The project site is in Flood Zone AO, which is defined as an area of 1 percent annual chance shallow floodplain.²⁴

The Clean Water Act

The Clean Water Act establishes the basic structure for regulating discharges of pollutants into the waters of the United States and regulating quality standards for surface waters. Under the Clean Water Act, EPA has implemented pollution control programs such as setting wastewater standards for industry, and has made it unlawful to discharge any pollutant from a point source into navigable waters, unless a permit is obtained. The EPA has also developed national water quality criteria recommendations for pollutants in surface waters.

National Flood Insurance Program

FEMA established the NFIP to reduce impacts of flooding on private and public properties. The program provides subsidized flood insurance to communities that comply with FEMA regulations protecting development in floodplains. As part of the program, FEMA publishes Flood Insurance Rate Maps that identify Special Flood Hazard Areas. A Special Flood Hazard Area is an area that would be inundated by the one-percent annual chance flood, which is also referred to as the base flood or 100- year flood.

²² City of Berkeley. 2009. Watershed Map. Available: https://www.cityofberkeley.info/uploadedFiles/Public Works/Level 3-Sewers - Storm/Graphic%202%20COBWatershedmap.pdf. Accessed March 2021.

²³ California Department of Conservation. 2021. Alameda County Tsunami Hazard Area Map. Available: https://www.conservation.ca.gov/cgs/tsunami/maps/alameda. Accessed: March 2021.

²⁴ FEMA. 2014. FEMA Flood Map Service Center. Available: https://msc.fema.gov/portal/search?AddressQuery=101%20South%20Jackson%20Avenue%20San%20Jose%20CA%20#searchre sultsanchor. Accessed March 2021.

State

Statewide Construction General Permit

The SWRCB has implemented an NPDES General Construction Permit for the State of California. projects that would disturb more than one acre of land are required to submit a Notice of Intent and a Storm Water Pollution Prevention Plan ("SWPPP") to the SWRCB to apply for coverage under the NPDES Construction and Land Disturbance General Permit. Construction activities subject to this permit include grading, clearing, or any activities that cause ground disturbance such as stockpiling or excavation. The SWPPP will include the site-specific BMPs to control erosion and sedimentation and maintain water quality during the construction phase. The SWPPP also contains a summary of the structural and non-structural BMPs to be implemented during the post-construction period.

Regional

National Pollutant Discharge Elimination System Permit Program

The NPDES permit program controls sources that discharge pollutants into waters of the United States (e.g., streams, lakes, bays, etc.). For the City, these regulations are implemented at the regional level by the San Francisco RWQCB. The RWQCB is responsible for protecting the quality of surface water and groundwater by issuing and enforcing compliance with the NPDES permits and by preparation and revision of the relevant Regional Water Quality Control Plan, also known as the Basin Plan.

The San Francisco RWQCB also has issued a Municipal Regional Stormwater NPDES Permit (Permit Number CAS612008). Under the Municipal Regional Stormwater NPDES Permit, development projects that create, add, or replace 10,000 square feet or more of impervious surface area are required to control post-development stormwater runoff through source control, site design, and treatment control BMPs. For small projects, which create or replace at least 2,500 square feet but less than 10000 square feet of impervious surface, the MRP requires implementation of some post construction BMPs. Additional requirements must be met by certain large projects that create one acre or more of impervious surfaces.

In addition to water quality controls, the Regional Municipal NPDES permit has hydromodification²⁵ controls as defined in the Hydromodification Management Plan. The NPDES permit requires all new and redevelopment projects that create or replace one acre or more of impervious surface to manage development-related increases in peak runoff flow, volume, and duration, where such hydromodification is likely to cause increased erosion, silt pollutant generation or other impacts to beneficial uses of local rivers, streams, and creeks.

Statewide Construction General Permit

The SWRCB has implemented a NPDES General Construction Permit for the State of California. Projects that would disturb more than one acre of land are required to submit a Notice of Intent and a SWPPP to the SWRCB to apply for coverage under the NPDES Construction and Land Disturbance General Permit. Construction activities subject to this permit include grading, clearing, or any activities that cause

²⁵ Hydromodification is a change in stormwater runoff characteristics from a watershed caused by changes in land use conditions (i.e., urbanization) that alter the natural cycling of water. Changes in local land use can cause runoff volumes and velocity to increase which can result in a decrease in natural vegetation, changing of river/creek bank grades, soil compaction, and the creation of new drainages.

ground disturbance such as stockpiling or excavation. The SWPPP will include the site-specific BMPs to control erosion and sedimentation and maintain water quality during the construction phase. The SWPPP also contains a summary of the structural and non-structural BMPs to be implemented during the post-construction period.

Alameda County Clean Water Program

To protect the San Francisco Bay, as well as rivers and creeks, construction projects in the City of Berkeley are required to comply with the Alameda County Clean Water Program. The measures of the Clean Water Program, designed to protect water quality by minimizing land disturbances and impervious surfaces, encourage infiltration into landscape and direct runoff into vegetated areas. All development projects within the City, regardless of size, must implement construction BMPs for reducing runoff during construction. BMPs include, but are not limited to:

- Temporary erosion controls to stabilize all denuded areas until permanent erosion controls are established.
- Delineate with field markers clearing limits, easements, setbacks, sensitive or critical areas, buffer zones, trees, and drainage courses.
- Provide notes, specifications, or attachments describing the following:
- Construction, operation and maintenance of erosion and sediment controls, include inspection frequency;
- Methods and schedule for grading, excavation, filling, clearing of vegetation, and storage and disposal of excavated or cleared material;
- Specifications for vegetative cover & mulch, include methods and schedules for planting and fertilization;
- Perform clearing and earth moving activities only during dry weather.
- Use sediment controls or filtration to remove sediment when dewatering and obtain all necessary permits.
- Protect all storm drain inlets in vicinity of site using sediment controls such as berms, fiber rolls, or filters.
- Trap sediment on-site, using BMPs such as sediment basins or traps, earthen dikes or berms, silt fences, check dams, soil blankets or mats, covers for soil stock piles, etc.
- Protect adjacent properties and undisturbed areas from construction impacts using vegetative buffer strips, sediment barriers or filters, dikes, mulching, or other measures as appropriate.
- Limit construction access routes and stabilize designated access points.
- No cleaning, fueling, or maintaining vehicles on-site, except in a designated area where washwater is contained and treated.
- Store, handle, and dispose of construction materials/wastes properly to prevent contact with stormwater.
- Contractor shall train and provide instruction to all employees/subcontractors regarding construction BMPs.

- Control and prevent the discharge of all potential pollutants, including pavement cutting
 wastes, paints, concrete, petroleum products, chemicals, washwater or sediments, rinse
 water from architectural copper, and non-stormwater discharges to storm drains and
 watercourses.
- Divert on-site runoff around exposed areas; divert off-site runoff around the site (e.g., swales and dikes).

C.3 Stormwater Technical Guidance, Version 7.

C.3 Stormwater Technical Guidance, Version 7 is an Alameda Countywide Clean Water Program handbook meant to for developers, builders and project applicants, that help developers, builders, and project sponsors include post-construction stormwater controls in their projects, in order to meet local municipal requirements and State requirements in the Municipal Regional Stormwater NPDES Permit ("MRP"). The municipalities have to require post-construction stormwater controls as part of their obligations under Provision C.3 of the MRP.

Local

Groundwater Management Plan

The 2012 Watershed Management Plan describes the City's groundwater sustainability goals, and the strategies, programs, and activities that support those goals. The Watershed Management Plan satisfies the objectives of the Sustainable Groundwater Management Act enacted by the state legislature in 2014.

Berkeley General Plan

The Environmental Management element of the City's General Plan establishes policies for the management and conservation of the City's natural resources and the protection of the community from hazards. After review of the Berkeley General Plan, the following policies apply to the project:

Policy EM-23 Take action to improve water quality in creeks and Bay.

Action EM-23A Work with the EBMUD to ensure that wastewater discharges comply with the

requirements of EBMUD's Wastewater Control Ordinance No. 311 to manage

wastewater treatment discharges to protect Bay.

Policy EM-25 Protect local groundwater by promoting enforcement of state water quality

laws that ensure non-degradation and beneficial use of groundwater.

Berkeley Municipal Code

After a review of the Berkeley Municipal Code, it was determined that that the following policy is applicable to project:

Section 17.06.100

Permits. Stormwater, surface water, roof runoff, groundwater or subsurface drainage which at the time of adoption of this ordinance codified in this chapter drains into a sanitary sewer, may continue to so drain if a special temporary permit has been obtained from the Director of Public Works. Permits will not be automatically issued and may be issued only when, in the opinion of the Director of Public Works, the denial of a permit would result in extreme hardship, in hazard to property, or in similar conditions. Such permit shall be revocable at any time. In the event of revocation, the permittee shall comply

with Section 17.06.020 within one hundred eighty days of personal service or mailing of such revocation. (Ord. 5030-NS § 9, 1978).

Section 17.08.040.

Obstructing or interfering with watercourses prohibited. It is unlawful for any person, organization, institution, corporation or the City of Berkeley to fill, or cause to be filled, to obliterate or cause to be obliterated, to obstruct or cause to be obstructed, to construct a building bridging a creek or cause such building to be constructed, or in any manner to interfere with or cause to be interfered with, any natural watercourse in Berkeley which carries off at any time of the year any storm water, or any surface waters, which have been precipitated by rains. This chapter does not apply to structures or conditions existing in creeks on or before January 4, 1990. (Ord. 6956-NS § 1 (part), 2006: Ord. 5961-NS § 2, 1989).

Impact Discussion

The information in this section is based on the Water Quality and Drainage Memo prepared for this project by Kimley Horn in May 2021.²⁶

a) Violate any water quality standards or waste discharge requirements or otherwise substantially degrade surface or groundwater quality?

Less than Significant. The project would result in very little increase in impervious surfaces as the existing crossings are located in developed areas. The three crossings are small projects as described in the MRP and would include post construction BMPs to minimize runoff and pollutants conveyed in that runoff. As less than one acre of land would be disturbed during construction, the project would not be subject to a state NPDES permit. The project would be required to comply with Alameda County Stormwater Quality BMPs and Alameda County Stormwater Control guidelines to avoid and minimize pollutant discharge during construction.

During operation, the project would employ stormwater source controls to reduce the likelihood of contaminations from litter, pesticides, fertilizers, and petroleum drippings from automobiles. The source controls will require that all drainage will drain to bio-retention areas prior to discharging to the storm drain system; storm drain inlets will be clearly marked "No Dumping, Drains to Bay"; on-site storm drains will be cleaned annually, prior to the rainy season; and landscaping will be designed to minimize the need for irrigation, pesticide, and fertilizer use. With adherence to these BMPs and guidelines, the impact would be less than significant, and no mitigation is required.

b) Substantially decrease groundwater supplies or interfere substantially with groundwater recharge such that the project may impede sustainable groundwater management of the basin?

No Impact. The project would improve safety to existing railroad crossings and would operate similar to exiting conditions. The project would not require the use of water during operation. As such, the project would not decrease groundwater supplies or interfere with groundwater recharge. Therefore, there would be no impact, and no mitigation is required.

²⁶ Kimley Horn. 2021. Alameda CTC – RSEP Berkeley IS/MND Water Quality and Drainage Memo.

- c) Substantially alter the existing drainage pattern of the site or area, including through the alteration of the course of a stream or river or through the addition of impervious surfaces, in a manner which would:
 - i. result in substantial erosion or siltation on- or off-site?

Less Than Significant. Compliance with Alameda County Stormwater Quality BMPs and Alameda County Stormwater Control guidelines will require BMPs be installed and monitored throughout construction; therefore, the project would not result in substantial erosion or siltation on- or off-site. This impact would be less than significant, and no mitigation is required.

ii. substantially increase the rate or amount of surface runoff in a manner which would result in flooding on- or off-site?

Less Than Significant. As discussed above, the project would disturb less than an acre of land at each of the three crossings and would not be subject to a state NPDES permit. The three crossings are small projects as described in the MRP and would include post construction BMPs to minimize runoff and pollutants conveyed in that runoff. No improvements to the drainage conveyance system (inlets and underground pipe) are required based upon the proposed construction because discharge and stormwater runoff from the project would be minimal. Additionally, the project would follow Alameda County Stormwater Quality BMPs and Alameda County Stormwater Control guidelines to limit potential impacts from runoff and source control measures. This impact would be less than significant and no mitigation is required.

iii. create or contribute runoff water which would exceed the capacity of existing or planned stormwater drainage systems or provide substantial additional sources of polluted runoff?

Less Than Significant. The project would follow Alameda County Stormwater Quality BMPs and Alameda County Stormwater Control guidelines to limit potential impacts from runoff and source control measures. Additionally, the Water Quality and Drainage Memorandum conducted for the project concluded that there are no impacts to stormwater drainage systems. Therefore, the impact would be less than significant, and no mitigation is required.

iv. impede or redirect flood flows?

Less than Significant. Compliance with Alameda County Stormwater Quality BMPs and Alameda County Stormwater Control guidelines will require BMPs be installed and monitored throughout construction; therefore, the project would not result in substantial erosion or siltation on- or off-site. As discussed above, the project would disturb less than an acre of land at each of the three crossings and would not be subject to a state NPDES permit. The three crossings are small projects as described in the MRP and would include post construction BMPs to minimize runoff and pollutants conveyed in that runoff. No improvements to the drainage conveyance system (inlets and underground pipe) are required based upon the proposed construction because discharge and stormwater runoff from the project would be minimal. Additionally, the project would follow Alameda County Stormwater Quality BMPs and Alameda County Stormwater Control guidelines to limit potential impacts from runoff and source control measures. The Water Quality and Drainage Memorandum conducted for the project concluded that there are no impacts to stormwater drainage systems and implementation of the project would not impede of redirect flows. Therefore, the impact would be less than significant, and no mitigation is required.

d) In flood hazard, tsunami, or seiche zones, risk release of pollutants due to project inundation?

Less than Significant. The project is located within FEMA Flood Zone AO, which is defined as an area of one percent annual chance shallow floodplain. The existing crossings are within a Tsunami Hazard Area which have the potential for inundation during a tsunami. However, tsunami waves and flooding have historically resulted in little damage around Bay. Additionally, construction of the project would not introduce any additional pollutants to the existing crossings. Therefore, the risk from flood hazards, tsunami, and seiches would be less than significant, and no mitigation is required.

e) Conflict with or obstruct implementation of a water quality control plan or sustainable groundwater management plan?

Less than Significant. Construction of the project would comply with Alameda County Stormwater Quality BMPs and the Alameda County Stormwater Control guidelines. With adherence to these BMPs and guidelines, the impact would be less than significant, and no mitigation is required.

4.11 Land Use and Planning

	Significant Impact	Less than Significant with Mitigation	Less-than- Significant Impact	No Impact
Would the project:				
a) Physically divide an established community?				\boxtimes
b) Cause a significant environmental impact due to a conflict with any land use plan, policy, or regulation adopted for the purpose of avoiding or mitigating an environmental effect?				

Environmental Setting

Within the City, land use and zoning surrounding the three crossings consists of General Plan designations of Manufacturing, Manufacturing Mixed-Use, and Avenue Commercial. Zoning consists of Mixed Use/Light Industrial ("MULI"), Manufacturing, and West Berkeley Commercial ("C-W"). Development immediately surrounding the crossing locations is predominantly warehouse, aggregate distribution, parking lots, and manufacturing interspersed with commercial and business/office park uses. Schools nearby include Black Pine Upper School (1,090 feet), Rosa Parks Elementary School (1,500 feet) and Realm Charter School (1,600 feet).

The existing crossings are predominantly impervious except for the gravel ballast along the UPRR tracks. All three crossings are located on local streets which have two-lane side streets with existing single-arm gates (one in each direction) with lights and street painting at the crossing location, respectively.

Regulatory Setting

Local

Various policies in local General Plans have been adopted for avoiding or mitigating land use impacts resulting from planned development within the project area.

Berkeley General Plan

The Land Use Element of the City's General Plan provides general direction and guidance for the physical development of Berkeley. After review of the Berkeley General Plan, the following policies apply to the project:

Policy LU-6	Ensure that all residential areas are safe and attractive places to live.
Policy LU-7	Preserve and protect the quality of life in Berkeley's residential areas through careful land use decisions.
Action LU-7B	Carefully evaluate and monitor new and existing uses to minimize or eliminate negative impacts on adjacent residential uses.
Policy LU-11	Pedestrian- and Bicycle-Friendly Neighborhoods Ensure that neighborhoods are pedestrian- and bicycle-friendly with well-maintained streets, street trees, sidewalks, and pathways.

Impact Discussion

a) Physically divide an established community?

No Impact. Projects that have the potential to physically divide an established community include new freeways and highways, major arterials streets, and railroad corridors. The project would be located in a developed area surrounded by commercial, and industrial land uses. The project would be compatible with the pattern of surrounding land uses and would not physically divide an established community. Instead of dividing an established community, the project would improve safety elements at existing railroad crossings. The project would improve safety in the area and contribute to the cohesion of established communities. Therefore, no impact would occur, and no mitigation is required.

b) Cause a significant environmental impact due to a conflict with any land use plan, policy, or regulation adopted for the purpose of avoiding or mitigating an environmental effect?

No impact. The project would be consistent with existing zoning designations. The project would not require any rezoning and would improve safety at existing railroad crossings. The project has been designed in accordance with applicable City regulations. The project would be consistent with both the General Plan land use designation and local zoning and the project would not conflict with any applicable land use plans, policies, or regulations. Therefore, there would be no impact, and no mitigation is required.

4.12 Mineral Resources

	Significant Impact	Less than Significant with Mitigation	Less-than- Significant Impact	No Impact
Would the project:				
a) Result in the loss of availability of a known mineral resource that would be of value to the region and the residents of the state?				\boxtimes
b) Result in the loss of availability of a locally important mineral resource recovery site delineated on a local general plan, specific plan or other land use plan?				

Environmental Setting

According to the Mineral Land Classification Map for Alameda and San Francisco Counties, the existing crossings are within MRZ-1 zones (areas where adequate information indicates that no significant mineral deposits are present, or where it is judged that little likelihood exists for their presence). Additionally, the General Plan states that there are no active mineral extraction industries within the city.

Regulatory Setting

State

Surface Mining and Reclamation Act of 1975

The Surface Mining and Reclamation Act of 1975 ("SMARA", Public Resources Code, Sections 2710-2796) provides a comprehensive surface mining and reclamation policy with the regulation of surface mining operations to assure that adverse environmental impacts are minimized, and mined lands are reclaimed to a usable condition²⁷.

SMARA also encourages the production, conservation, and protection of the state's mineral resources. Public Resources Code Section 2207 provides annual reporting requirements for all mines in the state, under which the State Mining and Geology Board is also granted authority and obligations.

Impact Discussion

a) Result in the loss of availability of a known mineral resource that would be of value to the region and the residents of the state?

No Impact. The project is located within an area classified as MRZ-1; areas where adequate information indicates that no significant mineral deposits are present or where is it judged that little likelihood exists for their presence. Given this, implementation of the project would not result in the loss of availability of a known mineral resource of value. Therefore, no impact would occur, and no mitigation is required.

²⁷ The California Department of Conservation. 2019. SMARA Statutes and Regulations. 2019. Available: https://www.conservation.ca.gov/dmr/lawsandregulations. Accessed March 2021.

b) Result in the loss of availability of a locally important mineral resource recovery site delineated on a local general plan, specific plan or other land use plan?

No Impact. The project is located within an area classified as MRZ-1; areas where adequate information indicates that no significant mineral deposits are present or where is it judged that little likelihood exists for their presence. Given this, implementation of the project would not disturb protected mineral resources. Therefore, no impact would occur, and no mitigation is required.

4.13 Noise and Vibration

	Significant Impact	Less than Significant with Mitigation	Less-than- Significant Impact	No Impact
Would the project result in:				
a) Generation of a substantial temporary or permanent increase in ambient noise levels in the vicinity of the project in excess of standards established in the local general plan or noise ordinance, or applicable standards of other agencies?				
b) Generation of excessive groundborne vibration or groundborne noise levels?				
c) For a project located within the vicinity of a private airstrip or an airport land use plan or, where such a plan has not been adopted, within two miles of a public airport or public use airport, would the project expose people residing or working in the project area to excessive noise levels?				

Environmental Setting

Noise is typically described as any unwanted or objectionable sound and is technically described in terms of the loudness of the sound (amplitude) and frequency (pitch) of the sound. The standard unit of measurement of the loudness of sound is the decibel ("dB"). However, because the human ear is not equally sensitive to sound at all frequencies, dBA, which gives greater weight to the frequencies of sound to which the human ear is most sensitive, was devised to relate noise to human sensitivity.

The dBA measurement system is not an effective way to measure noise levels within a community since community noise is always fluctuating and changing. Therefore, other methods of describing noise levels have been developed, the most common of which are the CNEL and the Day-Night Noise Level (Ldn). Ldn is an average of all noise levels recorded over a 24-hour period, with a 10-dB penalty for nighttime noise that occurs between 10:00 p.m. and 7:00 a.m. CNEL is also an average sound level over a 24-hour period, with a 10 dB penalty added for noise between 10:00 p.m. and 7:00 a.m. and an additional 5 dB penalty added for the evening hours of 7:00 p.m. to 10:00 p.m.

The primary sources of existing noise in the project vicinity are those associated with the operations of railway and rail crossing and mobile traffic noise. The noise associated with these sources may represent a single-event noise occurrence, short-term noise, or long-term/continuous noise.

Sensitive Receptors

Noise exposure standards and guidelines for various types of land uses reflect the varying noise sensitivities associated with each of these uses. Residences, hospitals, schools, guest lodging, libraries, and churches are treated as the most sensitive to noise intrusion and therefore have more stringent noise exposure targets than do other uses, such as manufacturing or agricultural uses that are not subject to impacts such as sleep disturbance.

The project site is located in an urban area near I-80 in the City of Berkeley. As described above, the surrounding land uses are predominately commercial and industrial uses, with some residential uses to the east of the project site. Table 4-4 lists the distances and locations of the nearby sensitive receptors. Additionally, the locations of the sensitive receptors can be found in Figure 6.

Table 4-4 Closest Sensitive Receptors

Crossing	Sensitive Receptor Description	Distance and Direction from the Crossing	
Cedar Street	Single-family Residential	Approximately 365 feet east	
Cedai Street	Berkeley Unified Pre-School	Approximately 1,580 northeast	
Addison Street	Multi-family Residential	Approximately 15 feet east	
Addison street	Wulti-railing Residential	Approximately 20 feet west	
Bancroft Way	Single-family Residential	Approximately 675 feet southeast	

Source: Kimley Horn, 2023

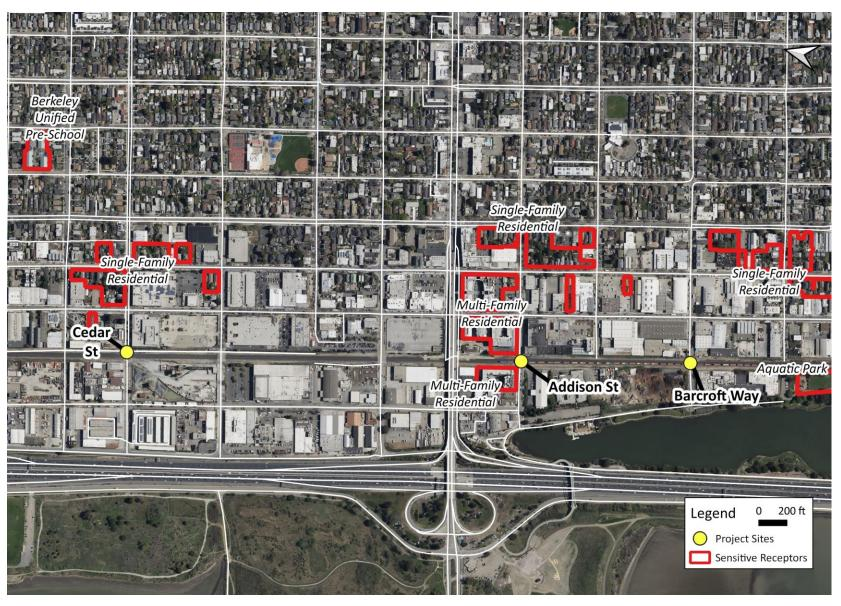


Figure 6 Noise Sensitive Receptors Locations

Regulatory Setting

Federal

Federal Transit Administration

Noise

Recommendations in the FTA's Transit Noise and Vibration Impact Assessment Manual (2018) can be used as guidance to determine whether or not a change in traffic would result in a substantial permanent increase in noise. Under the FTA standards, the allowable noise exposure increase is reduced with increasing ambient existing noise exposure, such that higher ambient noise levels have a lower allowable noise exposure increase. Table 4-5 shows the significance thresholds for increases in traffic-related noise levels. These standards are applicable to a project's impact on existing sensitive receptors.

Table 4-5 Significance of Increases in Exposure to Traffic Noise

Existing Noise Exposure (dBA L_{dn} or L_{eq})	Allowable Noise Exposure Increase (dBA L_{dn} or L_{eq})
45-49	7
50-54	5
55-59	3
60-64	2
65-74	1
75+	0

Source: Federal Transit Administration, 2018

Vibration

The FTA has published standard vibration velocities for construction equipment operations. In general, depending on the building category of the nearest buildings adjacent to the potential pile driving area, the potential construction vibration damage criteria vary. For example, for a building constructed with reinforced concrete with no plaster, the FTA guidelines show that a vibration level of up to 0.50 inch per second ("in/sec") peak particle velocity ("PPV") is considered safe and would not result in any construction vibration damage. In general, the FTA architectural damage criterion for continuous vibrations (i.e. 0.2 in/sec) appears to be conservative. The types of construction vibration impacts include human annoyance and building damage. Human annoyance occurs when construction vibration rises significantly above the threshold of human perception for extended periods of time. Building damage can be cosmetic or structural. Ordinary buildings that are not particularly fragile would not experience cosmetic damage (e.g., plaster cracks) at distances beyond 30 feet. This distance can vary substantially depending on soil composition and underground geological layer between vibration source and receiver.

Local

Berkeley General Plan

The Environmental Management element of the City's General Plan establishes policies for the management and conservation of the City's natural resources and the protection of the community from hazards. After review of the Berkeley General Plan, the following policies apply to the project:

Action EM-43A Increase enforcement of the Noise Ordinance to reduce noise impacts.

Policy EM-46 Require operational limitations and all feasible noise buffering for new uses that

generate significant noise impacts near residential, institutional, or recreational

uses.

Action EM-46B Mitigate significant noise impacts on parks and public open space, whenever

feasible.

Berkeley Municipal Code Section 13.40

After a review of the Berkeley Municipal Code, it was determined that that the following policy is applicable to project:

The City of Berkeley Municipal Code (BMC), Title 13: Public Peace, Morals and Welfare, Chapter 13.40 (Community Noise) addresses noise impacts. The ordinance establishes exterior and interior noise standards at receiving land uses and construction activity noise regulations. Section 13.40 of the BMC contains noise regulations that limit the maximum noise levels. For construction and demolition noise, Section 13.40.070.B.7 restricts the following activities:

- a. Operating or causing the operation of any tools or equipment used in construction, drilling, repair, alteration, or demolition work before 7:00 a.m. on a weekday (or before 9:00 a.m. on a weekend or holiday) or after 7:00 p.m. on a weekday (or after 8:00 p.m. on a weekend or holiday) such that the sound therefrom across a residential or commercial real property line violates Section 13.40.050 or 13.40.060, except for emergency work of public service utilities or by variance issued by the EHD. (This section shall not apply to the use of domestic power tools as specified in subsection B.11 of this section.)
- b. Noise Restrictions at Affected Properties. Where technically and economically feasible, construction activities shall be conducted in such a manner that the maximum sound levels at affected properties do not exceed those listed in Table 4-6 and Table 4-7:

Table 4-6 Noise Standard for Mobile Equipment

Schedule	R-1, R-2 Residential	R-3 and above Multi-Family Residential	Commercial/Industrial
Weekdays 7:00 a.m. to 7:00 p.m.	75 dBA	80 dBA	85 dBA
Weekends 9:00 a.m. to 8:00 p.m. and legal holidays	60 dBA	65 dBA	70 dBA

Source: City of Berkeley, 2022

Table 4-7 Noise Standard for Stationary Equipment

Schedule	R-1, R-2 Residential	R-3 and above Multi-Family Residential	Commercial/Industrial
Weekdays 7:00 a.m. to 7:00 p.m.	60 dBA	65 dBA	70 dBA
Weekends 9:00 a.m. to 8:00 p.m. and legal holidays	50 dBA	55 dBA	60 dBA

Source: BMC Section 13.40.070, City of Berkeley, 2022

Impact Discussion

Information in this section is based on the Acoustical Analysis prepared for this project by Kimley Horn in March 2023.²⁸

a) Generation of a substantial temporary or permanent increase in ambient noise levels in the vicinity of the project in excess of standards established in the local general plan or noise ordinance, or applicable standards of other agencies?

Construction

Less than Significant. Construction noise typically occurs intermittently and varies depending on the nature or phase of construction (e.g., land clearing, grading, excavation, paving). Noise generated by construction equipment, including earth movers, material handlers, can reach high levels. During construction, exterior noise levels could affect the residential neighborhoods surrounding the existing crossings. Project construction would occur approximately 15 feet from existing multi-family residences east to the project site. However, construction activities would occur throughout the project site and would not be concentrated at a single point near sensitive receptors. Noise levels typically attenuate (or drop off) at a rate of 6 dB per doubling of distance from point sources, such as industrial machinery. During construction, exterior noise levels could affect the residential neighborhoods near the construction site.

Construction activities associated with development of the project would include demolition, grading, and paving. Such activities may require graders, dozers, and tractors during grading; cranes, forklifts, generators, tractors, and welders during construction; and pavers, rollers, mixers, tractors, and paving equipment during paving. Grading and excavation phases of project construction tend to be the shortest in duration and create the highest construction noise levels due to the operation of heavy equipment required to complete these activities. It should be noted that only a limited amount of equipment can operate near a given location at a particular time. Equipment typically used during this stage includes heavy-duty trucks, backhoes, bulldozers, excavators, front-end loaders, and scrapers. Operating cycles for these types of construction equipment may involve one or two minutes of full-power operation followed by three to four minutes at lower power settings. Other primary sources of noise would be shorter-duration incidents, such as dropping large pieces of equipment or the hydraulic movement of machinery lifts, which would last less than one minute. Pile driving would not be used during

²⁸ Kimley Horn. 2023. Alameda County Rail Safety Enhancement Program – Acoustical Analysis Berkeley ISMND (Addison Way, Bancroft Way, Cedar Street)

construction. Table 4-8 depicts the typical construction equipment noise levels associated with the project.

Table 4-8 Typical Construction Equipment Noise Levels

Equipment	Typical Level (dBA) 50 Feet from the Source ¹
Concrete Mixer	85
Concrete Pump	82
Concrete Vibrator	76
Cranes	88
Dozer	85
Generator	82
Grader	85
Loader	80
Paver	85
Pump	77
Roller	85
Saw	76
Scrapper	85
Shovel	82
Truck	84

Source: Kimley Horn, 2023

Notes: ¹Calculated using the inverse square law formula for sound attenuation: dBA2 +20Log (d1/d2) where: dBA2 = estimated noise level at receptor; dBA1 = reference noise level; d1 = reference distance; d2 = receptor location distance

Following the Federal Transit Administration ("FTA")'s methodology for quantitative construction noise assessments, the FHWA Roadway Construction Noise Model (RCNM) was used to predict construction noise. Per the FTA Transit Noise and Vibration Manual, when calculating construction noise, all construction equipment is assumed to operate simultaneously at the center of the active construction zone. In reality, equipment would be operating throughout the site and not all of the equipment would be operating at the point closest to the sensitive receptors and considering the distance between the center of the project site and the sensitive receptors is a reasonable assumption. These assumptions represent the worst-case noise scenario because construction activities would typically be spread out throughout the project site, and thus some equipment would be further away from the affected receptors. In addition, construction noise levels are not constant, and in fact, construction activities and associated noise levels would fluctuate and generally be brief and sporadic, depending on the type, intensity, and location of construction activities. Construction noise would also be acoustically dispersed throughout the project site and will be masked by freeway noise and roadway noise. The noise levels identified in Table 4-9, show the exterior construction noise at the nearest sensitive receptors, without accounting for attenuation from existing physical barriers.

Table 4-9 Project Construction Noise Levels

Construction Phase	Receptor Location		Worst Case modeled Noise	BMC Noise Standard,	Exceeded?
	Land Use	Distance (feet)1	Level, dBA Leq (8-hour) 2	dBA Leq3	
Demolition	Cedar Street Residential Receptor	370	66.4	60	Yes
	Addison Street Residential Receptor	75	80.3	60	Yes
	Addison Street Residential Receptor	100	77.8	60	Yes
	Bancroft Way Residential Receptor	700	60.9	60	Yes
Grading	Cedar Street Residential Receptor	370	69.5	60	Yes
	Addison Street Residential Receptor	75	83.4	60	Yes
	Addison Street Residential Receptor	100	80.9	60	Yes
	Bancroft Way Residential Receptor	700	64.0	60	Yes
Paving	Cedar Street Residential Receptor	370	65.1	60	Yes
	Addison Street Residential Receptor	75	79.0	60	Yes
	Addison Street Residential Receptor	100	76.5	60	Yes
	Bancroft Way Residential Receptor	700	59.6	60	No
Building Construction	Cedar Street Residential Receptor	370	65.5	60	Yes

Construction Phase	Receptor Location		Worst Case modeled Noise	BMC Noise Standard,	Exceeded?
Filase	Land Use Distance (feet)1 (8-hour) 2	dBA Leq3			
	Addison Street Residential Receptor	75	79.3	60	Yes
	Addison Street Residential Receptor	100	76.8	60	Yes
	Bancroft Way Residential Receptor	700	59.9	60	No

Source: Kimley Horn, 2023

As described above in the Regulatory Setting section, the BMC limits the hours of construction to the less sensitive hours of the day (7:00 a.m. – 7:00 p.m. weekdays, 9:00 a.m. – 8:00 p.m. weekends and holidays). Therefore, construction would not occur during normal sleeping hours for residents, which is the most sensitive time for exposure to noise. This section also states that during the construction period, where technically and economically feasible, construction activities shall be conducted in such a manner that the maximum sound levels from stationary equipment at affected properties will not exceed 60 dBA Leq on weekdays and 50 dBA Leq on weekends and holidays in the R-1 and R-2 zoning districts, and 70 dBA Leq on weekdays and 60 dBA Leq on weekends and holidays in Commercial and Industrial.

As indicated in Table 4-9, construction noise levels at the project site would range between 59.6 dBA and 83.4 dBA at the closest sensitive receptors approximately 15 feet east of the Addison Street crossing. The highest anticipated construction noise level of 83.4 dBA is expected to occur during the grading phase. It is anticipated that noise from construction of the proposed project would exceed these limits without implementation of noise reduction measures.

The project would be required to implement several of the City's COAs including condition of approval (COA) Construction Noise Reduction Program (#17), COA: Construction Noise Management – Public Notice Required (#21), COA: Construction Phases (#22), COA: Construction Hours (#49), COA: Construction Hours – Exceptions (#50), and COA: Project Construction Website (#51), would reduce construction noise levels at nearby receptors to the maximum extent that is technically and economically feasible.

Because noise would be reduced to the maximum extent that is technically and economically feasible, the project construction would be consistent with the regulations outlined in the Berkeley noise ordinance, BMC Section 13.40.070. The proper implementation of these COAs would ensure that the

¹Distance measured from the center of the project site to the receptor's nearest property line.

²Modeled noise levels conservatively assume the simultaneous operation of all pieces of equipment.

³BMC Section 13.40.070 states that during the construction period, where technically and economically feasible, construction activities shall be conducted in such a manner that the maximum sound levels from stationary equipment at affected properties will not exceed 60 dBA Leq on weekdays and 50 dBA Leq on weekends and holidays in the R-1 and R-2 zoning districts, and 70 dBA Leq on weekdays and 60 dBA Leq on weekends and holidays in commercial districts.

construction of the proposed project would not conflict with the City of Berkeley's construction noise standards and therefore, construction noise impacts would be less than significant.

Standard Conditions

COA: Construction Noise Reduction Program (#17). The applicant shall develop a site-specific noise reduction program prepared by a qualified acoustical consultant to reduce construction noise impacts to the maximum extent feasible, subject to review and approval of the Zoning Officer. The noise reduction program shall include the time limits for construction listed above, as measures needed to ensure that construction complies with BMC Section 13.40.070. The noise reduction program should include, but shall not be limited to, the following available controls to reduce construction noise levels as low as practical:

- A. Construction equipment should be well maintained and used judiciously to be as quiet as practical.
- B. Equip all internal combustion engine-driven equipment with mufflers, which are in good condition and appropriate for the equipment.
- C. Utilize "quiet" models of air compressors and other stationary noise sources where technology exists. Select hydraulically or electrically powered equipment and avoid pneumatically powered equipment where feasible.
- D. Locate stationary noise-generating equipment as far as possible from sensitive receptors when adjoining construction sites. Construct temporary noise barriers or partial enclosures to acoustically shield such equipment where feasible.
- E. Prohibit unnecessary idling of internal combustion engines.
- F. If impact pile driving is required, pre-drill foundation pile holes to minimize the number of impacts required to seat the pile.
- G. Construct solid plywood fences around construction sites adjacent to operational business, residences, or other noise-sensitive land uses where the noise control plan analysis determines that a barrier would be effective at reducing noise.
- H. Erect temporary noise control blanket barriers, if necessary, along building facades facing construction sites. This mitigation would only be necessary if conflicts occurred which were irresolvable by proper scheduling. Noise control blanket barriers can be rented and quickly erected.
- I. Route construction related traffic along major roadways and away from sensitive receptors where feasible.

COA: Construction Noise Management – Public Notice Required (#21). At least two weeks prior to initiating any construction activities at the site, the applicant shall provide notice to businesses and residents within 500 feet of the project site. This notice shall at a minimum provide the following:

- project description,
- description of construction activities during extended work hours and reason for extended hours,
- daily construction schedule (i.e., time of day) and expected duration (number of months),

- the name and phone number of the Project Liaison for the project that is responsible for responding to any local complaints, and
- that construction work is about to commence.

The liaison would determine the cause of all construction-related complaints (e.g., starting too early, bad muffler, worker parking, etc.) and institute reasonable measures to correct the problem. A copy of such notice and methodology for distributing the notice shall be provided in advance to the City for review and approval.

COA: Construction Phases (#22). The applicant shall provide the Zoning Officer with a schedule of major construction phases with start dates and expected duration, a description of the activities and anticipated noise levels of each phase, and the name(s) and phone number(s) of the individual(s) directly supervising each phase. The Zoning Officer or his/her designee shall have the authority to require an on-site meeting with these individuals as necessary to ensure compliance with these conditions. The applicant shall notify the Zoning Officer of any changes to this schedule as soon as possible.

COA: Construction Hours (#49). Construction activity shall be limited to between the hours of 7:00 AM and 6:00 PM on Monday through Friday, and between 9:00 AM and 4:00 PM on Saturday. No construction-related activity shall occur on Sunday or any Federal Holiday.

COA: Construction Hours – Exceptions (#50). It is recognized that certain construction activities, such as the placement of concrete, must be performed in a continuous manner and may require an extension of these work hours. Prior to initiating any activity that might require a longer period, the developer must notify the Zoning Officer and request an exception for a finite period of time. If the Zoning Officer approves the request, then two weeks prior to the expanded schedule, the developer shall notify businesses and residents notice and methodology for distributing the notice shall be provided in advance to the City for review and approval. The project shall not be allowed more than 15 extended working days.

COA: Project Construction Website (#51). The applicant shall establish a project construction website with the following information clearly accessible and updated monthly or more frequently as changes warrant:

- Contact information (i.e., "hotline" phone number, and email address) for the project construction manager.
- Calendar and schedule of daily/weekly/monthly construction activities.
- The final Conditions of Approval, Mitigation Monitoring and Reporting Program, Transportation Construction Plan, Construction Noise Reduction Program, and any other reports or programs related to construction noise, air quality, and traffic.

Further, the proposed project would be required to adhere to the Caltrans Standard Conditions that ensure that all construction equipment is equipped with properly operating and maintained mufflers and other state required noise attenuation devices, helping to reduce noise at the source. The Caltrans Standard Conditions would ensure that construction noise levels do not exceed the City's standards and that time-of-day restrictions are adhered to. Therefore, with implementation of these conditions, construction noise impacts to nearby receptors would be further reduced.

Operation

Less than Significant. During operation, the improved crossings would function similar to the existing conditions. Vehicular traffic and pedestrians would be able to use the crossings as they do under existing conditions, but with improved safety. Operation of the project would not change the frequency or speed of existing trains along UPRR tracks or effect the volume of vehicles using the crossing. Since no change in vehicle or train trips and no new vehicle trips are generated by the project there would be no impact to operational noise as a result of project operation.

Implementation of the City's standard conditions would reduce construction noise impacts to the extent feasible, as required by BMC Section 13.40.070. With implementation of the City's standard conditions of approval, construction noise impacts would be reduced to a less-than-significant level. No mitigation is required.

b) Generation of excessive groundborne vibration or groundborne noise levels?

Less than Significant. Construction activities have the potential to result in varying degrees of temporary ground vibration, depending on the specific construction equipment used and operations involved. Ground vibration generated by construction equipment spreads through the ground and diminishes in magnitude with increases in distance. The effects of ground vibration may be imperceptible at lowest levels, low rumbling sounds and detectable vibrations at moderate levels, and damage to nearby structures at the highest levels. Project construction would result in vibration levels that would be felt in the immediate vicinity of construction activities and may be felt at nearby properties. Project operation would not have the potential to result in notable vibration.

The City has not adopted a significance threshold to assess vibration impacts during construction and operation. Therefore, the FTA standard vibration velocities, described in Regulatory Setting of Section 4.13, for construction equipment operation is used to evaluate potential construction vibration impacts. Table 4-10, lists vibration levels at 15 and 25 feet for typical construction equipment. Groundborne vibration generated by construction equipment spreads through the ground and diminishes in magnitude with increases in distance. As indicated in Table 4-10, based on FTA data, vibration velocities from typical heavy construction equipment operations that would be used during project construction range from 0.003 to 0.192 in/sec PPV from 15-25 feet from the source of activity. The nearest sensitive receptors are the multi-family residences approximately 15 feet from the Addison Street crossing for the proposed project.

Table 4-10 Typical Construction Equipment Vibration Levels

Equipment	Typical Level (dBA) 15 Feet from the Source ¹	Typical Level (dBA) 25 Feet from the Source ¹
Large Bulldozer	0.192	0.089
Loaded Trucks	0.164	0.076
Rock Breaker	0.127	0.059
Jackhammer	0.075	0.035
Small Bulldozer/Tractors	0.007	0.003

Source: Kimley Horn, 2023

Notes: 1 Calculated using the inverse square law formula for sound attenuation: $dBA_2 + 20Log(d_1/d_2)$ where: $dBA_2 =$ estimated noise level at receptor; $dBA_1 =$ reference noise level; $d_1 =$ reference distance; $d_2 =$ receptor location distance

Therefore, construction equipment vibration velocities would not exceed the FTA's 0.20 peak particle velocity threshold. In general, other construction activities would occur throughout the project site and would not be concentrated at the point closest to the nearest residential structure. Therefore, vibration impacts associated with the project would be less than significant, and no mitigation is required.

c) For a project located within the vicinity of a private airstrip or an airport land use plan or, where such a plan has not been adopted, within two miles of a public airport or public use airport, would the project expose people residing or working in the project area to excessive noise levels?

Less than Significant. The Oakland International Airport is located approximately 10.5 miles south of the project site. The project is located outside of the 65 dBA CNEL noise contours for the Oakland International Airport. Therefore, this impact would be less-than-significant, and no mitigation is required.

4.14 Population and Housing

	Significant Impact	Less than Significant with Mitigation	Less-than- Significant Impact	No Impact
Would the project: a) Induce substantial population growth in an area, either directly, (for example, by proposing new homes and businesses) or indirectly (for example, through extension of roads or other infrastructure)?				\boxtimes
b) Displace substantial numbers of existing people or housing, necessitating the construction of replacement housing elsewhere?				\boxtimes

Impact Discussion

a) Induce substantial population growth in an area, either directly, (for example, by proposing new homes and businesses) or indirectly (for example, through extension of roads or other infrastructure)?

No Impact. The project is limited to transportation safety improvements at existing railroad crossings and does not include the construction of residential units. The project would not result in a substantial increase in employment such that population growth could be induced indirectly. Therefore, no impact would occur, and no mitigation is required.

b) Displace substantial numbers of existing people or housing, necessitating the construction of replacement housing elsewhere?

No Impact. There are no existing residential uses on the existing crossings; therefore, the project would not displace individuals or residents, necessitating the construction of replacement housing elsewhere. Therefore, no impact would occur, and no mitigation is required.

4.15 Public Services

	Significant Impact	Less than Significant with Mitigation	Less-than- Significant Impact	No Impact
Would the project:				
a) Would the project result in substantial adverse physical impacts associated with the provision of new or physically altered governmental facilities, need for new or physically altered governmental facilities, the construction of which could cause significant environmental impacts, in order to maintain acceptable service ratios, response times or other performance objectives for any of the public services:				
i) Fire protection?				
ii) Police protection?				
iii) Schools?				
iv) Parks?				
v) Other public facilities?				

Environmental Setting

Fire Protection

The Berkeley Fire Department ("BFD") provides fire and emergency services to residents of the City including firefighting and rescue, fire prevention and training, and emergency medical services. The BFD provides emergency response services for immediate life-threatening situations including fire suppression, hazardous materials control and rescue in Berkeley. The BFD has seven fire stations, each with an engine company consisting of three fire fighters and a fire engine. In addition, stations 2 and 5, the downtown fire stations, both have staffed aerial ladder trucks. The Department's staffing standards include seven engines with three persons each, two trucks with three persons each, three ambulances with two paramedics each, and one assistant fire chief on duty 24 hours a day. The City's goal for BFD staffing is reviewed each budget cycle²⁹. This review includes consideration of historical and current year information related to fire and emergency services. City population increases are not weighed in the BFD's evaluation of staffing needs. The City's Fire Department Station 1 is located closest to Bancroft Way at the Corner of Eighth Street and Fourth Street.

²⁹ City of Berkeley. 2001. Berkeley Draft General Plan EIR. Prepared by LSA Associates Inc. 2001. Available: https://www.cityofberkeley.info/uploadedFiles/Planning_(new_site_map_walk-through)/Level_3_-_General/1intro.pdf. Accessed March 2021.

Police Protection

The Berkeley Police Department ("BPD") provides services intended to protect life and property, prevent crime, arrest criminal offenders, and improve the quality of life in the City. The Department consists of three divisions: Patrol, Support and Administrative. The Patrol Division, the largest, responds to calls for police services, provides animal control, conducts drug enforcement activities, and maintains the Foot Patrol Detail and Bicycle Unit. Traditional public safety methods, such as patrolling in automobiles and investigating crimes, are augmented by outreach programs in which the officers become involved with neighborhood organizations, addressing problems such as drug-trafficking. The Traffic and Parking Bureau is within the Administrative Division.³⁰ The Detective Bureau is within the Support Division, which also provides other general administrative support functions. The City's goal for BPD staffing is reviewed each budget cycle. This review includes consideration of historical and current year reported crime rates. City population increases are not weighed in the BPD's evaluation of staffing needs. Standard response time for priority one calls (i.e., life threatening situations) is 5 minutes from time of dispatch.

Schools

Schools in the City include both the public schools of the Berkeley Unified School District and the University of California, as well as a large number of private schools. The existing crossings are located within the Berkeley Unified School District which operates 35 schools serving the entire City. Schools near the existing crossings include Golestan Preschool, Via Center School, Rosa Parks Elementary School, and Realms Charter School.

Library Services

The Berkeley Public Library has been providing public library services to the Berkeley community since 1893. The library operates a Central Library, four Branch Libraries, and a Tool Lending Library. There are no libraries located within a 0.5-mile radius of the project.

Regulatory Setting

State

Quimby Act – California Code Sections 66475-66478

The Quimby Act (California Government Code Sections 66475-66478) was approved by the California legislature to preserve open space and parkland in the state. The Quimby Act authorizes local governments to establish ordinances requiring developers of new subdivisions to dedicate parks, pay an in-lieu fee, or perform a combination of the two. The City has adopted a Parkland Dedication Ordinance and a Park Impact Ordinance, consistent with the Quimby Act.

Local

Berkeley General Plan

Various policies in the General Plan have been adopted for avoiding or mitigating impacts to public services resulting from planned development within the City.³¹ After review of the Berkeley General Plan, the following policies apply to the project:

³⁰ City of Berkeley. 2001. Berkeley Draft General Plan EIR. Prepared by LSA Associates Inc. 2001. Available: https://www.cityofberkeley.info/uploadedFiles/Planning_(new_site_map_walk-through)/Level_3_-_General/1intro.pdf. Accessed March 2021.

³¹ City of Berkeley. 2003. City of Berkeley General Plan: A Guide for Public Decision Making. 2003. Available:

Policy S-1 G Conduct coordinated planning and training between local and regional police, fire, and public health agencies in preparation for natural and man-made disasters, and ensure that the City's disaster response communication technologies are compatible with regional agency communication technologies.

Impact Discussion

a) Would the project result in substantial adverse physical impacts associated with the provision of new or physically altered governmental facilities, need for new or physically altered governmental facilities, the construction of which could cause significant environmental impacts, in order to maintain acceptable service ratios, response times or other performance objectives for any of the public services:

i. Fire Protection?

No Impact. Fire protection services are currently provided at the existing crossings by the BFD. The project would adhere with current fire codes to reduce potential fire hazards. Because the project would not include housing or other uses that would induce substantial growth in the area, the project would not increase demand on fire protection providers such that new facilities would be required. Therefore, there would be no impact, and no mitigation is required.

ii. Police Protection?

No Impact. Police protection are currently provided at the existing crossings by the BPD. The project would adhere appropriate safety measures to minimize criminal activity. Because the project would not include housing or other uses that would induce substantial growth in the area, the project would not increase demand on police protection providers such that new facilities would be required. Therefore, there would be no impact, and no mitigation is required.

iii. Schools?

No Impact. The project would not include any residential uses. The project would include pedestrian and safety improvements at existing railroad crossings. Due to the nature of the project, safer sidewalk connectivity will provide safer pedestrian travel routes for existing residents to nearby schools. As the project is a safety improvement project, the project would not have an impact on schools, and no mitigation is required.

iv. Parks?

No Impact. The project would not include any residential uses. The project would include pedestrian and safety improvements at existing railroad crossings. Due to the nature of the project, safer sidewalk connectivity will provide safer pedestrian travel routes for existing residents to parks and recreational facilities. As the project is a safety improvement project, the project would not have an impact on park facilities, and no mitigation is required.

v. Other public facilities?

No Impact. Open space and other public facilities such as libraries are typically provided to serve residents within their respective jurisdictions. Given the project has no residential component, project

https://www.cityofberkeley.info/Planning_and_Development/Home/General_Plan__A_Guide_for_Public_Decision-Making.aspx. Accessed March 2021.

implementation would not increase demand for other public facilities. Therefore, no impact would occur, and no mitigation is required.

4.16 Parks and Recreation

	Significant Impact	Less than Significant with Mitigation	Less-than- Significant Impact	No Impact
a) Would the project increase the use of existing neighborhood and regional parks or other recreational facilities such that substantial physical deterioration of the facility would occur or be accelerated?				\boxtimes
b) Does the project include recreational facilities or require the construction or expansion of recreational facilities which might have an adverse physical effect on the environment?				

Environmental Setting

The City contains a variety of regional and joint-use open space and recreational facilities that include natural resources, parks, playgrounds, gardens, marina facilities, and swim centers. The City's park system provides traditional activities, such as sports fields, swimming pools, recreation centers, tennis and basketball courts, as well as numerous tot and school age play areas. In addition, the City's parks include many unique public outdoor environments, such as the historic Rose Garden, a 1,000- berth Marina, a 3,000-foot fishing pier, off-leash dog areas, kite flying, community gardens, Adventure Playground, Nature Center, and a variety of water sports.

Open space and recreation use near the project include public parks and the Aquatic Park. The Aquatic Park is situated approximately 300 feet from the Bancroft Way crossing and approximately 600 feet from Addison Street crossing. Public parks include George Florence Park which is located approximately 0.5 miles from Addison Street and Bancroft Way, and the James Kennedy Recreation Center located approximately 0.3 miles from Cedar Street. There are no open space and recreation land uses present on or adjacent to the existing crossings.

Regulatory Setting

Local

Berkeley General Plan

Various policies in the General Plan have been adopted for the purpose of avoiding or mitigating impacts to parks and recreational activity resulting from planned development within the project area. After review of the Berkeley General Plan, the following policies apply to the project:

Action OS-9C	Provide new safe pedestrian and bicycle railroad crossings, particularly at the southern end of the site, for improved access and circulation from nearby neighborhoods to Aquatic Park.
Action OS-10A	Develop and maintain a citywide pedestrian and bicycle network that links open space and recreation facilities with bicycle and walking paths along tree-lined streets, publicly owned pathways, creeks, and other greenways.

Impact Discussion

a) Would the project increase the use of existing neighborhood and regional parks or other recreational facilities such that substantial physical deterioration of the facility would occur or be accelerated?

No Impact. The project would not include any residential uses, nor would it result in employment-related growth. As such, the project would not contribute to the physical deterioration of parks or recreations facilities as it would not increase the use of these facilities. Therefore, there would be no impact on parks and recreational facilities, and no mitigation is required.

b) Does the project include recreational facilities or require the construction or expansion of recreational facilities which might have an adverse physical effect on the environment?

No Impact. The project would not include any residential uses, nor would it result in employment-related growth. The project does not include recreational facilities, nor does it require the construction or expansion of recreational facilities. As such, there would not be an increase in the use of parks and recreational facilities. Therefore, there would be no impact on parks and recreational facilities, and no mitigation is required.

4.17 Transportation/Traffic

	Significant Impact	Less than Significant with Mitigation	Less-than- Significant Impact	No Impact
Would the project:				
a) Conflict with a program, plan, ordinance or policy addressing the circulation system, including transit, roadway, bicycle and pedestrian facilities?			\boxtimes	
b) Conflict or be consistent with CEQA Guidelines section 15064.3, subdivision (b)?				
c) Substantially increase hazards due to a geometric design feature (e.g., sharp curves or dangerous intersections) or incompatible uses (e.g., farm equipment)?				\boxtimes
d) Result in inadequate emergency access?				

Environmental Setting

The following discussion qualitatively analyzes potential impacts on the local transportation network.

Regional Access

Regional access to the existing crossings is provided by Interstate 80 (I-80), located east of the crossings. I-80 is an east-west interstate which extends north through north through Alameda County and southwestward to San Francisco. Primary access to and from the I-80 is provided via various on-and-off ramps near the existing crossings.

Local Access

Roadways that provide primary vehicular circulation to the existing crossings include Cedar Street, Addison Street, and Bancroft Way. Access provided by each roadway is discussed below:

- **Cedar Street** is a two-lane side street that connects local industrial businesses and high density apartments to downtown Berkeley.
- Addison Street is a four-lane side street that begins at Bolivia Drive and connects local businesses and high density apartments to downtown Berkeley.
- **Bancroft Way** is a two-lane side street that begins at Bolivia Drive and connects local businesses to downtown Berkeley.

Regulatory Setting

Local

Berkeley Strategic Transportation Plan

The Berkeley Strategic Transportation Plan is a cohesive and comprehensive guide to achieving the transportation future that is defined by the adopted Complete Streets Policy and detailed in existing planning documents, capital expenditure plans, and other city policies and programs. After a review of the Berkeley Strategic Transportation Plan, the following goals of the Berkeley Strategic Transportation Plan are relevant to the project:

Goal 1	Increase Mobility	and Access fo	or all Mode Choices

Goal 2 Increase User Safety

Goal 3 Increase Access to Commercial Districts and Opportunity Areas

Goal 4 Increase Transportation Choices for Disadvantaged Communities

Goal 5 Increase Environmental Sustainability and Resiliency Berkeley General Plan

Berkeley General Plan

The Transportation Element of the City's General Plan emphasizes the importance of making more efficient use of the existing transportation systems that serve the City. After a review of the Berkeley General Plan, the following policies and actions are applicable to the project:

Policy T-25	Maintain streets, sidewalks, and other public infrastructure to reduce long-term replacement costs.
Action T-25B	Coordinate pedestrian and transit public improvements with street repairs and repaving.
Action T-25C	Ensure that street repairs and repaving are completed without negatively affecting the disabled or bicyclists (e.g., ensure that all repaving and patching provides a smooth surface for bicyclists and wheelchairs).
Policy T-50	Maintain and improve sidewalks in residential and commercial pedestrian areas throughout Berkeley and in the vicinity of public transportation facilities so that they are safe, accessible, clean, attractive, and appropriately lighted.
Action T-50A	Prioritize pedestrian-serving public improvements, such as sidewalk repair and widening, bus shelters, street trees and lighting, public art, fountains, and directional signs.
Action T-50B	Establish safe, attractive pedestrian connections between residential areas, transit, shopping areas, and schools and other community facilities.
Action T-50C	Ensure that sidewalks are kept in good repair and are level, with a suitable grade for pedestrians and wheelchairs. Discourage, and when possible, prevent new developments from creating uncomfortably steep grades.

Berkeley Municipal Code

After review of the Berkeley Municipal Code, it was determined that the following policies are applicable to the project:

Section 14.48.020. Obstructions on streets and sidewalks. It is unlawful for any person to place or

cause to be placed anywhere upon any Sidewalk, Parklet or roadway, any object which obstructs, restricts, or prevents the use of any portion of such Sidewalk, Parklet or roadway, except as set forth in this Chapter or in a regulation promulgated by the City Manager and adopted by the City Council.

Section 14.48.040. Construction materials and barricades. Materials used in the construction or

repair of any building or structure, together with the necessary pedestrian walkways, barricades and warning signs, when required permits have been obtained from the City. (Ord. 7632-NS § 1 (part), 2018: Ord. 3262-NS § 12.1-b,

1952).

Impact Discussion

a) Conflict with a program, plan, ordinance or policy addressing the circulation system, including transit, roadway, bicycle and pedestrian facilities?

Less than Significant. Project construction would add vehicle trips to nearby roadways as construction workers and vehicles enter and exit the crossings. However, construction related trips represent a negligible traffic increase that would cease after construction and would not permanently affect traffic circulation in the area. Once construction equipment is in place, there would be no interruptions to traffic service during the construction period. The Berkeley Strategic Plan has adopted plans and goals supporting improvements associated with walkable streets, and bicycle and pedestrian crossing improvements. Operation of the project would be similar to existing conditions with improved safety for automobiles, pedestrians and bicyclists at the railroad crossings. Therefore, the project is in compliance with applicable City plans, and any impacts to the circulation system will be less than significant, and no mitigation is required.

b) Conflict or be consistent with CEQA Guidelines section 15064.3, subdivision (b)?

Less than Significant. The project has been evaluated in conformance with CEQA Guidelines Section 15064.3 and would not conflict or be inconsistent with CEQA Guidelines Section 15064.3, subdivision (b). Generally, vehicle miles traveled is the most appropriate measure of transportation impacts. For the purpose of this analysis "vehicle miles traveled" refers to the amount and distance of automobile travel attributable to the project. Construction related traffic impacts would be negligible and are temporary in nature. The improved crossings will function similar to existing conditions.

The project would not include land uses that represent new sources of automobile trips, such as residences, offices, or public parks. The project would improve safety at existing railroad crossings. Additionally, the project would provide safer alternative travel routes for non-motorized travelers that would generally reduce VMT. Therefore, the project would not permanently increase regional miles travelled, and this impact would be less than significant, and no mitigation is required.

c) Substantially increase hazards due to a geometric design feature (e.g., sharp curves or dangerous intersections) or incompatible uses (e.g., farm equipment)?

No Impact. The project would improve safety at existing rail crossings. This would result in a beneficial impact by reducing hazards, no mitigation is required.

d) Result in inadequate emergency access?

No Impact. Emergency access to the project stie would continue to be provided by existing roadways. Emergency access would be provided via Bancroft Way, Addison Street, and Cedar Street, respectively. The project would comply with all emergency access standards of the Berkeley Fire Department and Police Department. Therefore, the project would not result in inadequate emergency access. No impact would occur, and no mitigation is required.

4.18 Tribal Cultural Resources

	Significant Impact	Less than Significant with Mitigation	Less-than- Significant Impact	No Impact
a) Would the project cause a substantial adverse change in the significance of a tribal cultural resource, defined in Public Resources Code section 21074 as either a site, feature, place, cultural landscape that is geographically defined in terms of the size and scope of the landscape, sacred place, or object with cultural value to a California Native American tribe, and that is:				
i) Listed or eligible for listing in the California Register of Historical Resources, or in a local register of historical resources as defined in Public Resources Code section 5020.1(k)?				
ii) A resource determined by the lead agency, in its discretion and supported by substantial evidence, to be significant pursuant to criteria set forth in subdivision (c) of Public Resources Code Section 5024.1? In applying the criteria set forth in subdivision (c) of Public Resource Code Section 5024.1, the Lead Agency shall consider the significance of the resource to a California Native American tribe.				

Environmental Setting

Tribal cultural resources are sites, features, places, cultural landscapes, sacred places, and objects with cultural value to a tribe that are listed, or determined to be eligible for listing, in the national, state, or local register of historical resources. Additionally, a tribal cultural resource may be a resource that the Lead Agency determines, in its discretion, is a tribal cultural resource. Cultural resources are generally defined as traces of human occupation and activity that include prehistoric and historic archaeological sites, districts, and objects; standing historic structures buildings, districts, and objects; and locations of important historic events of sites of traditional and/or cultural importance to various groups. Tribal cultural resources signify the intent to protect resources specifically of cultural value to a tribe. Specifically, the criteria set forth in subdivision (c) of Public Resources Code Section 5024.1 protect the following resources:

(c) A resource may be listed as an historical resource in the CRHP if it meets any of the following NRHP criteria:

- (1) Is associated with events that have made a significant contribution to the broad patterns of California's history and cultural heritage.
- (2) Is associated with the lives of persons important in our past.
- (3) Embodies the distinctive characteristics of a type, period, region, or method of construction, or represents the work of an important creative individual, or possesses high artistic values.
- (4) Has yielded, or may be likely to yield, information important in prehistory or history.

Native American cultural resources in the city tend to be located along historic bay margins, at or under broad alluvial fans, at the base of hills, and on broad midslope terrace, and always near seasonal and perennial sources of fresh water. Given the environmental setting of the city and the existence of many of these natural features, a potential for Native American cultural resources exists within the City limits.

As part of the process of identifying cultural resources in or near the project, Rincon contacted the NAHC on April 8, 2021, to request a review of the Sacred Lands File ("SLF"). The SLF is an inventory of places of cultural or traditional significance to California Native American tribes. The NAHC emailed a response on April 21, 2021, stating that the results of the SLF search were positive for sensitivity to the presence of Native American cultural resources within the project site, and provided a list of 11 local Native American contacts.

Regulatory Setting

State

Native American Tribal Cultural Resources

On September 25, 2014, Governor Edmund G. Brown signed Assembly Bill 52 (AB 52), creating a new category of environmental resources (tribal cultural resources), which must be considered under CEQA. The legislation includes new requirements for consultation regarding projects that may affect a tribal cultural resource, a definition of "tribal cultural resource", and a list of recommended mitigation measures. AB 52 also requires lead agencies to provide notice to tribes that are traditionally and culturally affiliated with the geographic area if they have requested to be notified of projects proposed within that area. Where a project may have a significant impact on a tribal cultural resource, consultation is required until the parties agree to mitigate or avoid a significant impact on a tribal cultural resource or when it is concluded that mutual agreement cannot be reached. Currently, the City has one tribal representative from the Ohlone Indian Tribe who has requested to be notified of any project that requires and IS/MND or EIR and includes ground disturbance within the City.

Local

Berkeley General Plan

Various policies in the General Plan have been adopted for avoiding or mitigating impacts to public services resulting from planned development within the City. After review of the Berkeley general Plan, the following policies apply to the project:

Policy LU-7	Preserve and protect the quality of life in Berkeley's residential areas through careful land use decisions.
Action LU-7	Require that new development is consistent with zoning density standards and compatible with the existing scale, historic character and surrounding uses.
Policy PD-3	Increase the extent of regulatory protection that applies to structures, sites, and areas that are historically or culturally significant.

Action PD-3 For any public or private project that may adversely affect an archaeological

site, consult with the North Central Information Center of the California Historical Resources Information System require site evaluation as may be indicated, and attempt to prevent or mitigate any adverse impacts.

Policy PD-4 Use regulations to protect the character of neighborhoods and districts, and

respect the particular conditions of each area.

Impact Discussion

The information in this section is based on the Cultural Resources Study prepared for this project by Rincon Consultants in July2021.³²

- a) Cause a substantial adverse change in the significance of a tribal cultural resource, defined in Public Resources Code section 21074 as either a site, feature, place, cultural landscape that is geographically defined in terms of the size and scope of the landscape, sacred place, or object with cultural value to a California Native American tribe, and that is:
 - i. Listed or eligible for listing in the California Register of Historical Resources, or in a local register of historical resources as defined in Public Resources Code section 5020.1(k)?

Less than Significant with Mitigation. As stated above in Section 2.5, Cultural Resources, the likelihood of encountering archeological or other buried cultural resources is moderately low but could occur during ground moving construction work.

A Sacred Lands File search was requested on April 8, 2021. The Sacred Lands File, operated by the NAHC, is a confidential set of records containing places of religious or social significance to Native Americans. A response from the NAHC was received on April 21, 2021 and indicated that Native American cultural sites have previously been identified on the project site. During the public review period, Alameda CTC will be conducting tribal consultation with the suggested tribes, as required under AB 52. Results of the tribal consultation will be incorporated into the Final ISMND.

In addition to tribal consultation, implementation of Mitigation Measure CUL-1 and Mitigation Measure CUL-2 at all crossing locations would ensure any previously unidentified Native American archeological resources or remains encountered during construction are handled appropriately. With implementation of these mitigation measures, impacts to tribal cultural resources would be less than significant.

ii. A resource determined by the Lead Agency, in its discretion and supported by substantial evidence, to be significant pursuant to criteria set forth in subdivision (c) of Public Resources Code Section 5024.1? In applying the criteria set forth in subdivision (c) of Public Resource Code Section 5024.1, the Lead Agency shall consider the significance of the resource to a California Native American tribe.

Less than Significant with Mitigation. As stated above in **Section 4.5, Cultural Resources**, the likelihood of encountering archeological or other buried cultural resources is moderately low but could occur during ground moving construction work.

A Sacred Lands File search was requested on April 8, 2021. The Sacred Lands File, operated by the NAHC, is a confidential set of records containing places of religious or social significance to Native Americans. A

³² Rincon Consultants. 2021. Cultural Resources Study, Alameda County Transportation Commission Rail Safety Enhancement Program: Berkeley, Alameda County, California.

response from the NAHC was received on April 21, 2021 and indicated that Native American cultural sites have previously been identified on the project site. During the public review period, Alameda CTC will be conducting tribal consultation with the suggested tribes, as required under AB 52. Results of the tribal consultation will be incorporated into the Final ISMND.

In addition to tribal consultation, implementation of **Mitigation Measure CUL-1** and **Mitigation Measure CUL-2** at all crossing locations would ensure any previously unidentified Native American archeological resources or remains encountered during construction are handled appropriately. With implementation of these mitigation measures, impacts to tribal cultural resources would be less than significant.

4.19 Utilities and Service Systems

	Significant Impact	Less than Significant with Mitigation	Less-than- Significant Impact	No Impact
Would the project:				
a) Require or result in the relocation or construction of new or expanded water, wastewater treatment or storm water drainage, electric power, natural gas, or telecommunications facilities, the construction or relocation of which could cause significant environmental effects?				
b) Have sufficient water supplies available to serve the project and reasonably foreseeable future development during normal, dry and multiple dry years?				
c) Result in a determination by the wastewater treatment provider which serves or may serve the project that it has adequate capacity to serve the project's projected demand in addition to the provider's existing commitments?				
d) Generate solid waste in excess of state or local standards, or in excess of the capacity of local infrastructure, or otherwise impair the attainment of solid waste reduction goals?				
e) Comply with federal, state, and local management and reduction statutes and regulations related to solid waste?				\boxtimes

Environmental Setting

The following discussion qualitatively analyzes potential impacts on local utility providers.

Potable Water

The EBMUD supplies water services to the City. Ninety percent of EBMUD's potable water comes from the 577-square mile watershed of the Mokelumne River on the western slope of the Sierra Nevada.³³

Wastewater

The City is responsible for maintaining the City-owned sewer mains and lower sewer laterals. The City has updated its Sewer System Management Plan ("SSMP") to meet the requirements established by the State Water Resources Control Board Order 2006-0003, statewide General Discharge Requirements of Sanitary Sewer Systems. The goal of the SSMP is to minimize the frequency and severity of sanitary sewer overflows. The SSMP covers the management, planning, design, operation and maintenance of the City's sanitary sewer system. The update of the SSMP was completed in May 2019.

Solid Waste

Solid waste collection services are provided by the City's public works department. Solid waste generated by the project would be transferred to the Transfer Station or Berkeley Recycling Center, both operated by the City's public work department.³⁴

Natural Gas and Electricity Services

Electric and gas services within the City are provided by PG&E. No new generation peak capacity is necessary to meet the capacity requirements of new construction.

Regulatory Setting

State

Assembly Bill 939

Assembly Bill 939 ("AB 939") relates to solid waste diversion requirements for the State of California. In 1995, all jurisdictions in California were required by AB 939 to divert 25 percent of waste generation from landfill. By the year 2000, all California Jurisdictions were required to divert 50 percent of waste generation from landfills.

Solid Waste Disposal Measurement System Act

The Solid Waste Disposal Measurement System Act ("SB 1016") was passed in 2008 and required the AB 939 50 percent diversion requirement to be calculated in a per capita disposal rate equivalent.

Local

Berkeley General Plan

The following policies and actions outlined in the Environmental Management element of the General Plan, have been adopted for avoiding or mitigating wildfire impacts resulting from project development within the City:

Policy EM-24 Protect and improve water quality by improving the citywide sewer system.

³³ East Bay Municipal Utility District. 2019. *About your water*. Available: https://www.ebmud.com/water/about-your-water/. Accessed March 2021.

³⁴ City of Berkeley. Public Works. Available: https://www.cityofberkeley.info/pw/. Accessed March 2021.

Action EM-24D Identify alternative funding sources for essential infrastructure improvements

such as grants, public-private partnerships, and special benefit districts.

Policy EM-25 Protect local groundwater by promoting enforcement of state water quality

laws that ensure non-degradation and beneficial use of groundwater.

Berkeley Municipal Code

After a review of the Berkeley Municipal Code, the following policy was determined to apply to the project:

Section 17.06.100.

Permits. Stormwater, surface water, roof runoff, groundwater or subsurface drainage which at the time of adoption of this ordinance codified in this chapter drains into a sanitary sewer, may continue to so drain if a special temporary permit has been obtained from the Director of Public Works. Permits will not be automatically issued and may be issued only when, in the opinion of the Director of Public Works, the denial of a permit would result in extreme hardship, in hazard to property, or in similar conditions. Such permit shall be revocable at any time. In the event of revocation, the permittee shall comply with Section 17.06.020 within one hundred eighty days of personal service or mailing of such revocation. (Ord. 5030-NS § 9, 1978).

Impact Discussion

a) Require or result in the relocation or construction of new or expanded water, wastewater treatment or storm water drainage, electric power, natural gas, or telecommunications facilities, the construction or relocation of which could cause significant environmental effects?

Less Than Significant. The City's water and sewer utilities system currently serves the project site. The project would require the relocation of an existing fire hydrant and lighting feature on Addison Street. Beyond this improvement, the existing utilities and service systems would support the project and growth evaluated by the General Plan. The project would coordinate with utility providers serving the project area to ensure there will be no disruption to utility services. Therefore, this impact would be less than significant and no mitigation is required.

b) Have sufficient water supplies available to serve the project and reasonably foreseeable future development during normal, dry and multiple dry years?

No Impact. The City's water and sewer utilities system currently services the project site. The project would not require the use of potable water and would not require additional resources or entitlements to serve the project. Therefore, there would be no impact, and no mitigation is required.

c) Result in a determination by the wastewater treatment provider which serves or may serve the project that it has adequate capacity to serve the project's projected demand in addition to the provider's existing commitments?

No Impact. As stated above, the City's water and sewer utilities system has available capacity to serve the project. The project would improve safety features of existing crossings and is not anticipated to increase wastewater generation. As such, the project would not require the construction of new water or wastewater treatment facilities. Therefore, no impact would occur, and no mitigation is required.

d) Generate solid waste in excess of state or local standards, or in excess of the capacity of local infrastructure, or otherwise impair the attainment of solid waste reduction goals?

Less than Significant. Construction activities such as demolition, grading, and paving would generate construction debris and excavated materials on site. Where feasible, such material would be used on site or recycled to reduce impacts on local and regional landfills. Material that cannot feasibly be used on site or recycled would be off-hauled by trucks to the Transfer Station or Berkeley Recycling Center. Once operational, solid waste would not be generated by the project. Given this, the project would be served by a landfill with sufficient capacity to service the project during construction. There would be a less-than-significant impact, and no mitigation is required.

e) Comply with federal, state, and local management and reduction statutes and regulations related to solid waste?

No Impact. Construction activities such as demolition, grading, and paving would generate construction debris and excavated materials on site. Where feasible, such material would be used on site or recycled to reduce impacts on local and regional landfills. Once operational, the project would not generate solid waste. Therefore, the project would not result in a net increase of solid waste that would jeopardize the City's consistency with AB 939 or SB 1016. Given this, no impact would occur, and no mitigation is required.

4.20 Wildfire

	Significant Impact	Less than Significant with Mitigation	Less-than- Significant Impact	No Impact
If located in or near state responsibility areas or lands classified as very high fire hazard severity zones, would the project:				
a) Substantially impair an adopted emergency response plan or emergency evacuation plan?				
b) Due to slope, prevailing winds, and other factors, exacerbate wildfire risks, and thereby expose project occupants to pollutant concentrations from a wildfire or the uncontrolled spread of a wildfire?				\boxtimes
c) Require the installation or maintenance of associated infrastructure (such as roads, fuel breaks, emergency water sources, power lines or other utilities) that may exacerbate fire risk or that may result in temporary or ongoing impacts to the environment?				\boxtimes
d) Expose people or structures to significant risks, including downslope or downstream flooding or landslides, as a result of runoff, post-fire slope instability, or drainage change?				\boxtimes

Environmental Setting

The existing crossings are located in highly developed and urbanized areas adjacent to the I-880 freeway. The crossings are developed with existing railroad tracks and surrounded by industrial and commercial buildings. The California Department of Forestry and Fire Protection identifies fire hazards based on relevant factors such as fuels, terrain, and weather. There are no Fire Hazard Severity Zones ("FHSZ") within the urbanized areas of the City.³⁵ The project is not located within a Very High Fire Hazard Severity Zone.

Impact Discussion

a) Substantially impair an adopted emergency response plan or emergency evacuation plan?

No Impact. As discussed in Section 4.9, Hazards and Hazardous Materials, the project would not change the local roadway circulation pattern in a way that would physically interfere with local emergency response plans. Instead, the project would improve safety by restricting access to UPRR tracks, improving signage, accessibility improvements, and other safety features. As the project would not change roadways, local roadway circulation would remain at existing levels and would facilitate

³⁵ California Department of Forestry and Fire Protection. 2008. Berkeley-Very High Fire Hazard Severity Zones in LRA Map. Available: https://osfm.fire.ca.gov/media/5604/berkeley.pdf. Accessed March 2021.

implementation of emergency response plans and emergency evacuation plans. Therefore, no impact would occur, and no mitigation is required.

b) Due to slope, prevailing winds, and other factors, exacerbate wildfire risks, and thereby expose project occupants to pollutant concentrations from a wildfire or the uncontrolled spread of a wildfire?

No Impact. The project site and surrounding areas are relatively flat and developed with urban uses, which preclude factors such as slopes or strong winds exacerbating wildfire risks. Therefore, the project would have no impact due to wildfire, and no mitigation is required.

c) Require the installation or maintenance of associated infrastructure (such as roads, fuel breaks, emergency water sources, power lines or other utilities) that may exacerbate fire risk or that may result in temporary or ongoing impacts to the environment?

No Impact. The project site and surrounding areas are relatively flat and developed with urban uses. The project is located on existing developed sites and would not require the installation or maintenance of infrastructure that may exacerbate fire risk. Further, the existing crossings are not located within a FHSZ. Therefore, the project would have no impact due to wildfire, and no mitigation is required.

d) Expose people or structures to significant risks, including downslope or downstream flooding or landslides, as a result of runoff, post-fire slope instability, or drainage change?

No Impact. The project site and surrounding areas are relatively flat and developed with urban uses, which preclude factors such as slopes or strong winds exacerbating wildfire risks. Similarly, post fire impacts such as drainage changes and landslides would not occur as the existing crossings and their surroundings are highly urbanized, flat, and do not have any steep slopes or hillsides considered susceptible to landslides or flooding. The project is located on existing developed sites and would not require the installation or maintenance of infrastructure that may exacerbate fire risk. Further, the existing crossings are not located within a FHSZ. Therefore, the project would have no impact due to wildfire, and no mitigation is required.

4.21 Mandatory Findings of Significance

	Significant Impact	Less than Significant with Mitigation Incorporated	Less than Significant Impact	No Impact
Does the project:				
a) Have the potential to degrade quality of the environment, substantially reduce the habitat of a fish or wildlife species, cause a fish or wildlife population to drop below self-sustaining levels, threaten to eliminate a plant or animal community, substantially reduce the number or restrict the range of a rare or endangered plant or animal or eliminate important examples of the major periods of California history or prehistory?				
b) Have impacts that are individually limited, but cumulatively considerable? ("Cumulatively considerable" means that the incremental effects of a project are considerable when viewed in connection with the effects of past projects, the effects of other current projects, and the effects of probable future projects)?				
c) Have environmental effects which will cause substantial adverse effects on human beings, either directly or indirectly?				

a) Have the potential to degrade quality of the environment, substantially reduce the habitat of a fish or wildlife species, cause a fish or wildlife population to drop below self-sustaining levels, threaten to eliminate a plant or animal community, substantially reduce the number or restrict the range of a rare or endangered plant or animal or eliminate important examples of the major periods of California history or prehistory?

Less than Significant with Mitigation. As described in Section 4.4, Biological Resources, Section 4.5, Cultural Resources, and Section 4.18, Tribal Cultural Resources, the project includes mitigation measures to reduce potential impacts to wildlife and cultural resources. Implementation of mitigation measures described in this Initial Study would reduce all potentially significant impacts of the project to a less-than-significant level.

b) Have impacts that are individually limited, but cumulatively considerable? ("Cumulatively considerable" means that the incremental effects of a project are considerable when viewed in connection with the effects of past projects, the effects of other current projects, and the effects of probable future projects)?

Less than Significant with Mitigation. Cumulative impact analysis determines whether an individual project in combination with other approved or foreseeable projects would result in significant impacts. If cumulative impacts could occur, cumulative analysis asks whether the project's contribution to the significant cumulative impact would be cumulatively considerable.

The analysis of cumulative impacts for each environmental factor can employ one of two methods to establish the effects of other past, current, and probable future projects. A lead agency may select a list of projects, including those outside the control of the agency, or alternatively, a summary of projections. These projections may be from an adopted general plan or related planning document, or from a prior environmental document that has been adopted or certified, and these documents may describe or evaluate the regional or area-wide conditions contributing to the cumulative impact.

The project will improve safety at existing railroad crossings, including the installation of new fencing, removal of outdated or non-functioning crossing control equipment, fencing, signage, pavement, and other materials, and construction of gates, curb, and gutter. Additionally, operations of the improved railroad crossings will function similar to the existing conditions (i.e., no change in roadway traffic volumes, or number/frequency of trains).

Therefore, mitigation measures outlined within this Initial Study shall be implemented to reduce project-level impacts to a less-than-significant level. As such, the project would not result in any significant impacts that would substantially combine with impacts of other current or probable future projects. Therefore, the project would not considerably contribute to significant cumulative impacts.

c) Have environmental effects which will cause substantial adverse effects on human beings, either directly or indirectly?

Less than Significant with Mitigation. As previously discussed throughout this Initial Study, the project would not result in significant environmental impacts on human beings with implementation of mitigation measures. Mitigation measures are identified in this Initial Study to reduce potential significant impacts related to air quality, biological resources, cultural resources, geology and soils, hazards and hazardous materials, and tribal cultural resources which could otherwise effect humans. Implementation of these mitigation measures would ensure that the project would not result in impacts that would cause significant impacts on human beings, either directly or indirectly.

Attachment A - Basis of Design

