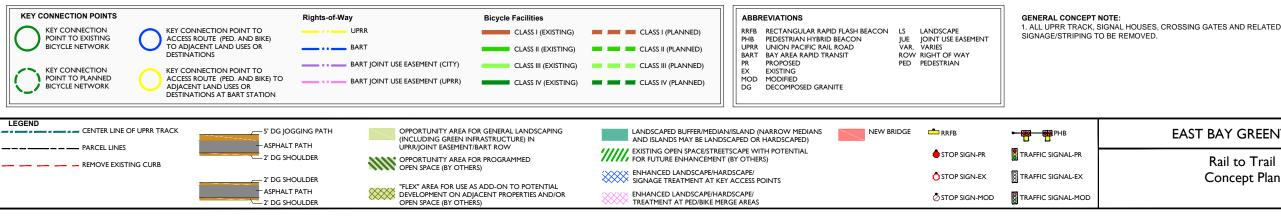
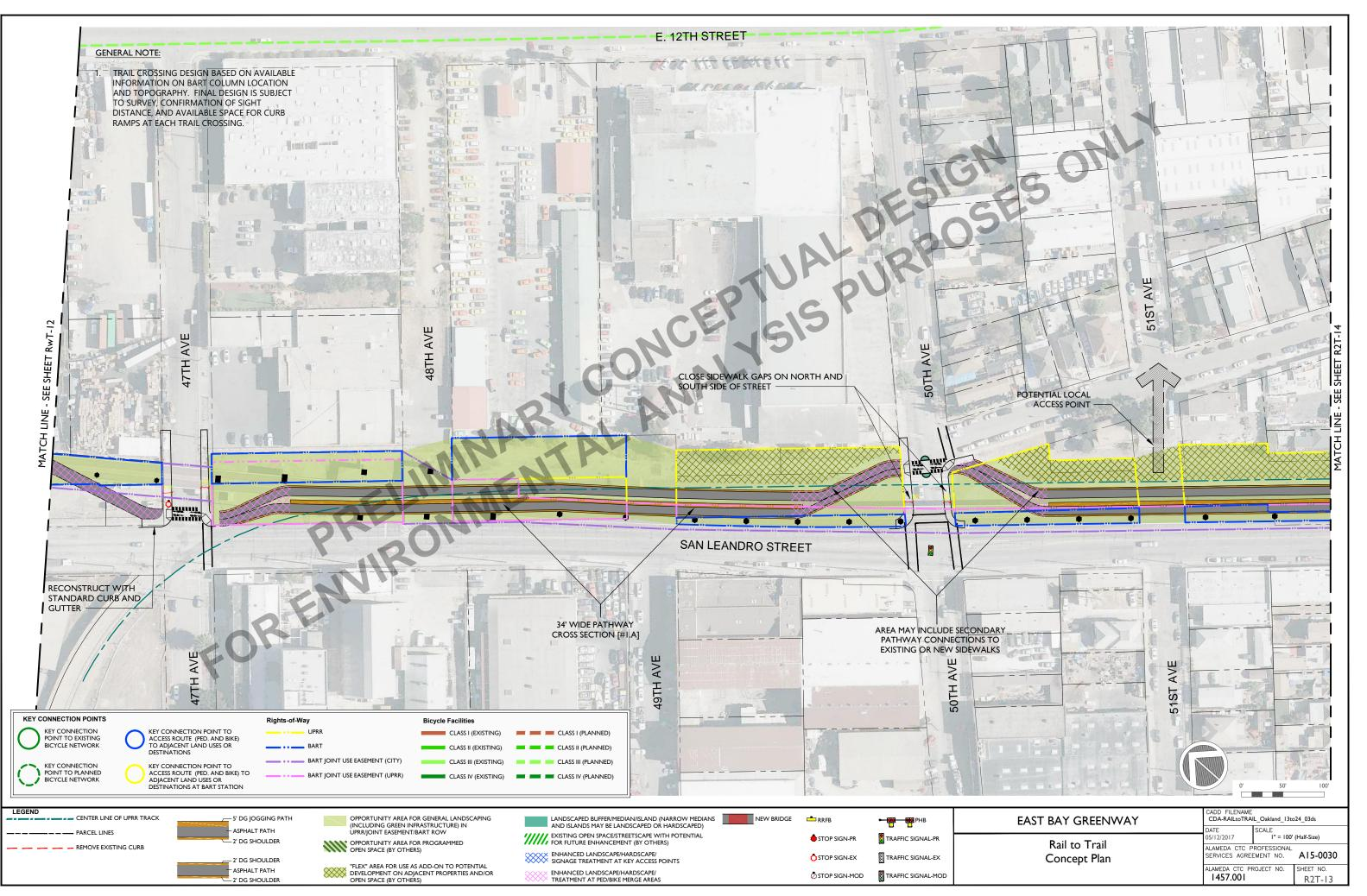
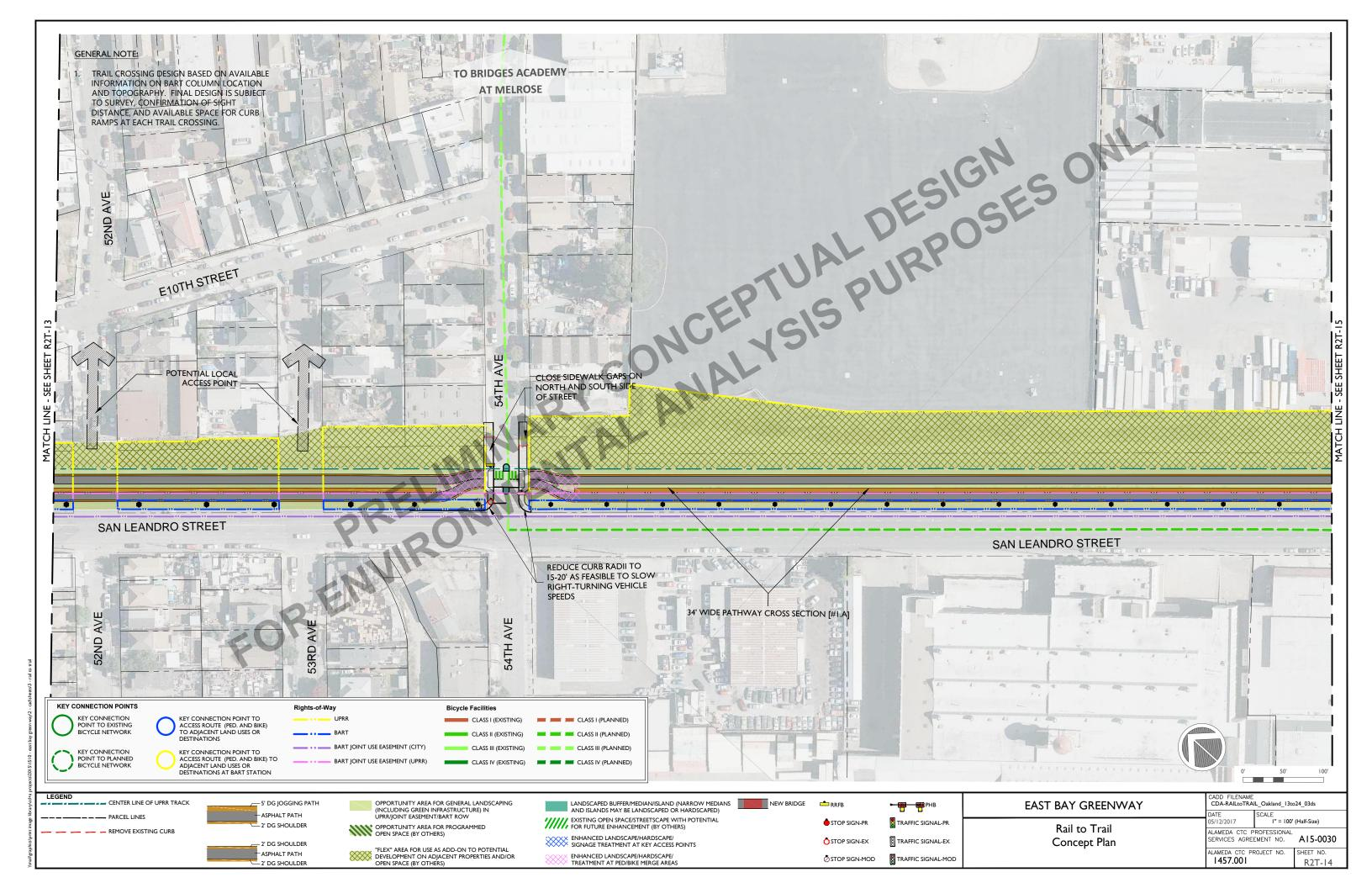
EAST BAY GREENWAY Rail to Trail For Sheets I-12, refer to Rail with Trail Sheets RwT-01 to RwT-12

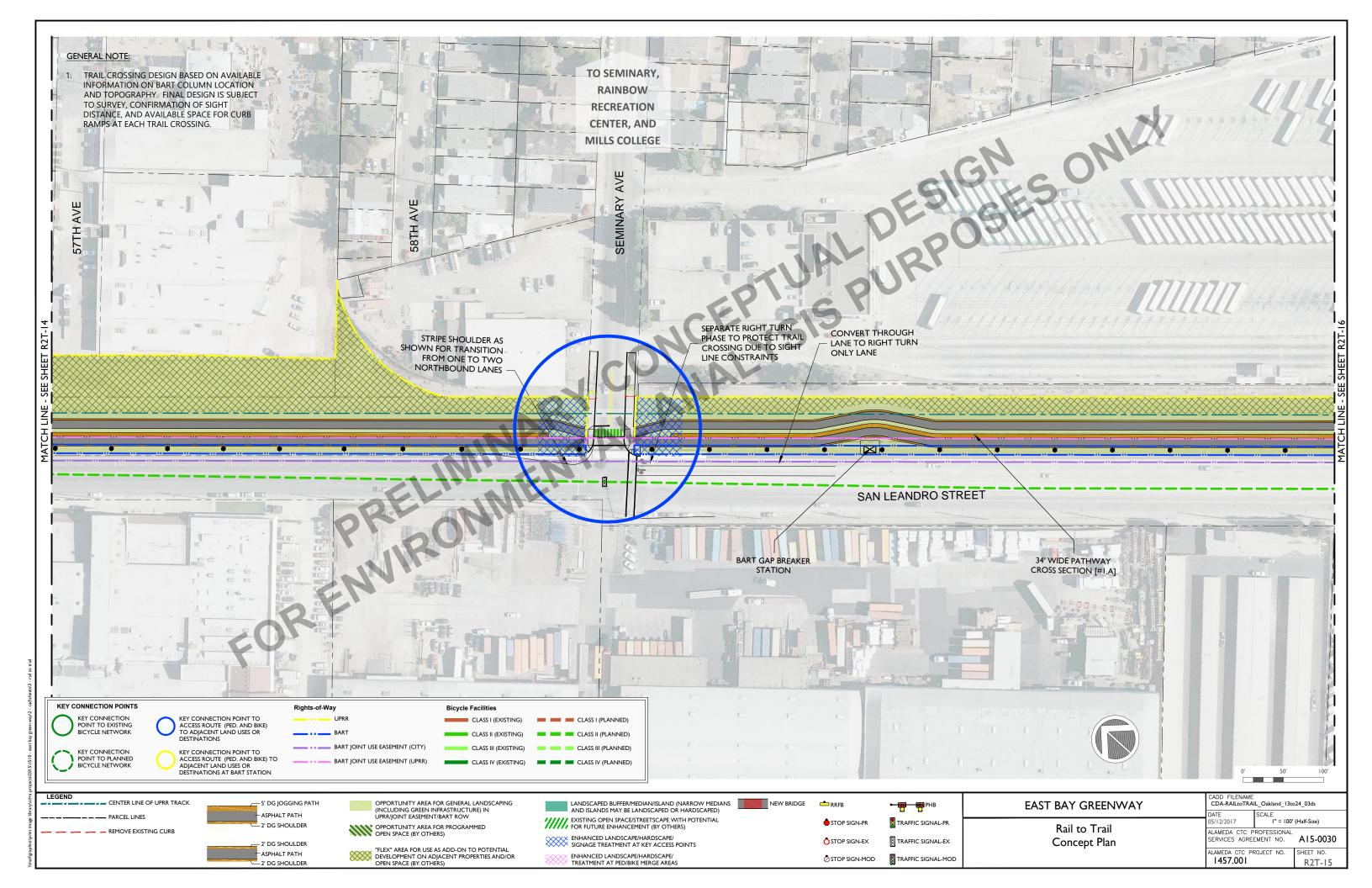


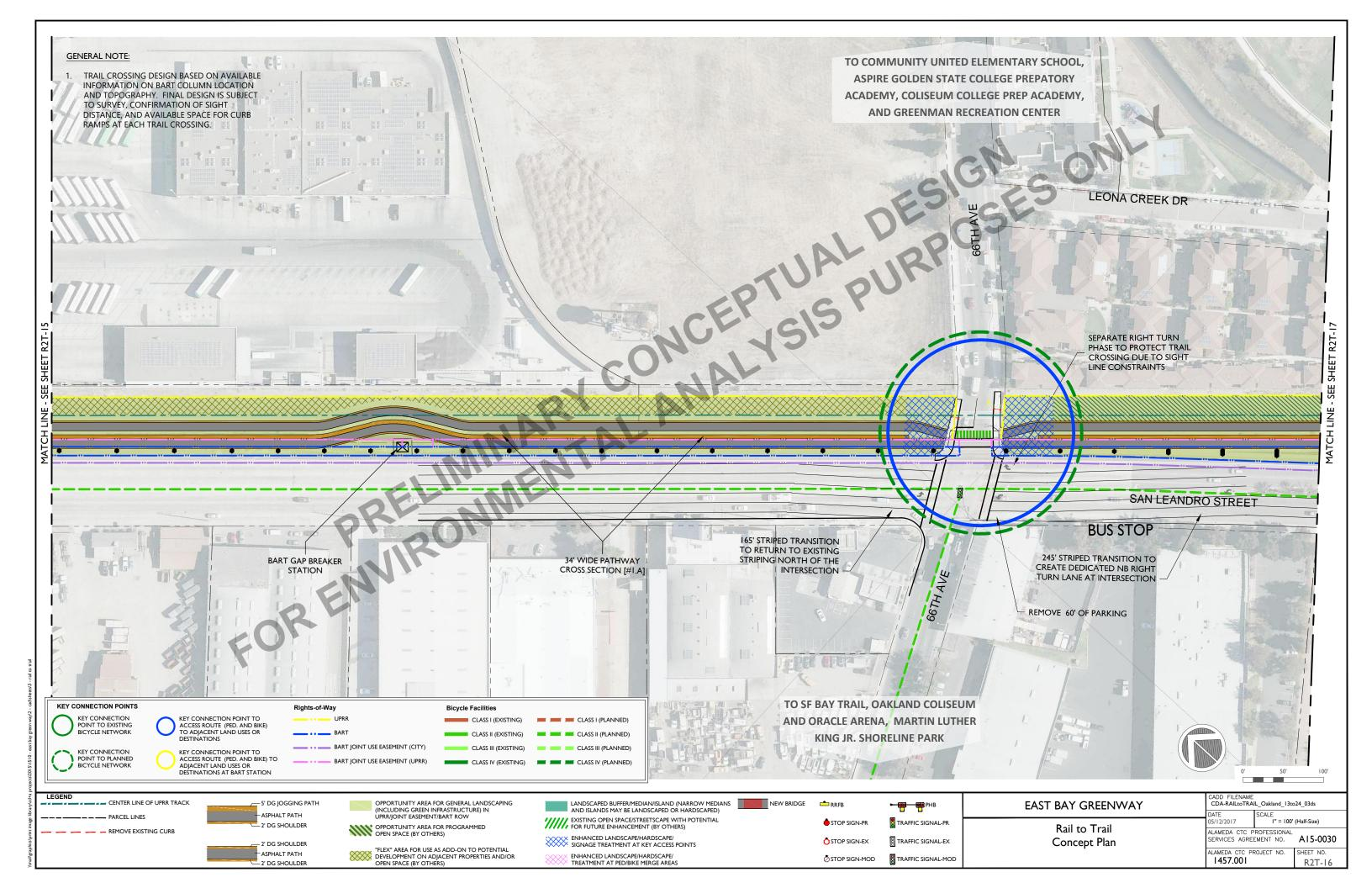


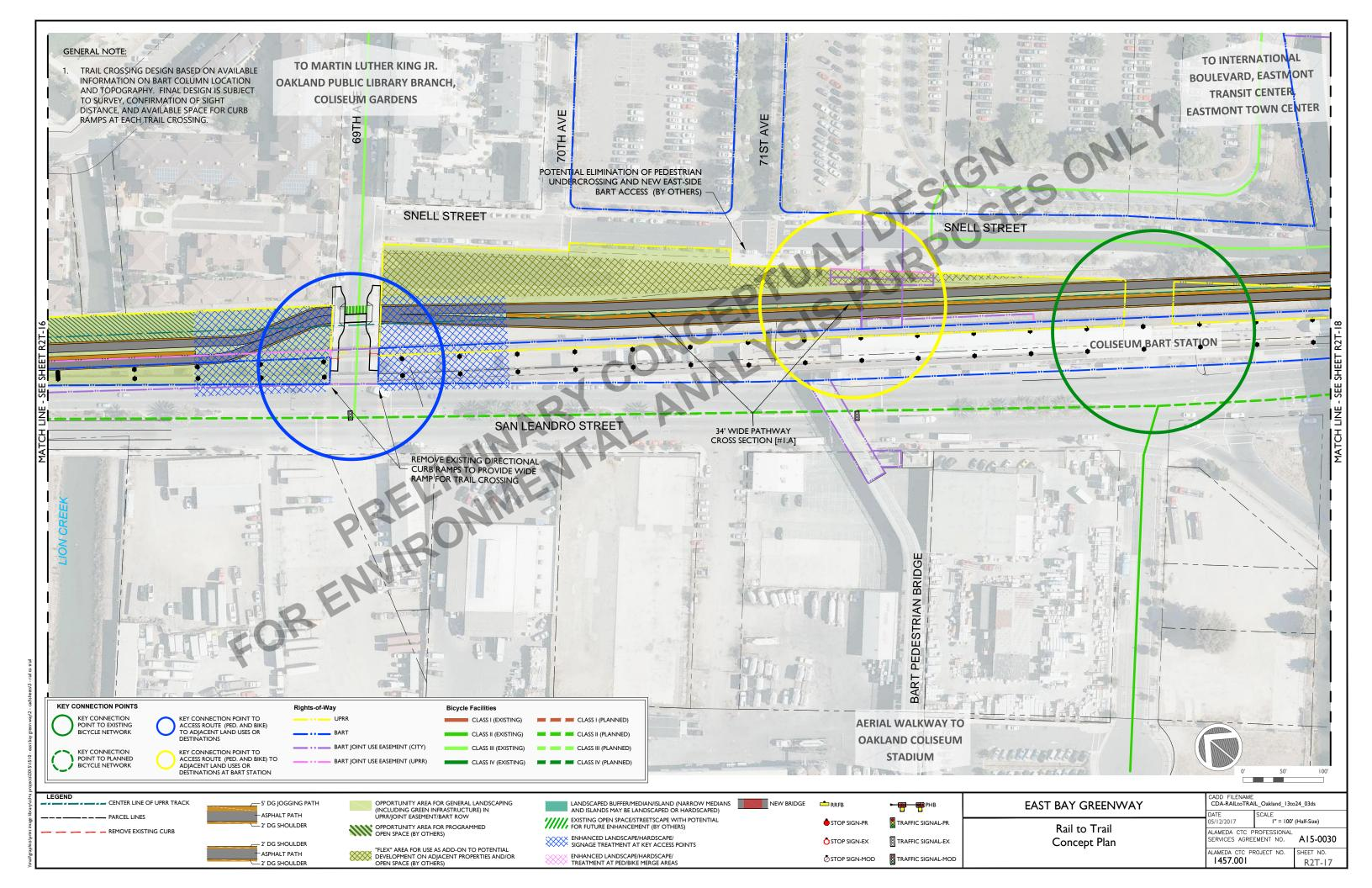
100 CADD FILENAME CDA EBGW Title-RAILtoTRAIL EAST BAY GREENWAY SCALE 05/12/2017 I" = 100' (Half-Size) Rail to Trail ALAMEDA CTC PROFESSIONAL SERVICES AGREEMENT NO. AI5-0030 Concept Plan LAMEDA CTC PROJECT NO. SHEET NO. 1457.001

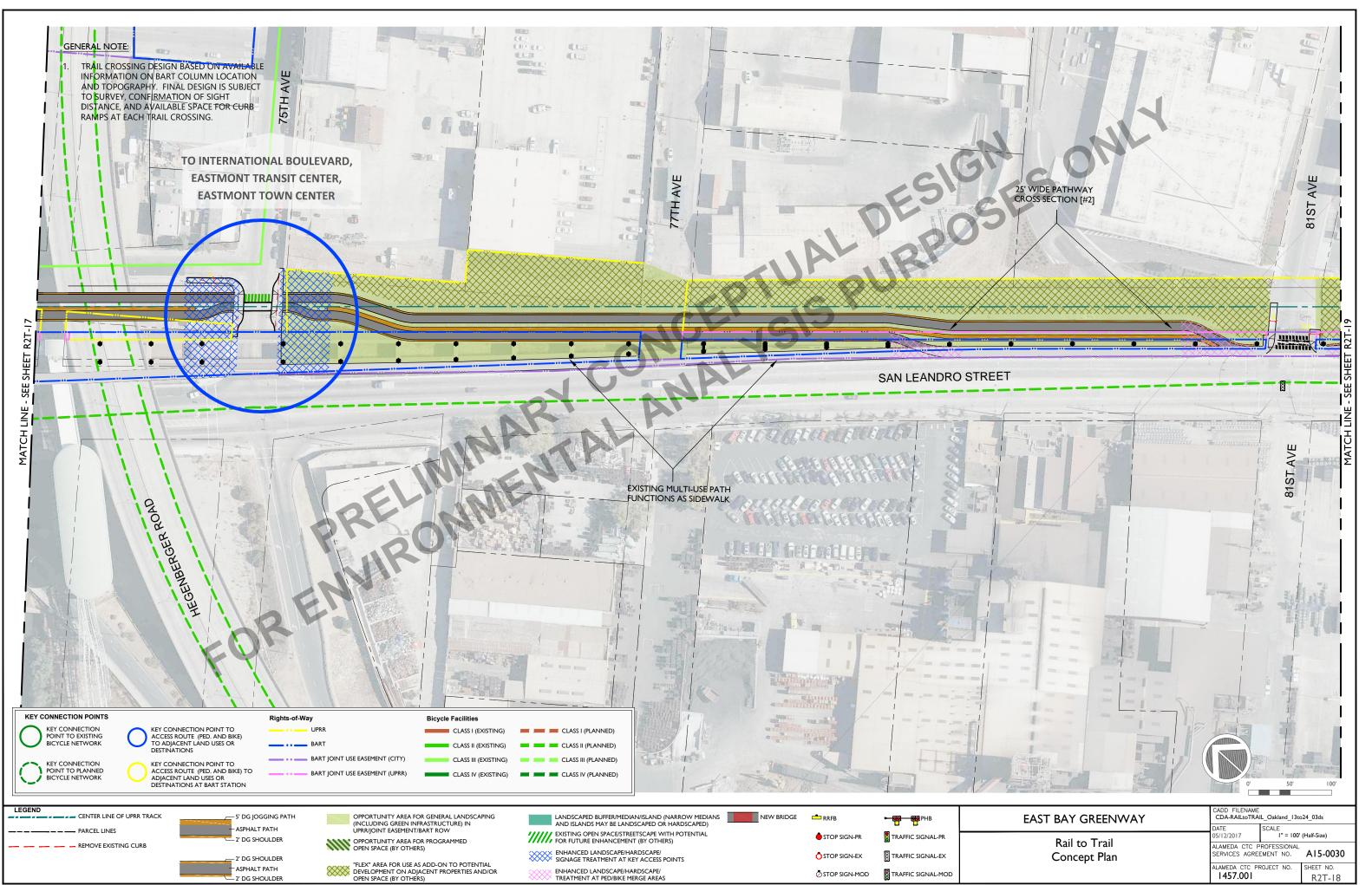


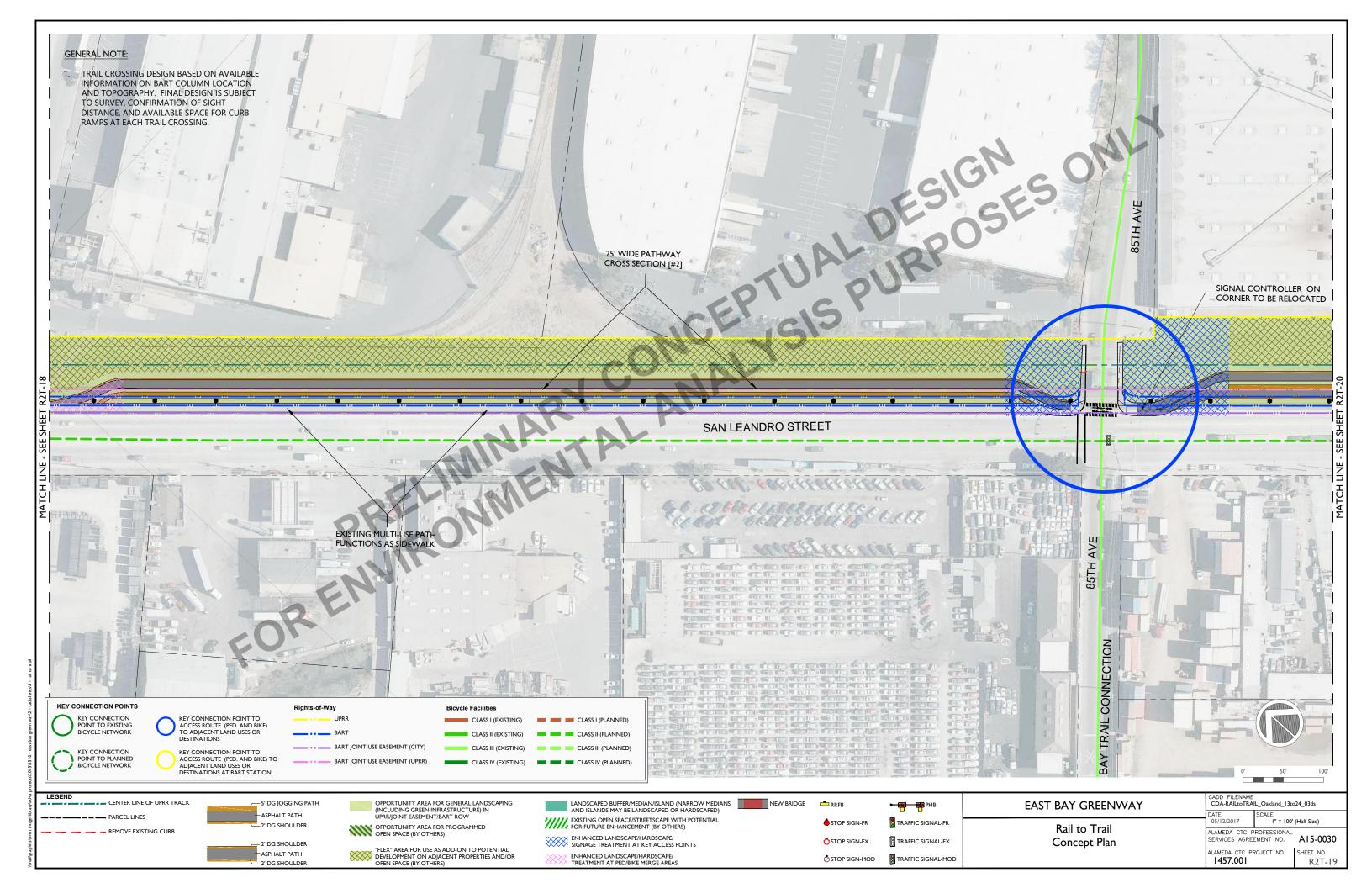


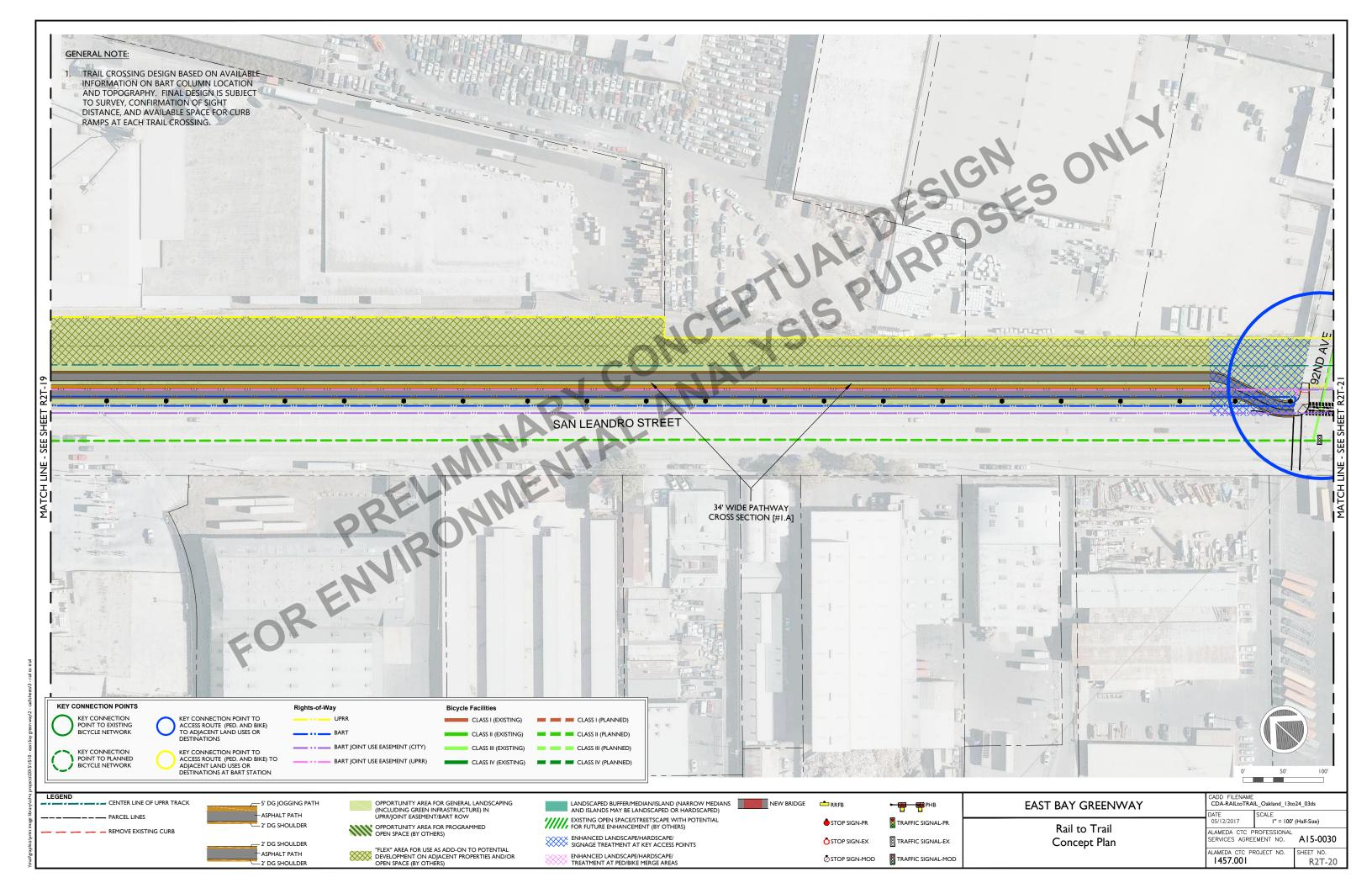


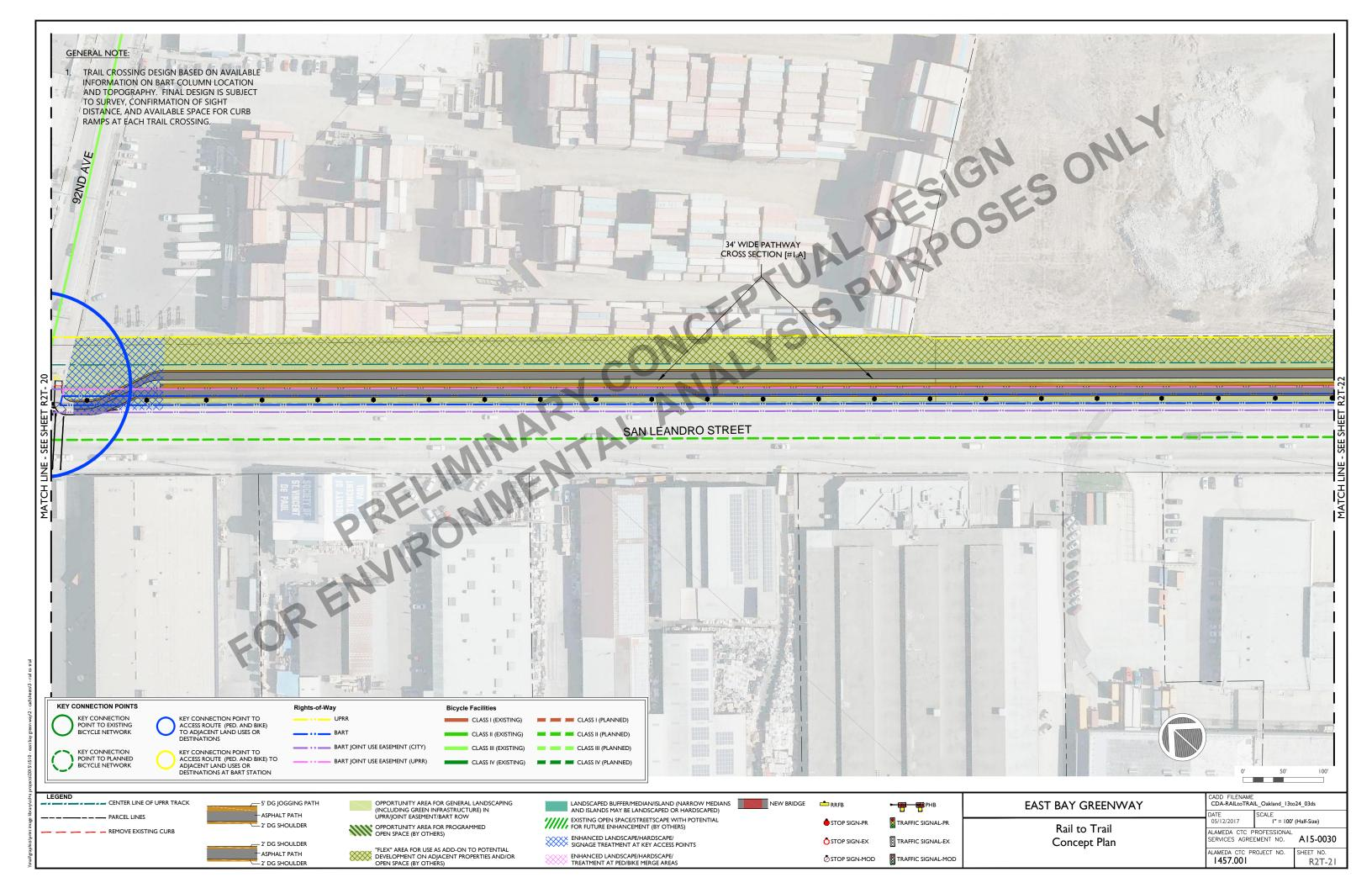


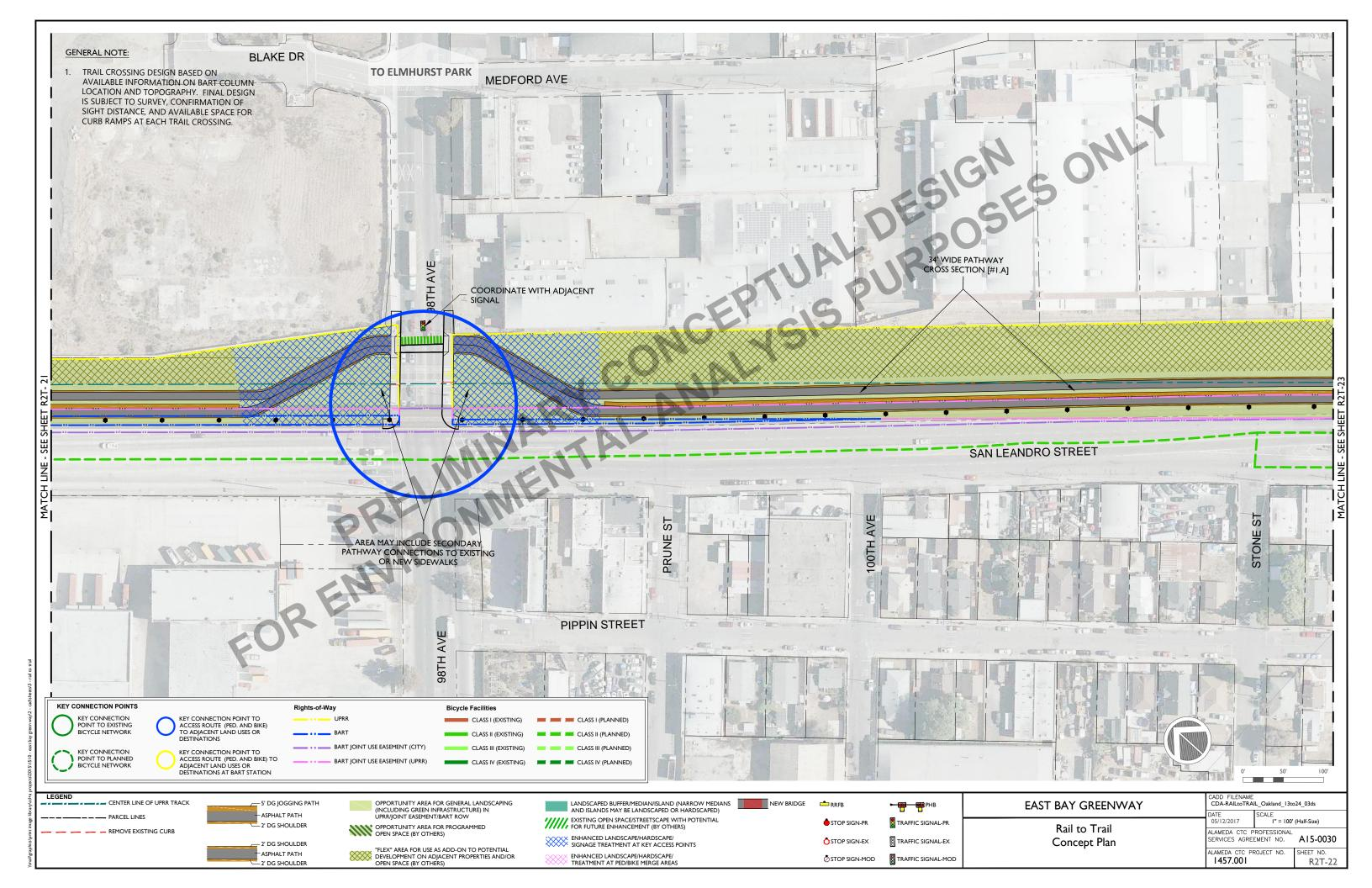


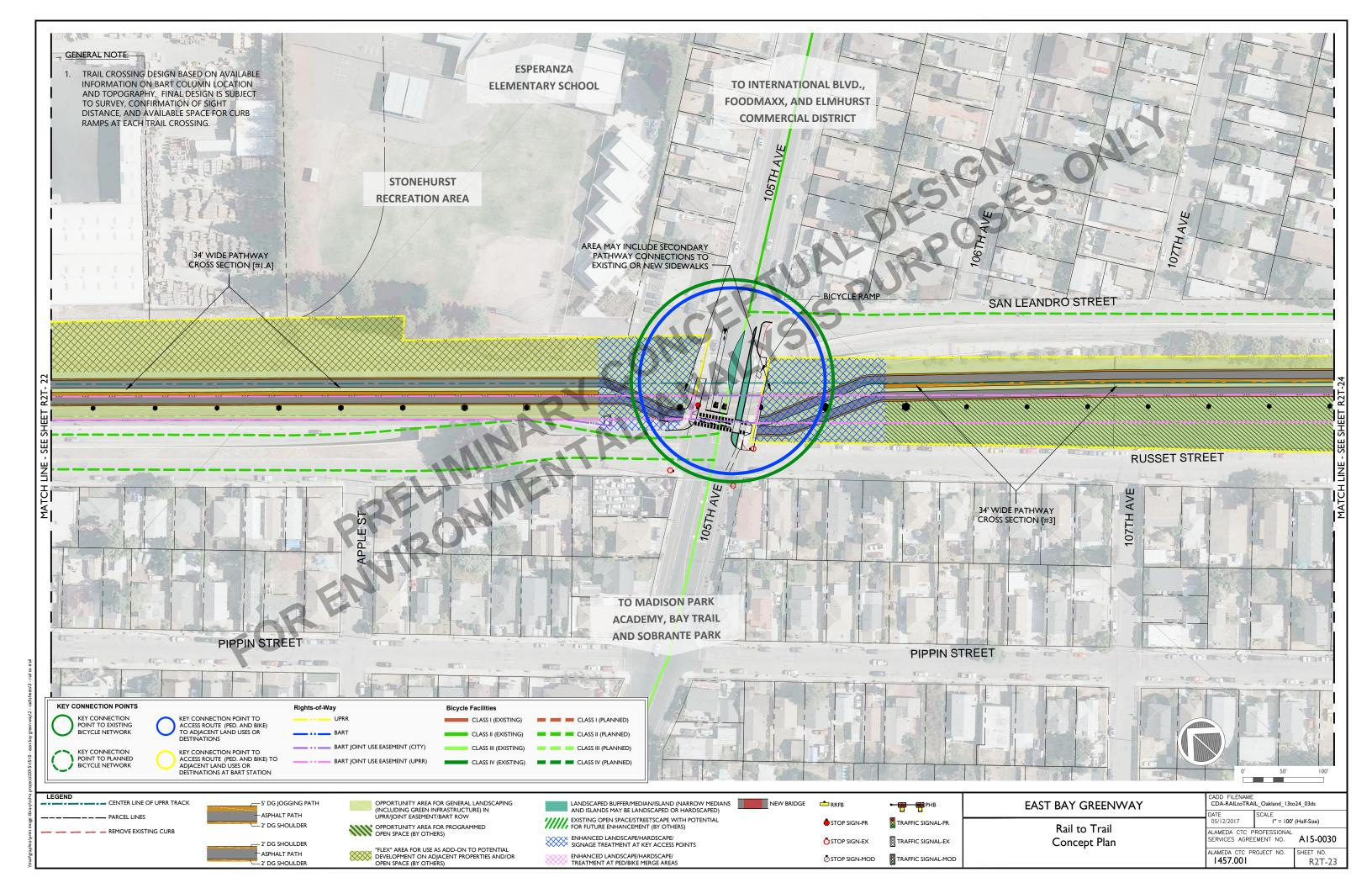


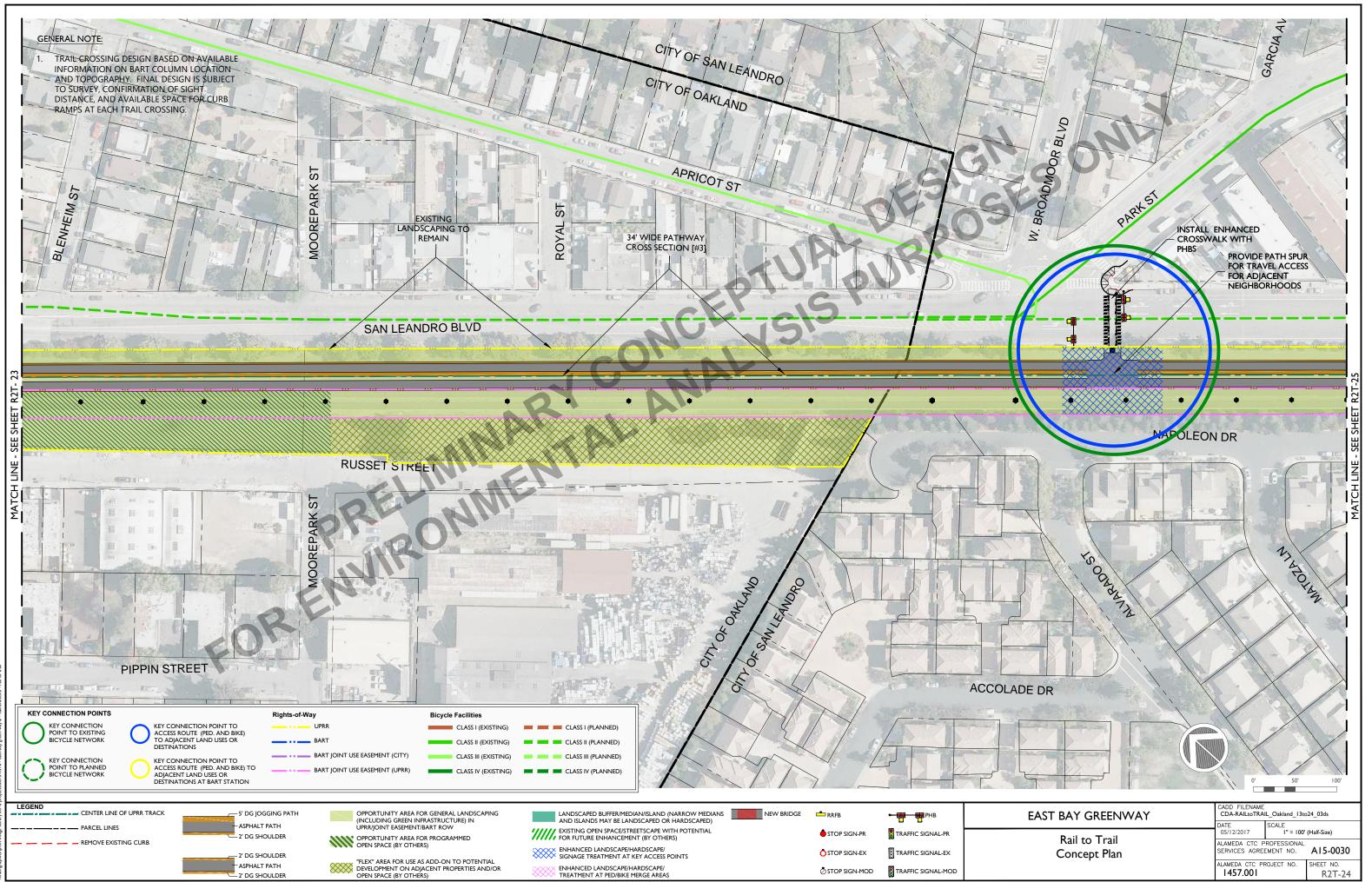


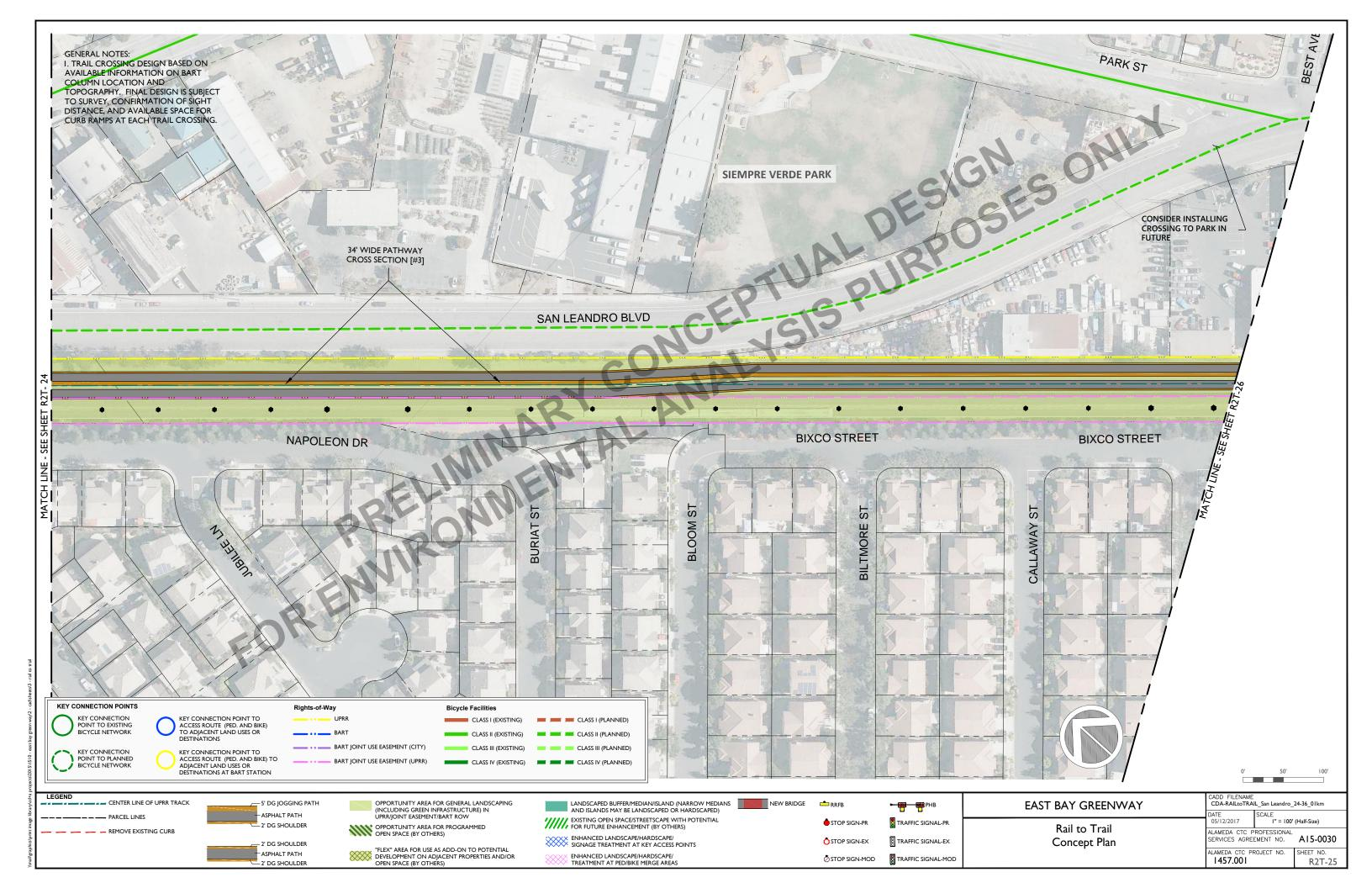


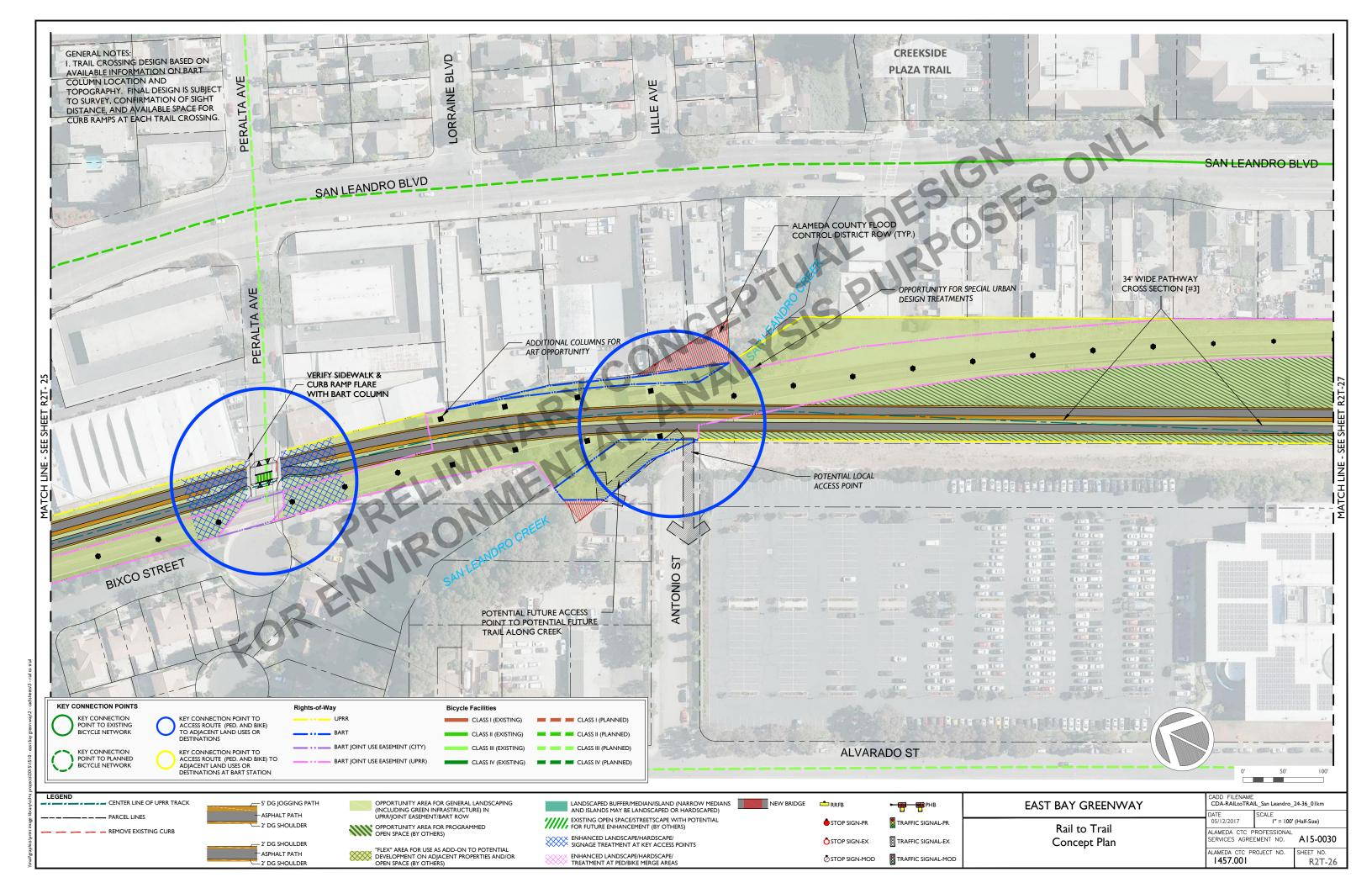


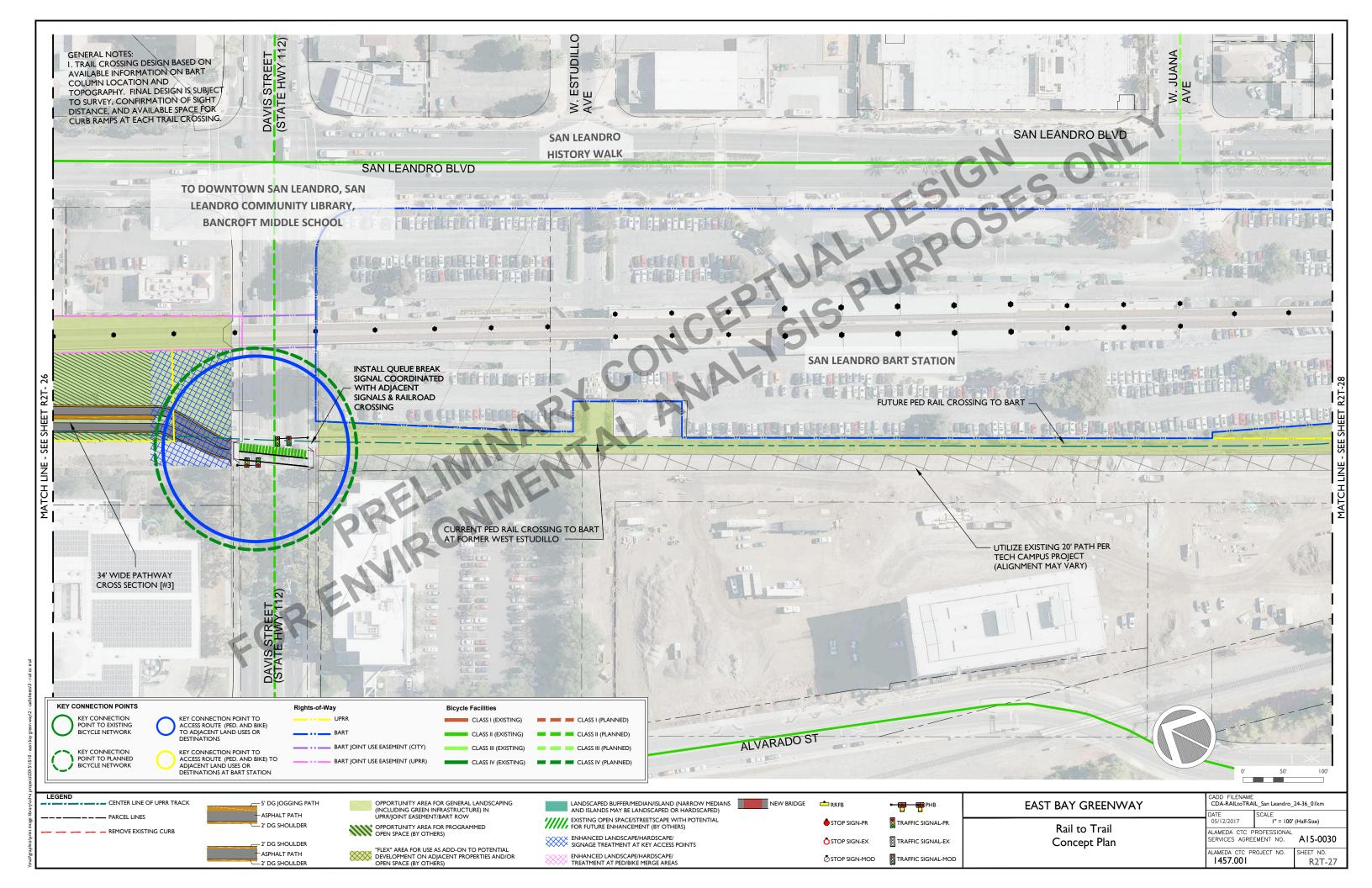


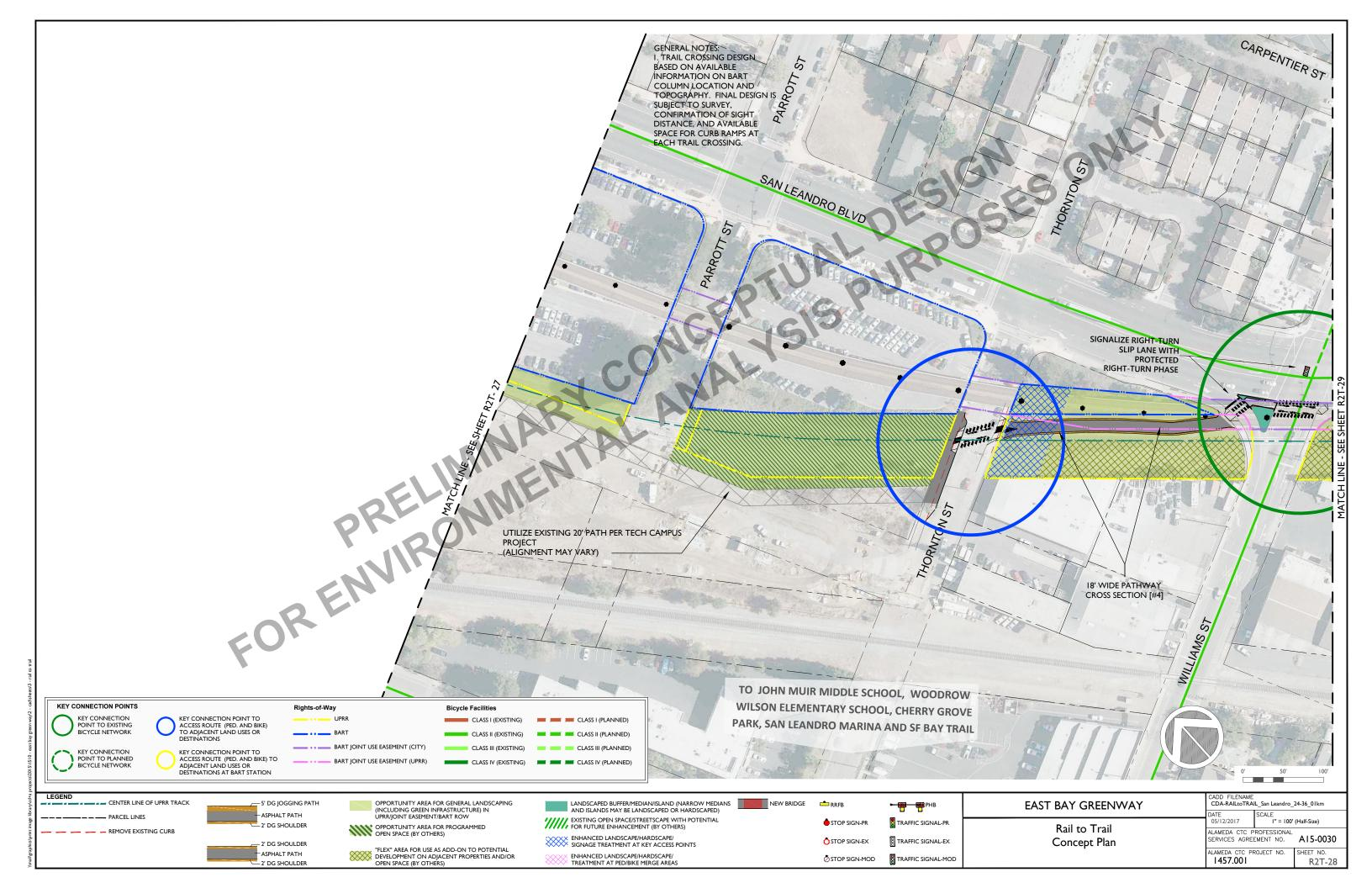


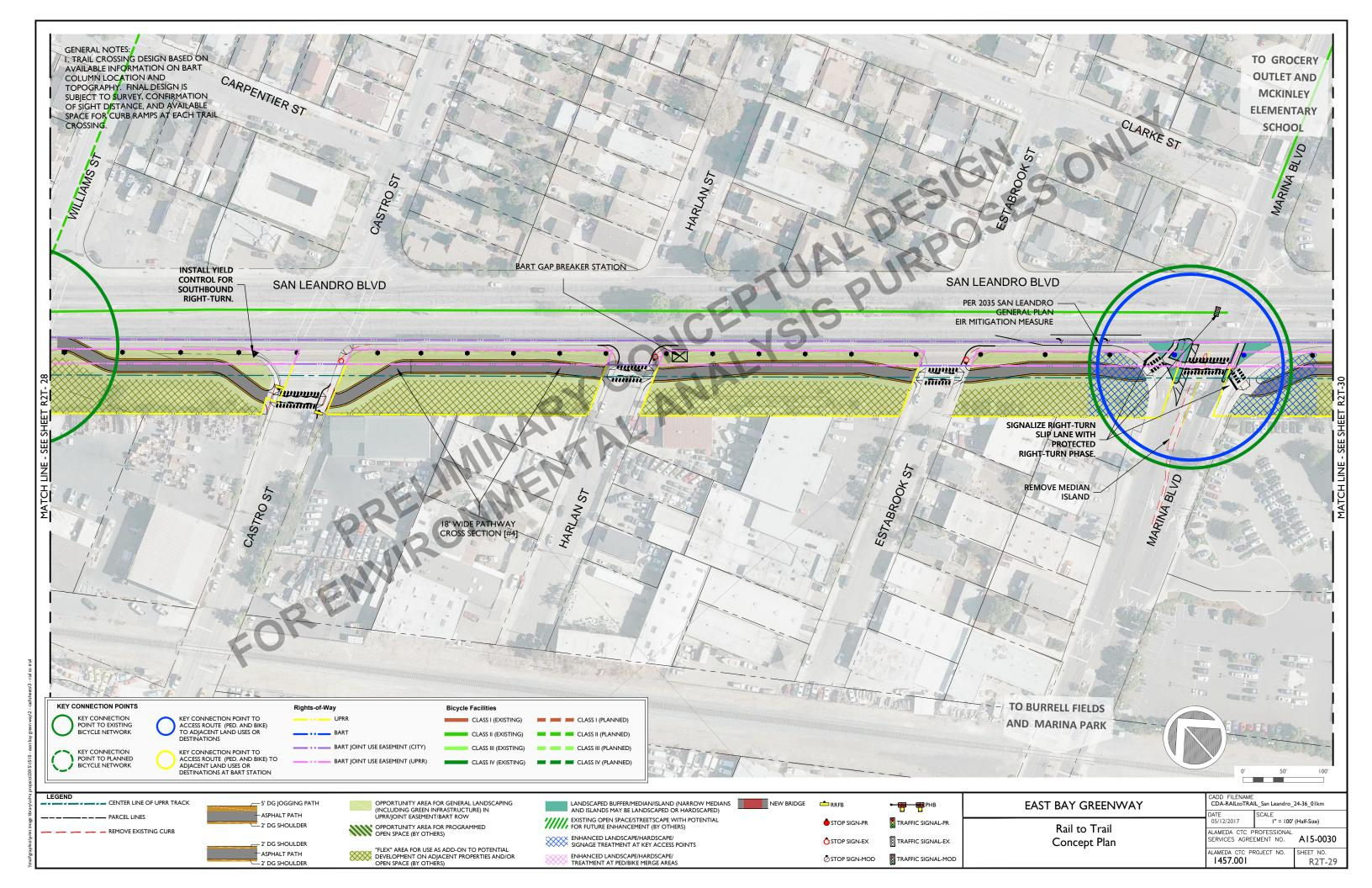


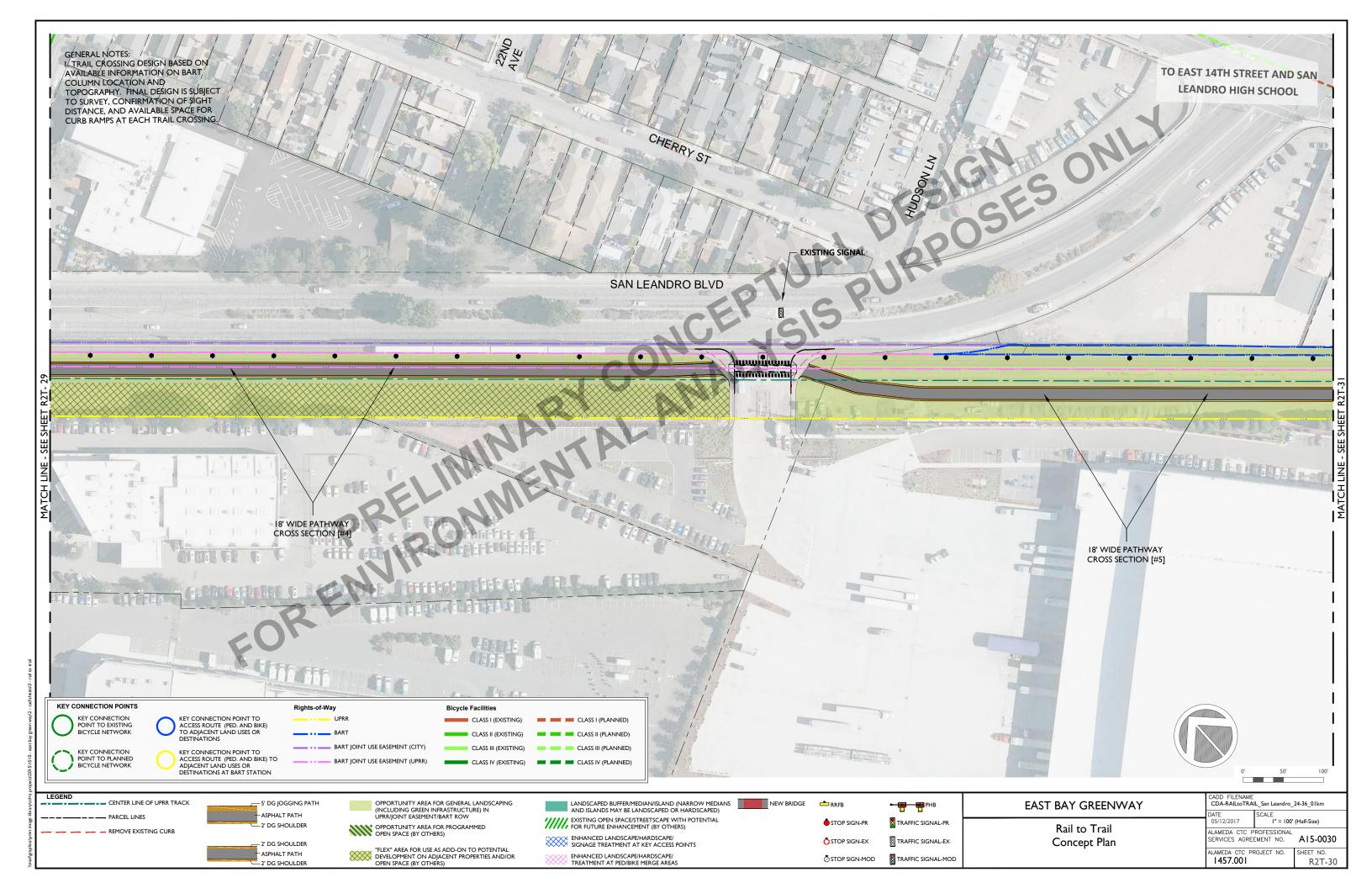


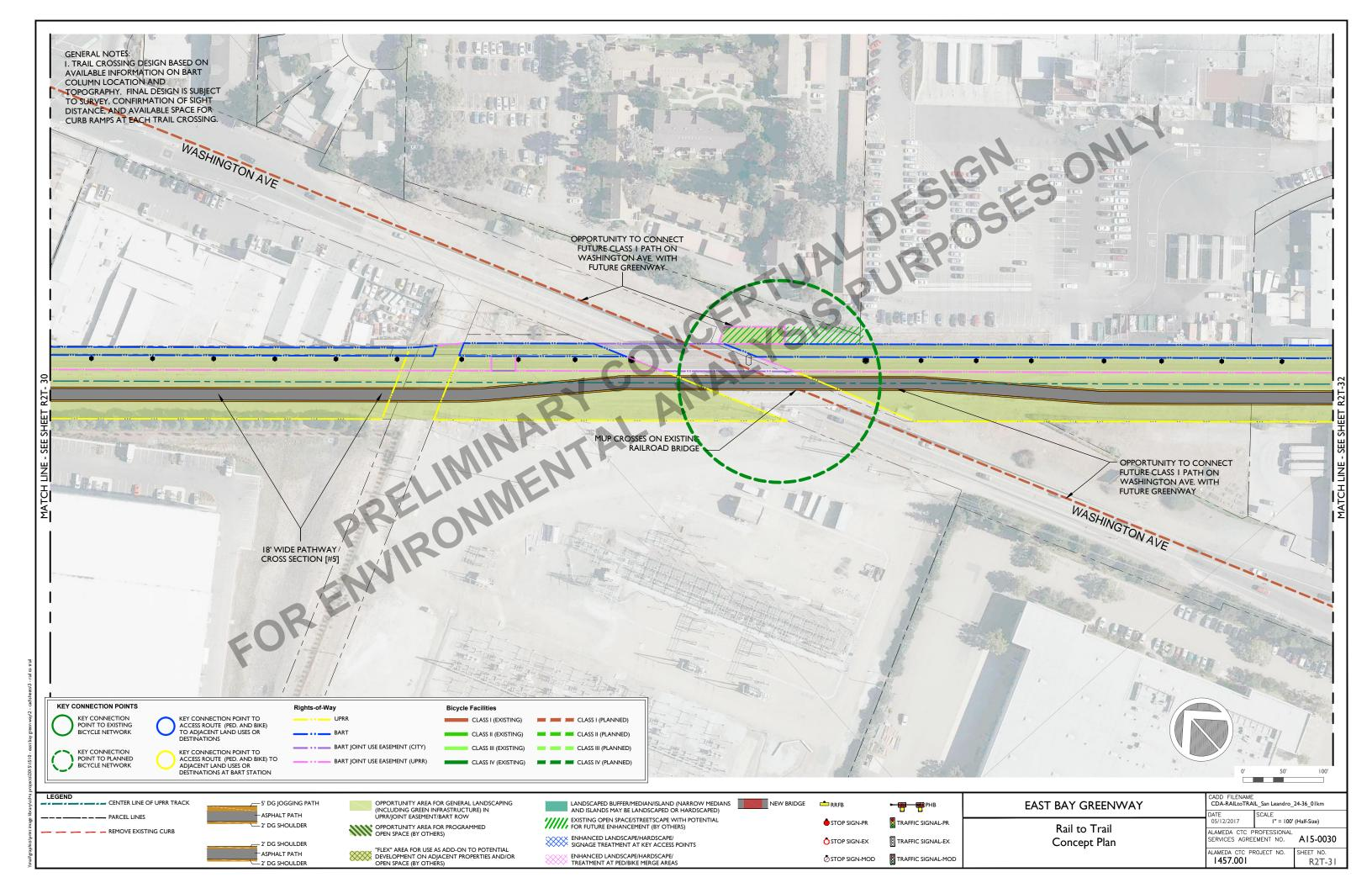


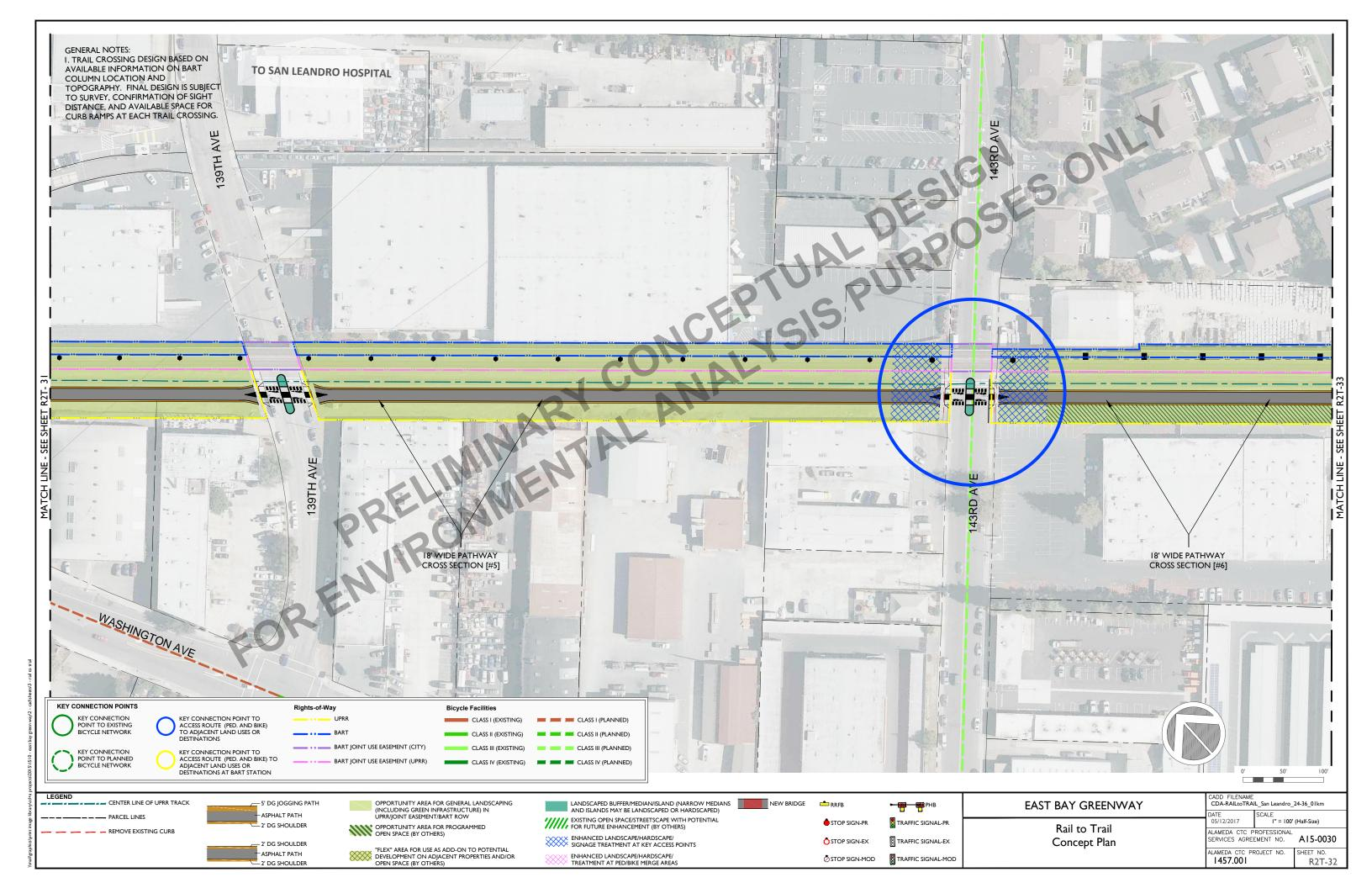


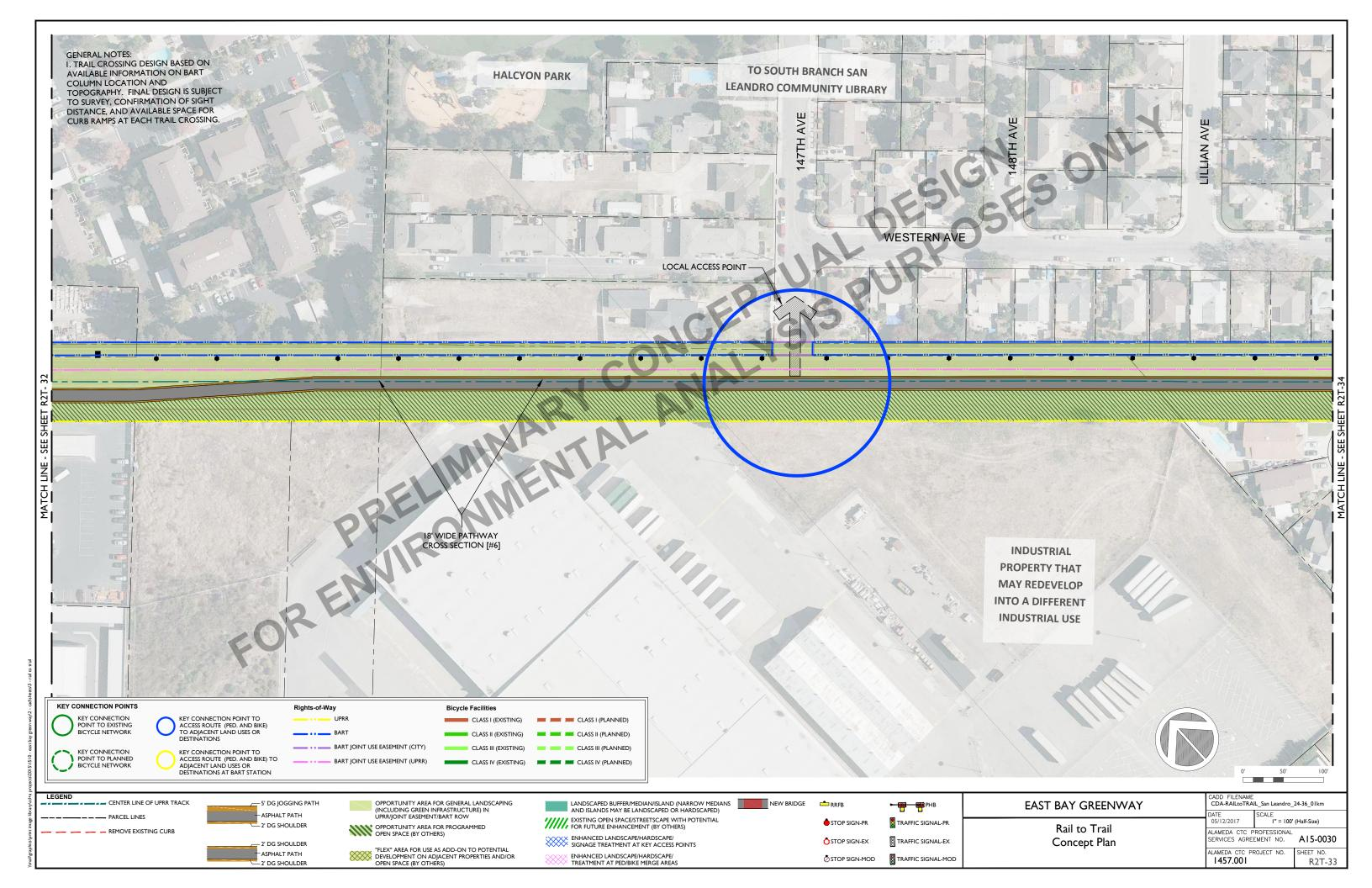


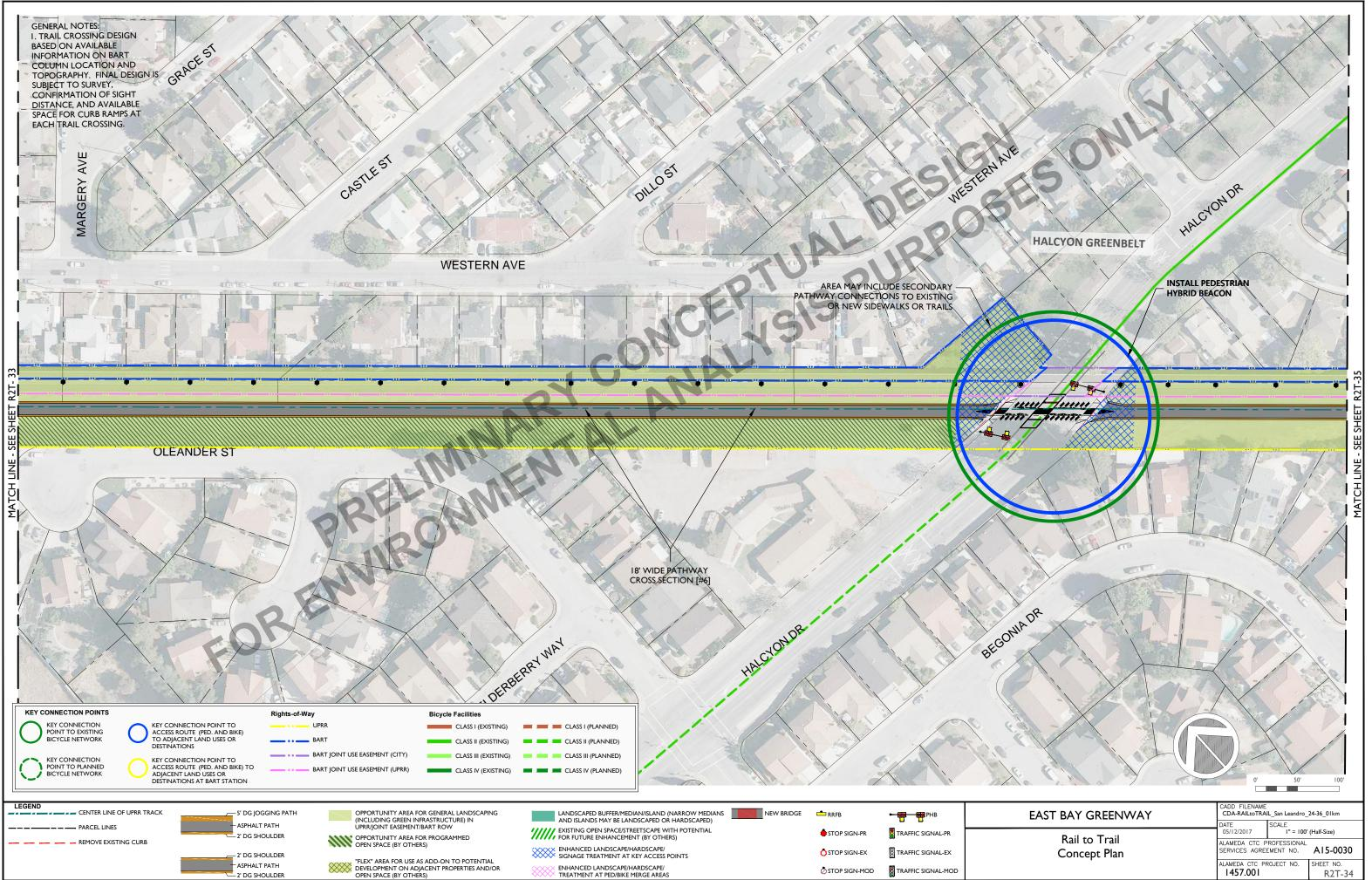


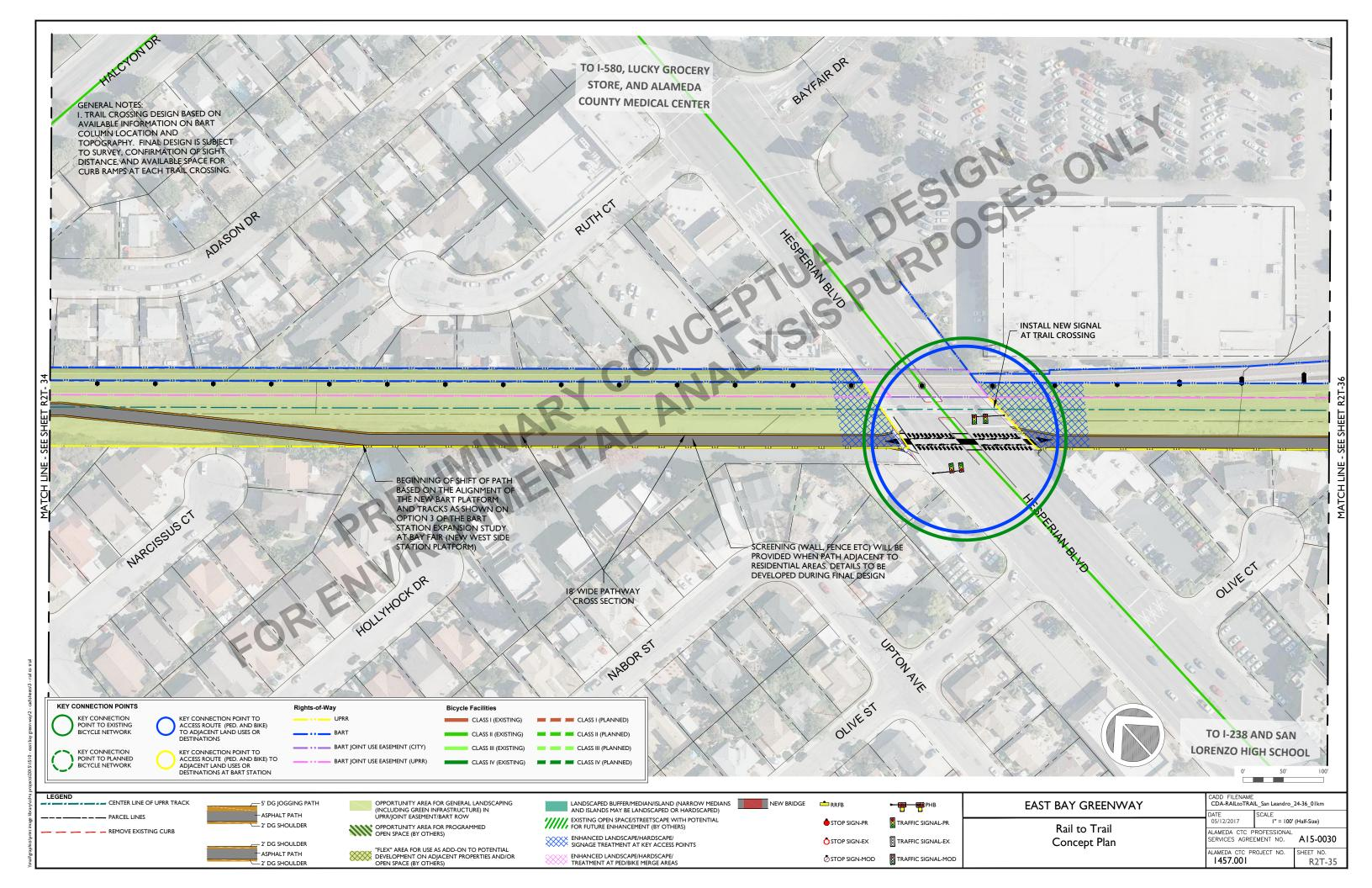


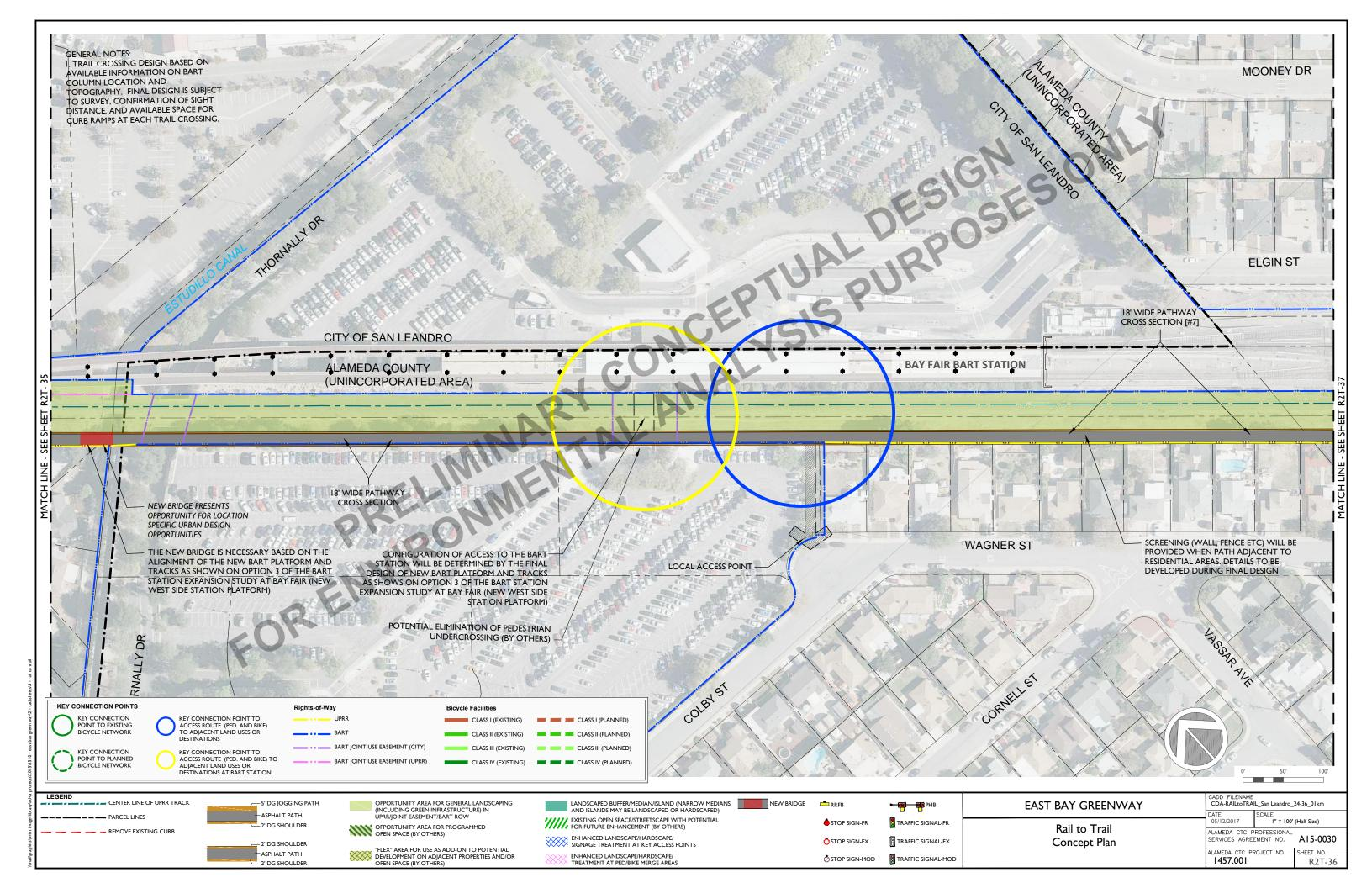


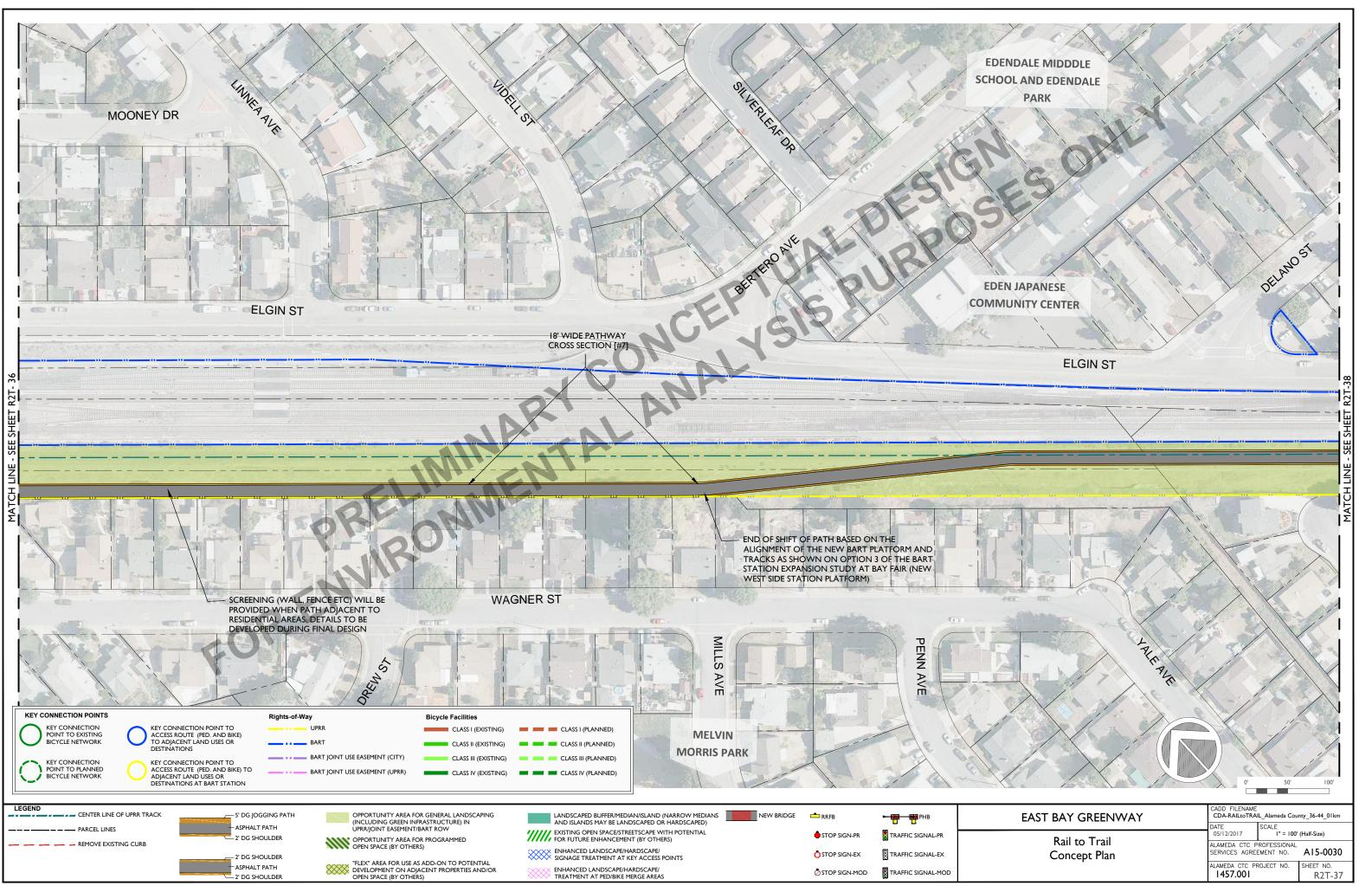


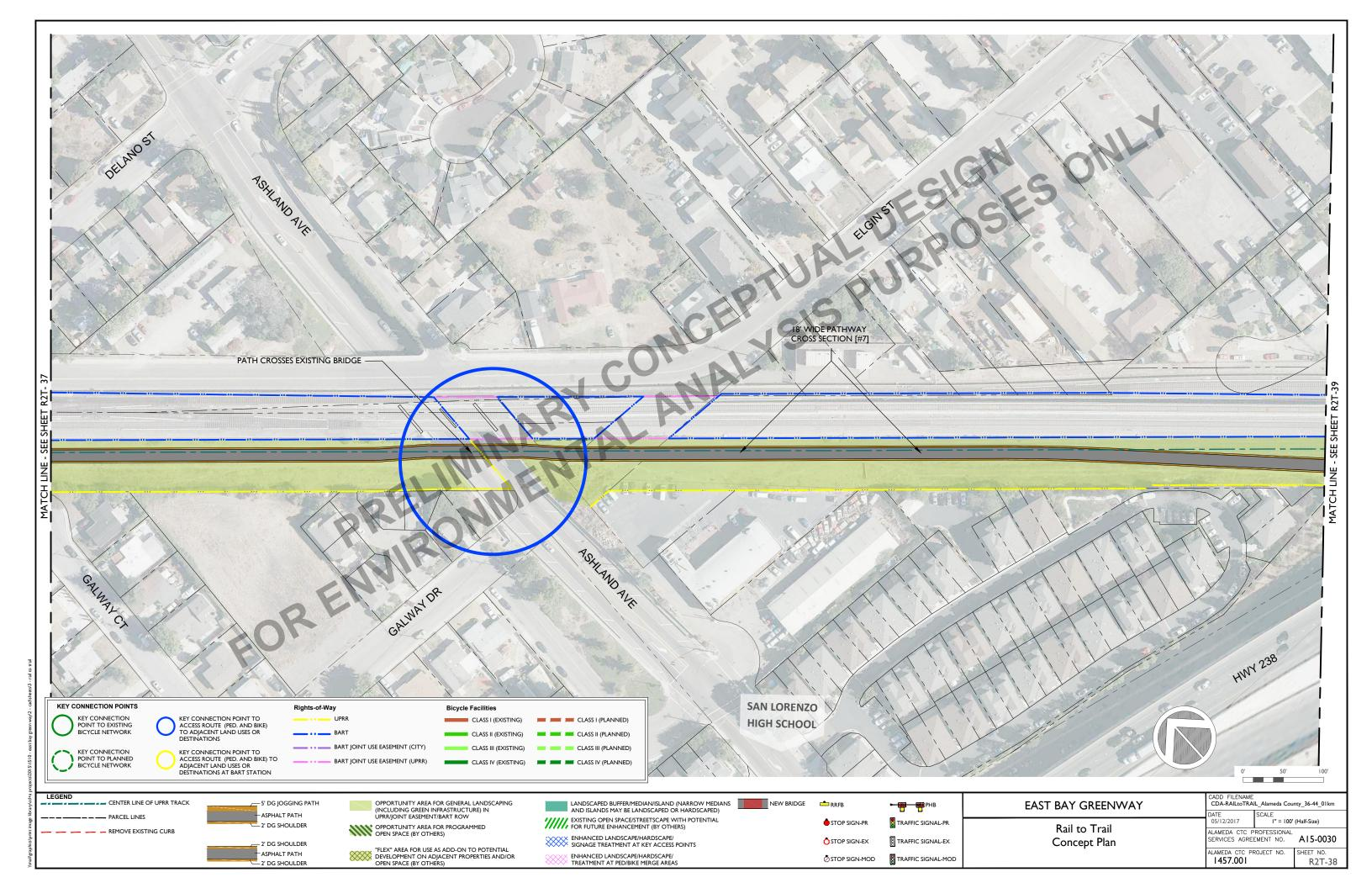


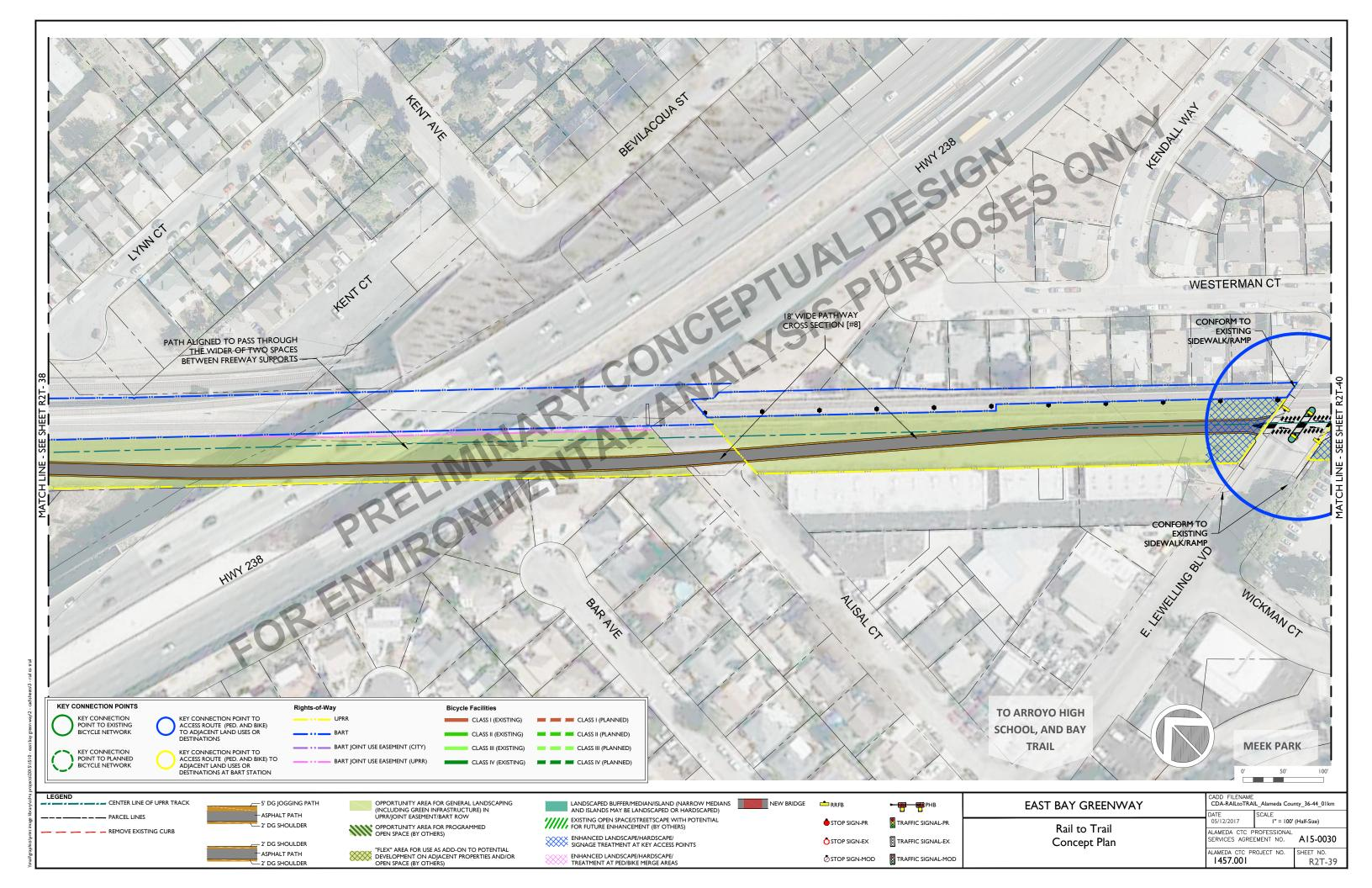


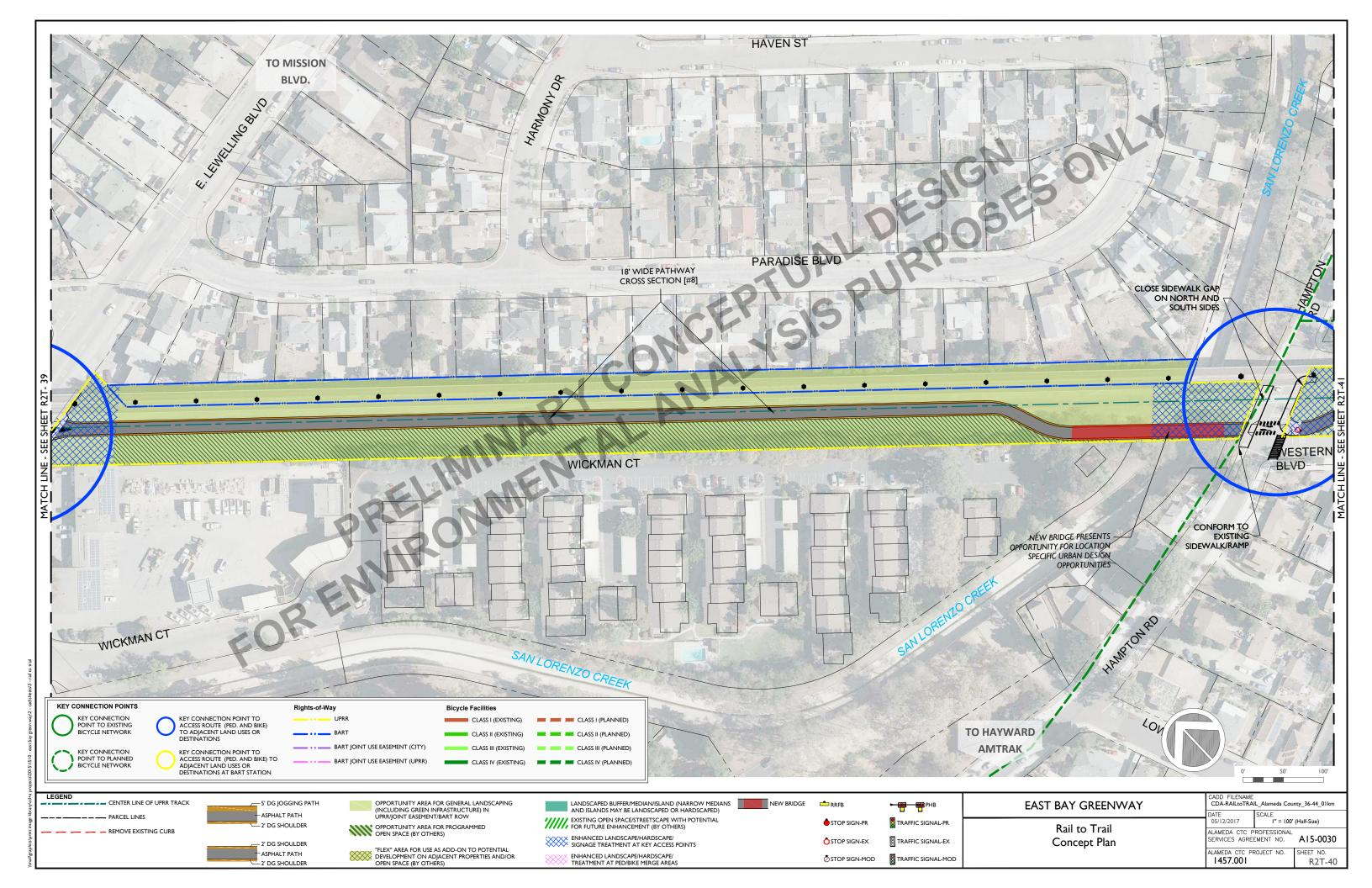


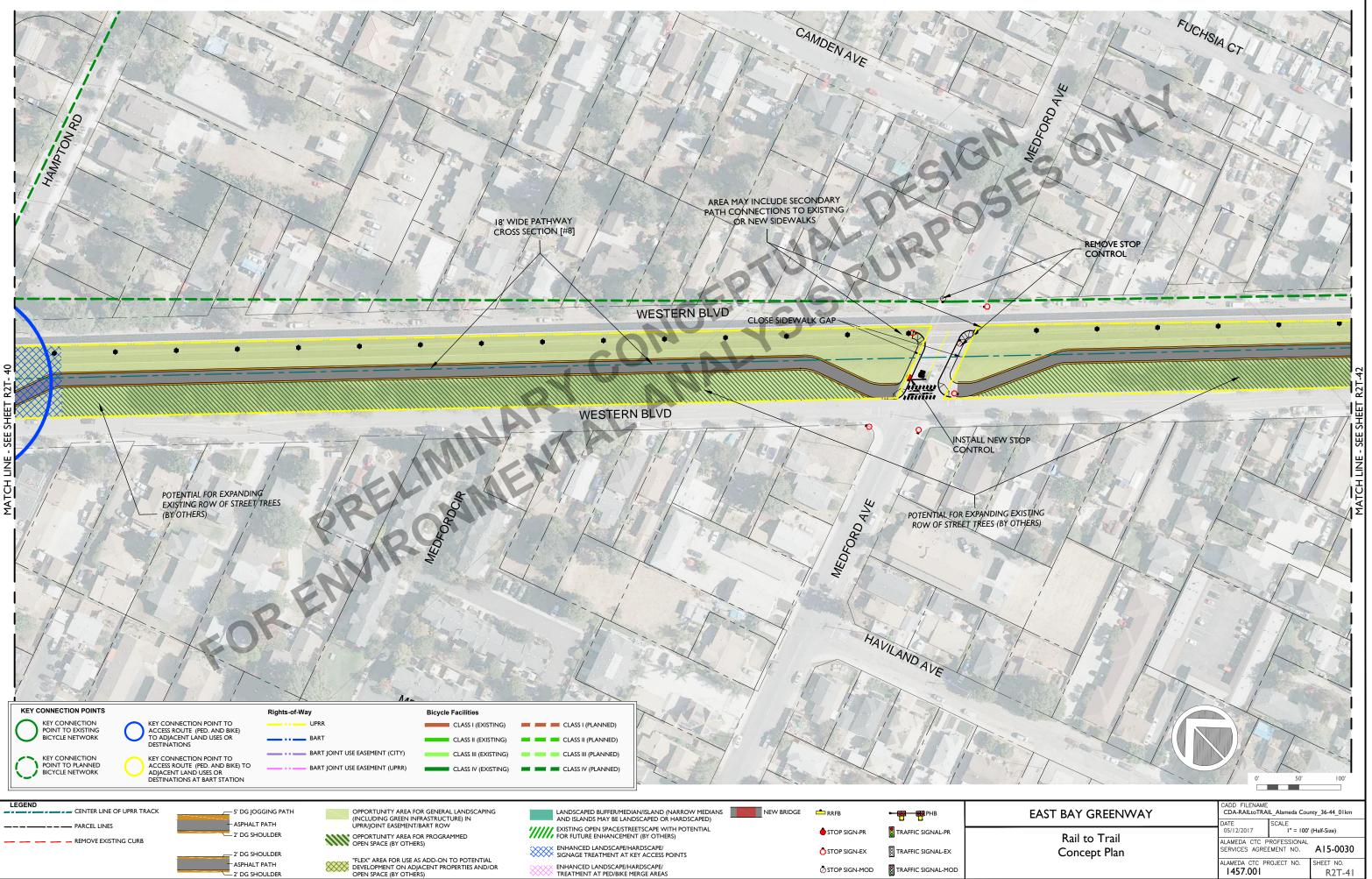




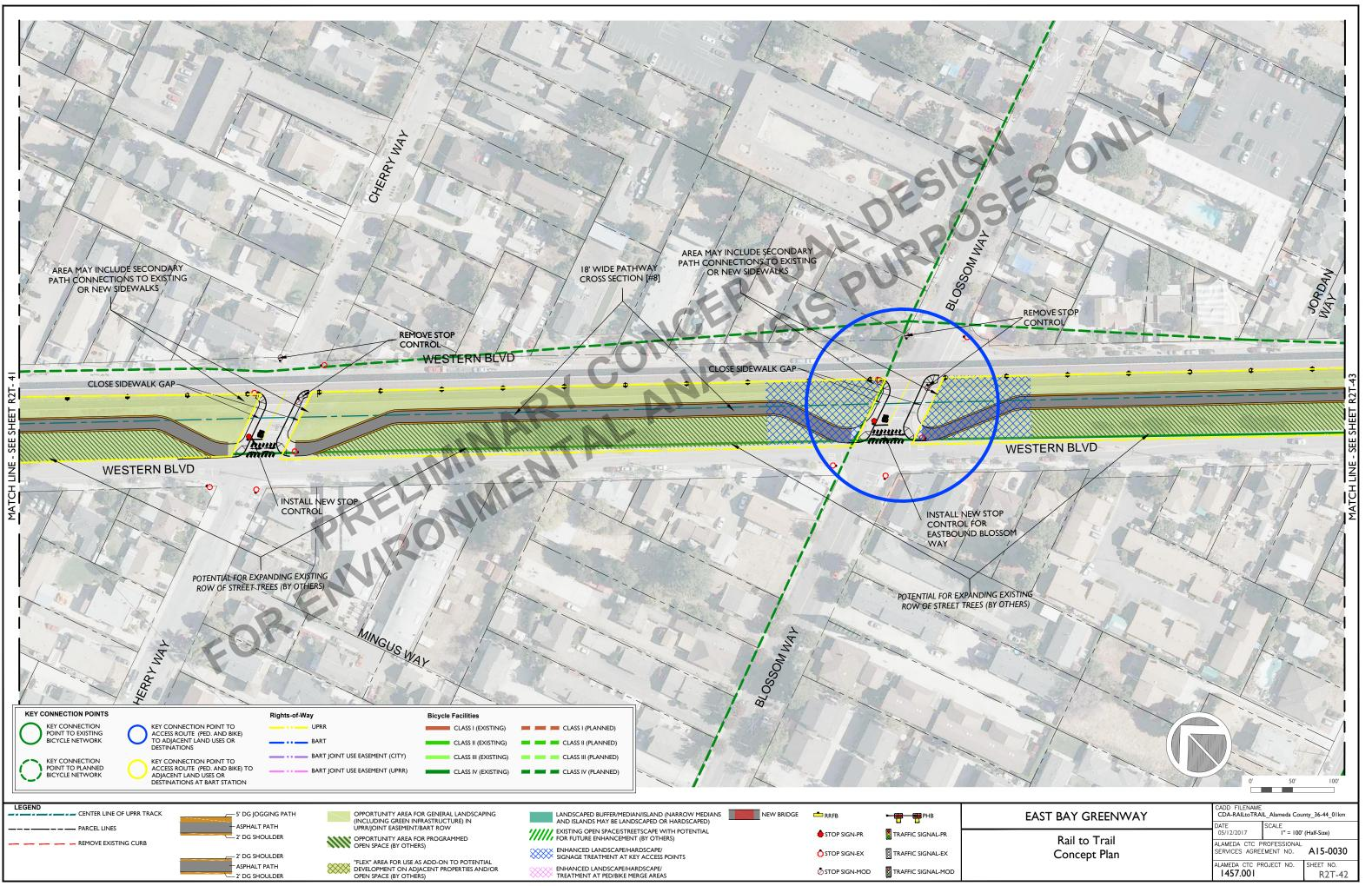






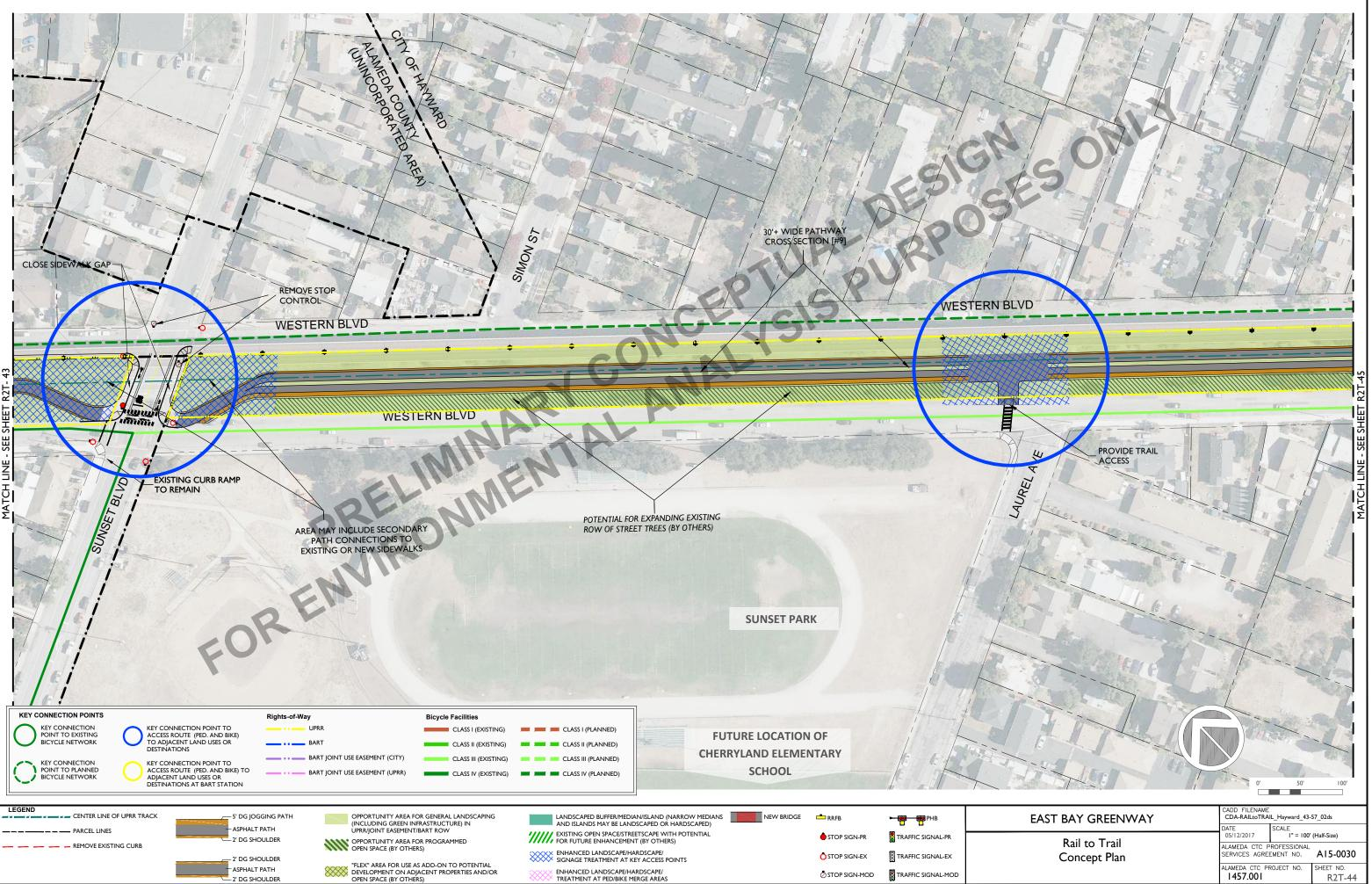


	CADD FILENAME CDA-RAILtoTRAIL_Alameda County_36-44_01km			
_	DATE 05/12/2017	SCALE I" = 100' (Half-Size)		
	ALAMEDA CTC PROFESSIONAL SERVICES AGREEMENT NO. AI5-0030			
	ALAMEDA CTC PF	SHEET NO. R2T-41		

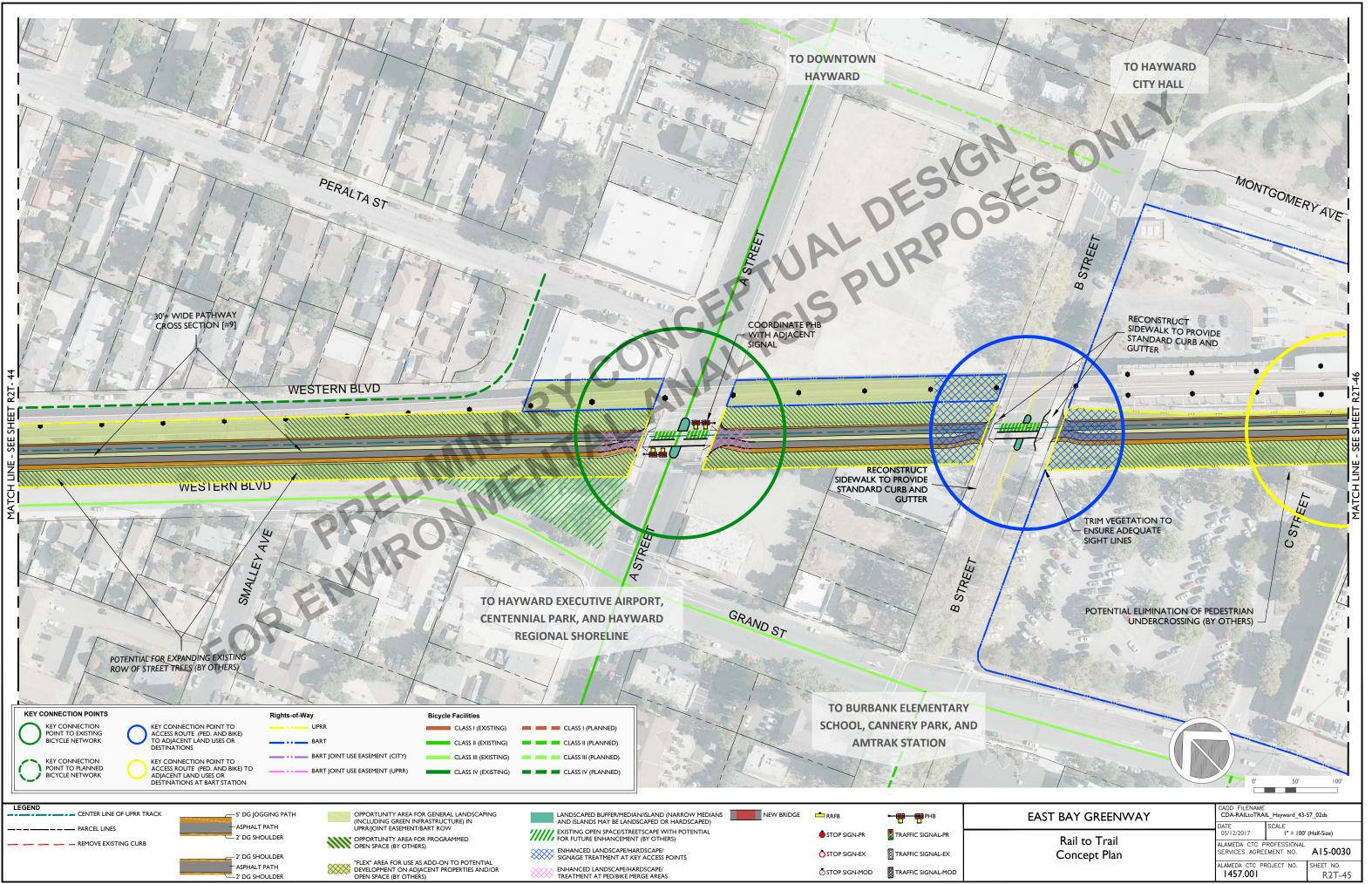




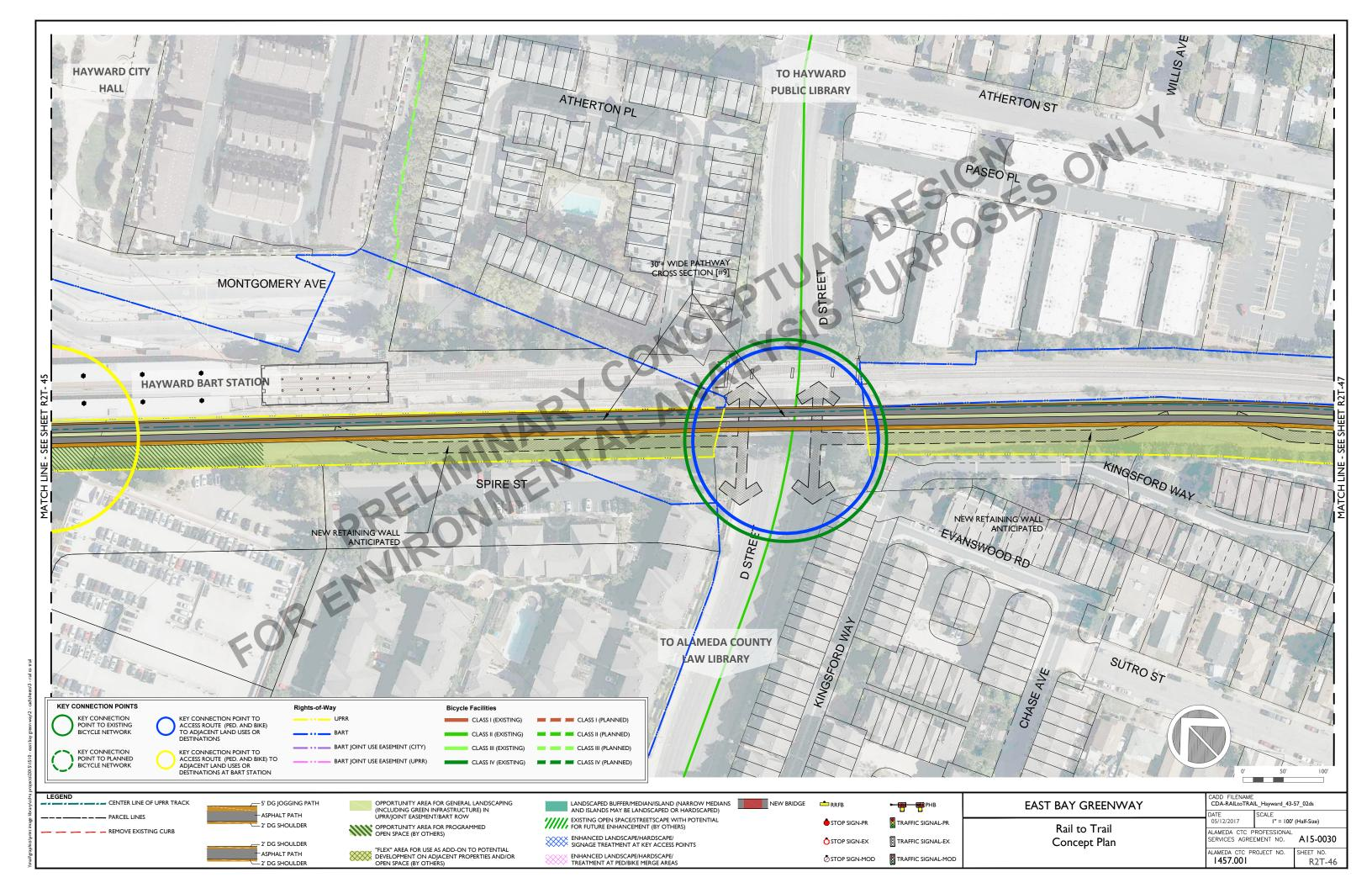
	CDA-RAILtoTRAIL_Hayward_43-57_02ds			
_	DATE 05/12/2017	SCALE I" = 100'	(Half-Size)	
ALAMEDA CTC PROFESSIONAL SERVICES AGREEMENT NO. A15-0030				
	ALAMEDA CTC PROJECT NO.		SHEET NO. R2T-43	

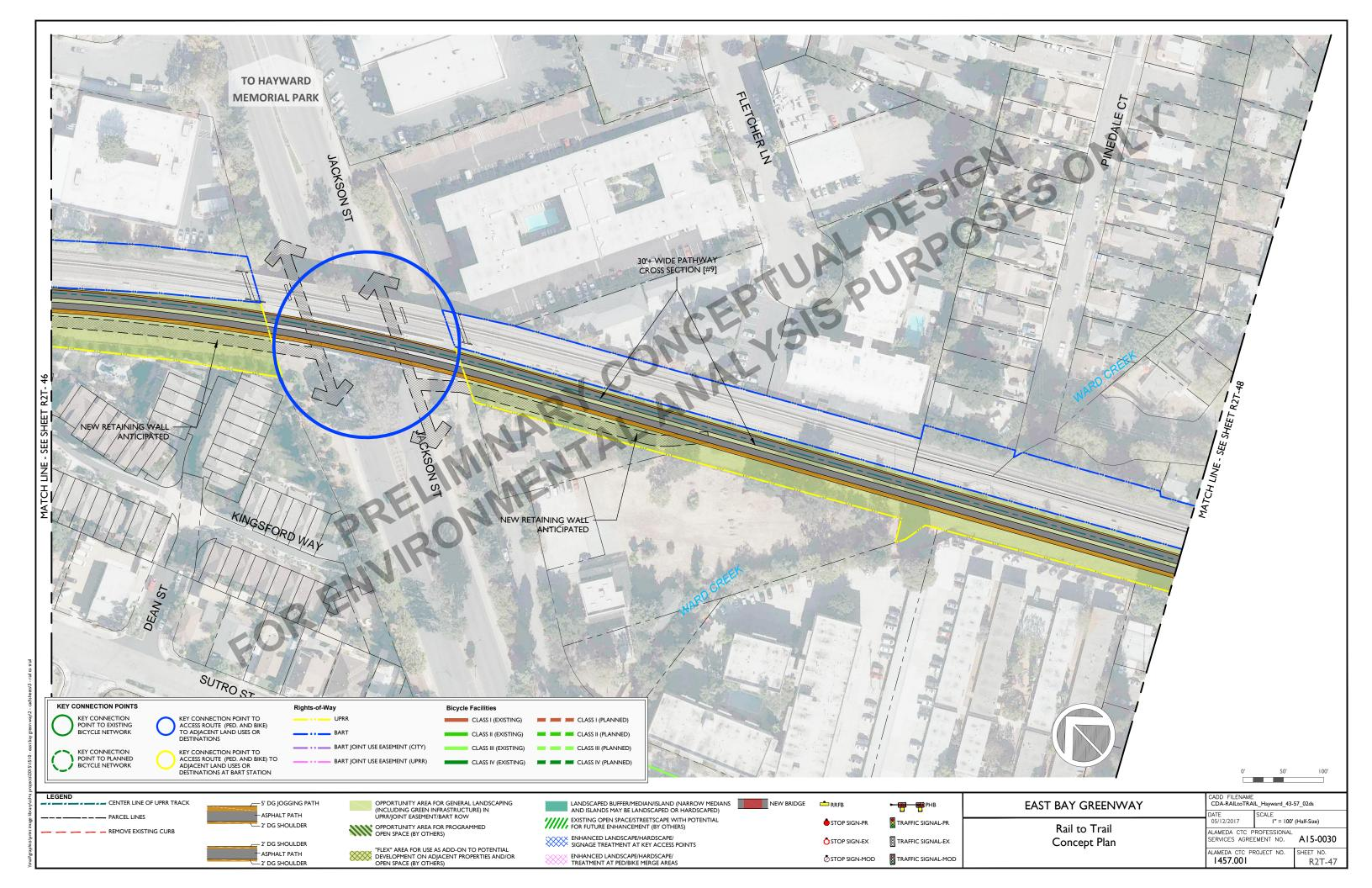


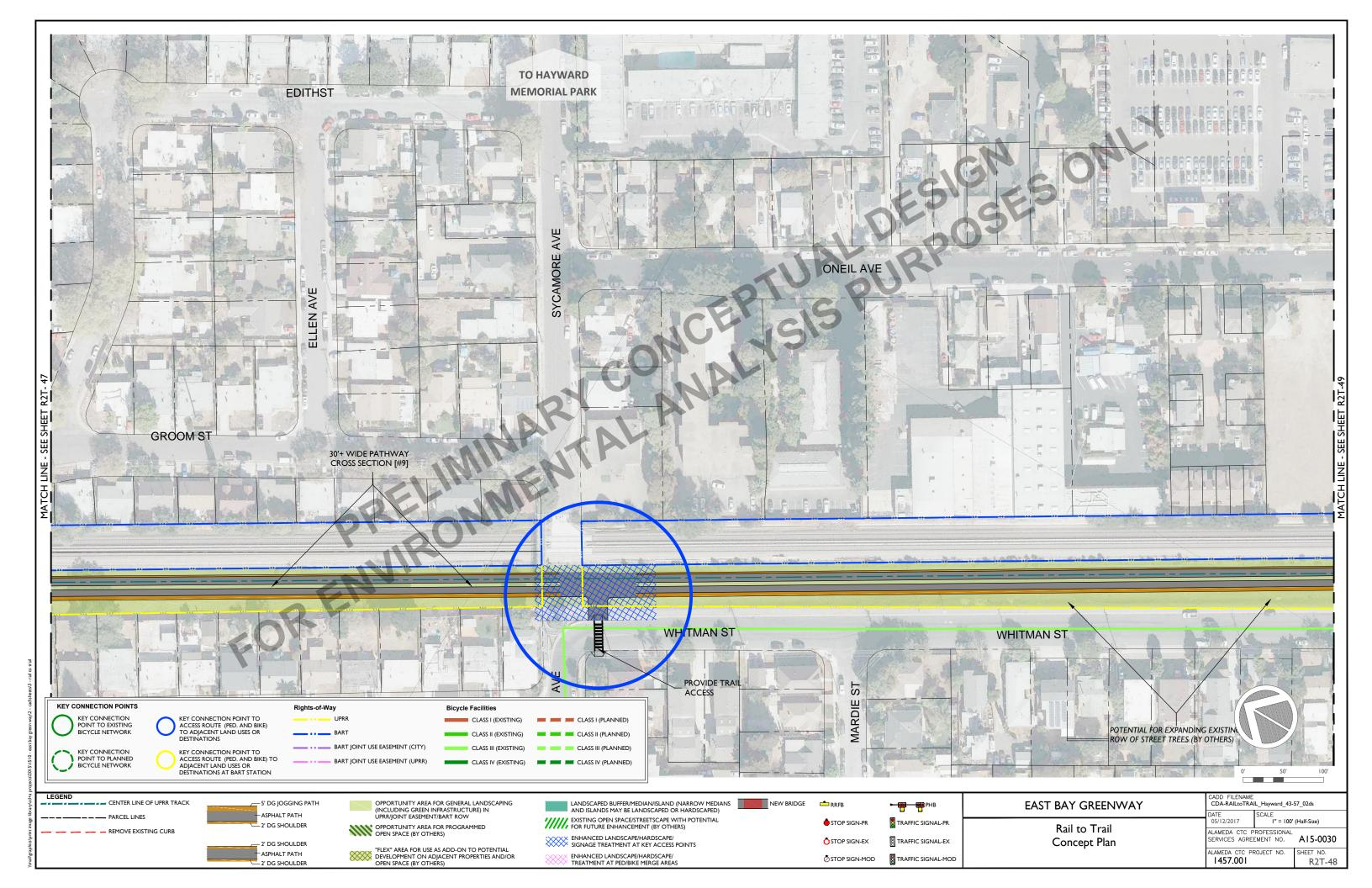
	CADD FILENAME CDA-RAILtoTRAIL_Hayward_43-57_02ds		
_	DATE 05/12/2017	SCALE I" = 100' (Half-Size)	
ALAMEDA CTC PROFESSIONAL SERVICES AGREEMENT NO. AI5-00			
	ALAMEDA CTC PROJECT NO.		SHEET NO. R2T-44

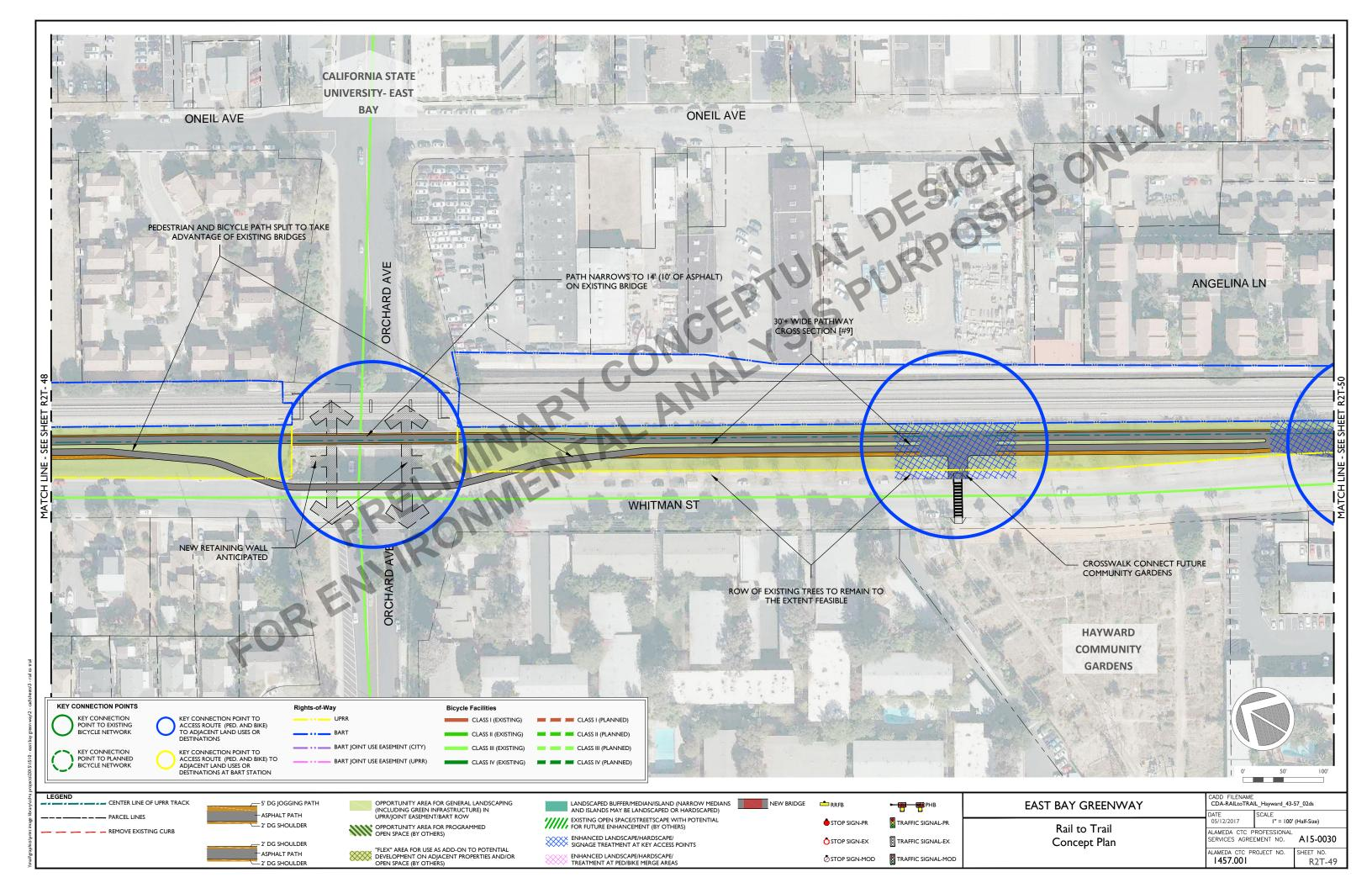


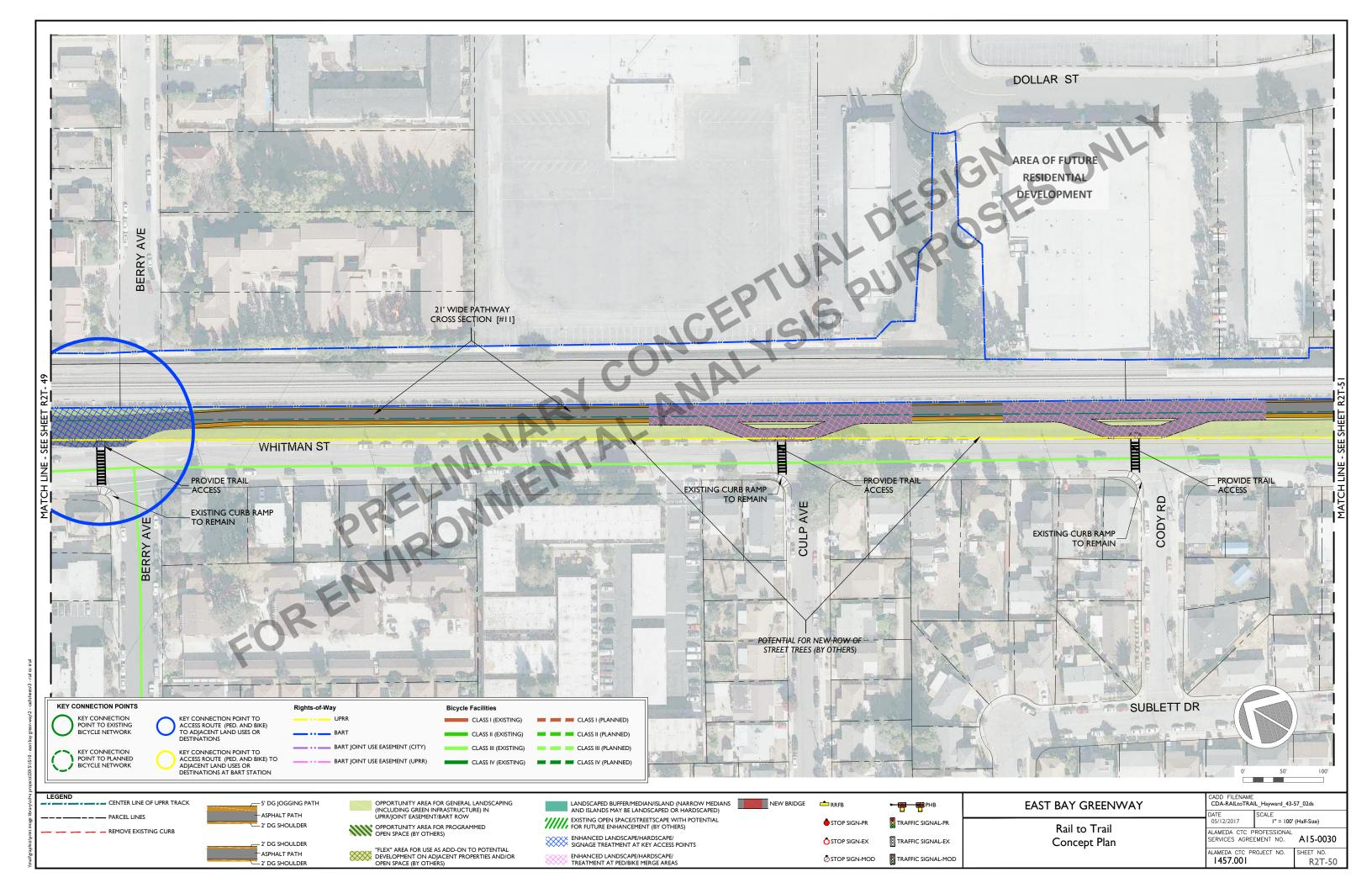
shics\print image library\cd+a projects\2015\1510 - east bay green way\2 - cad\sh

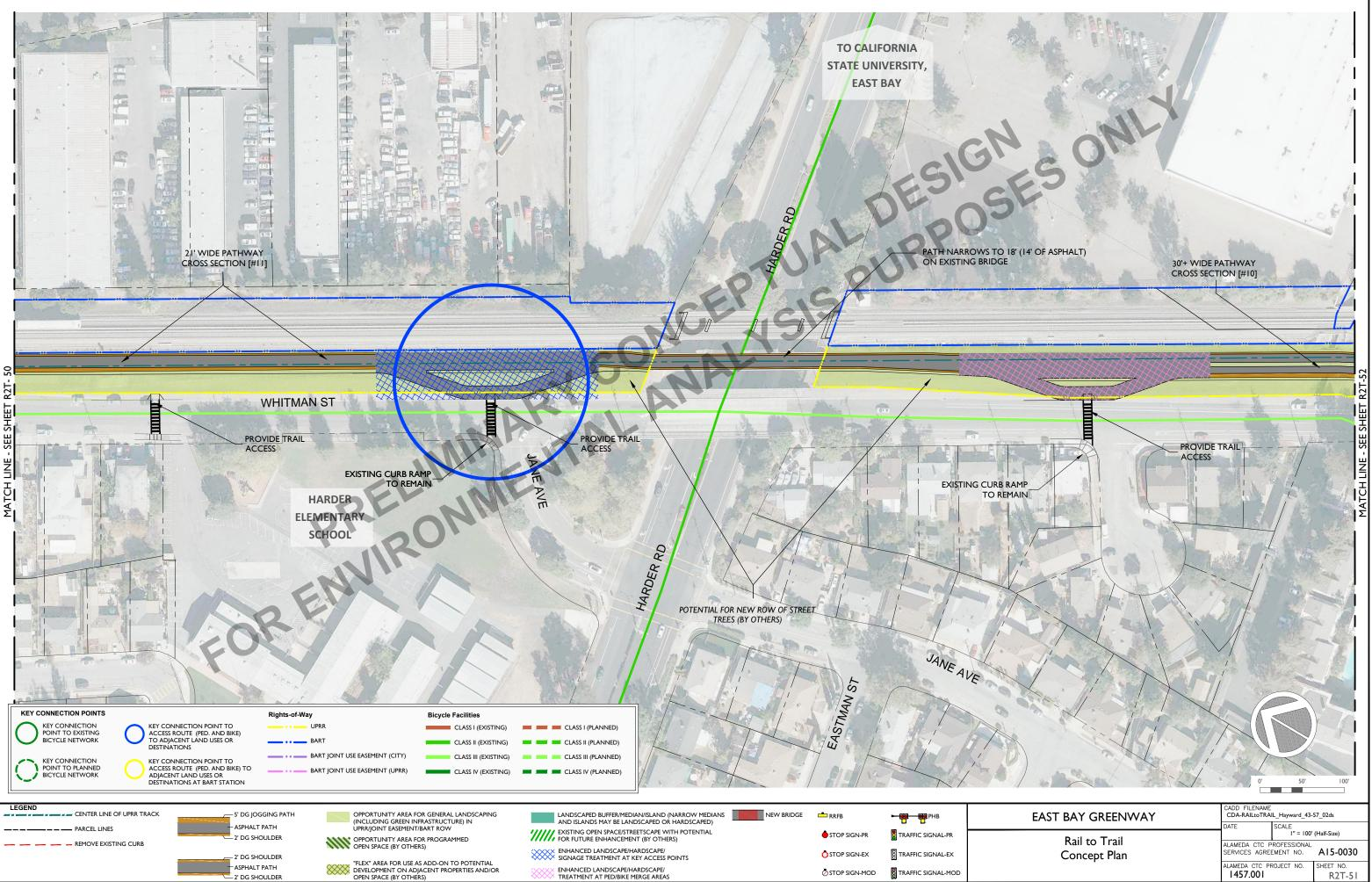




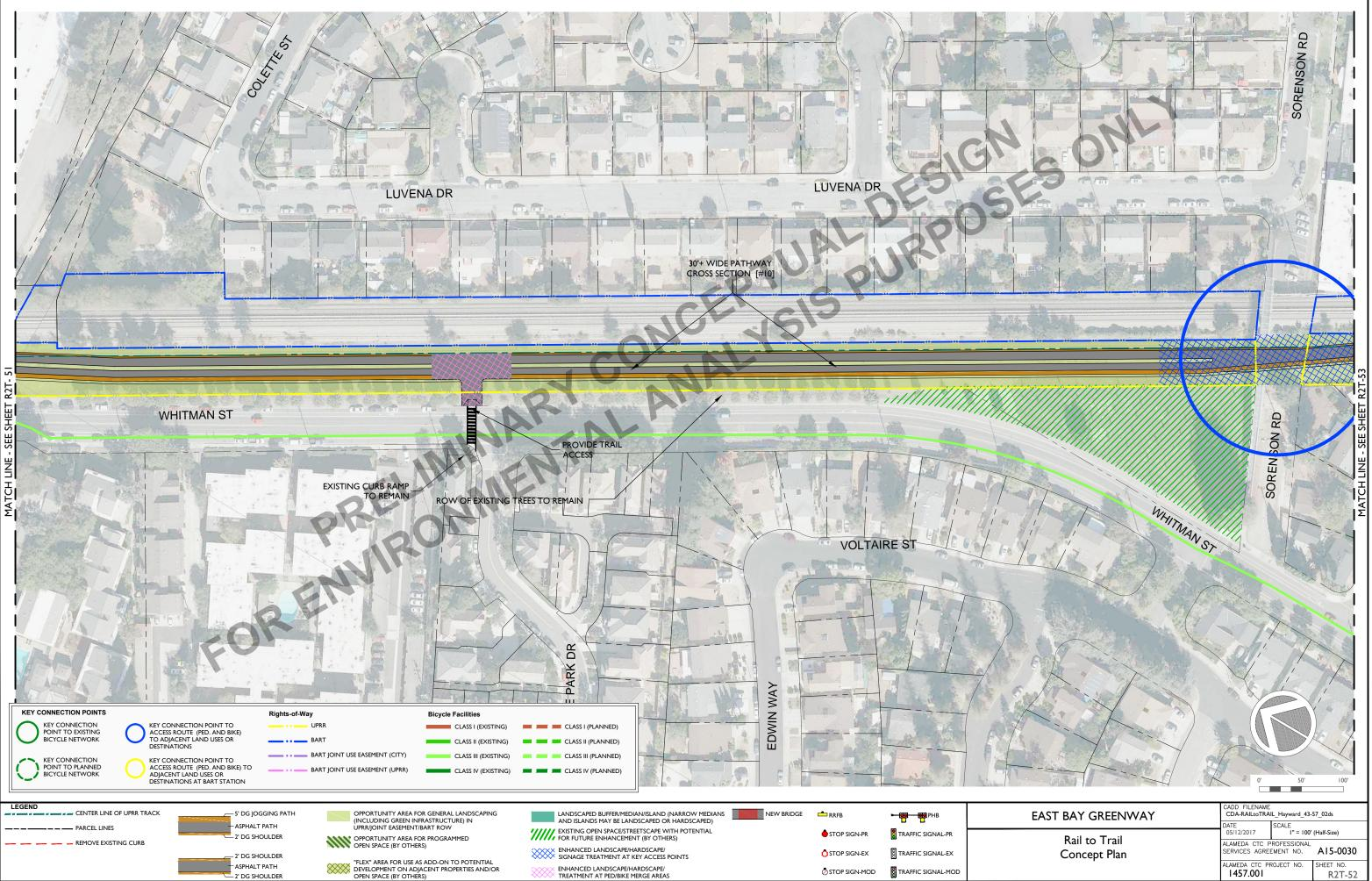






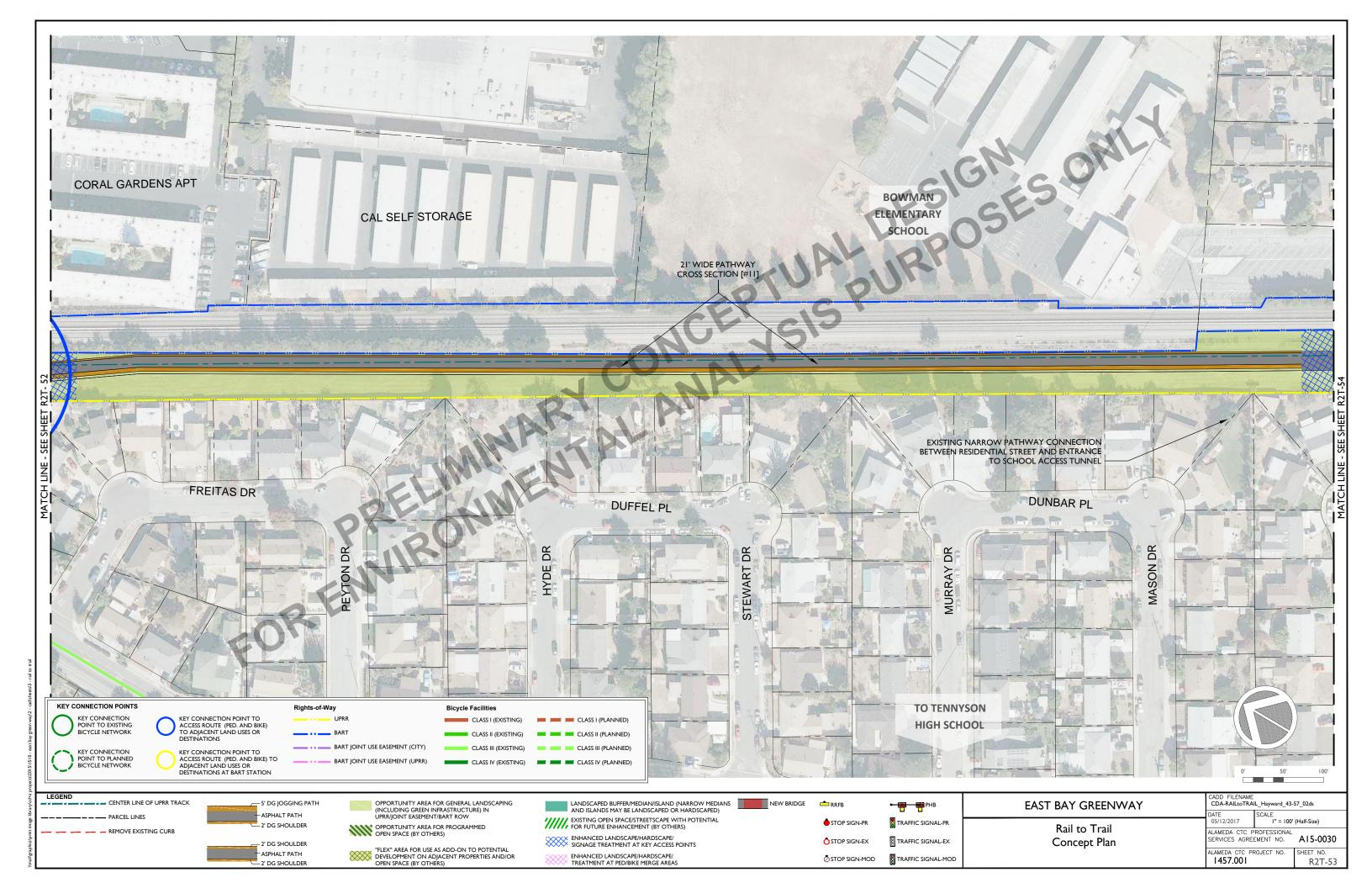


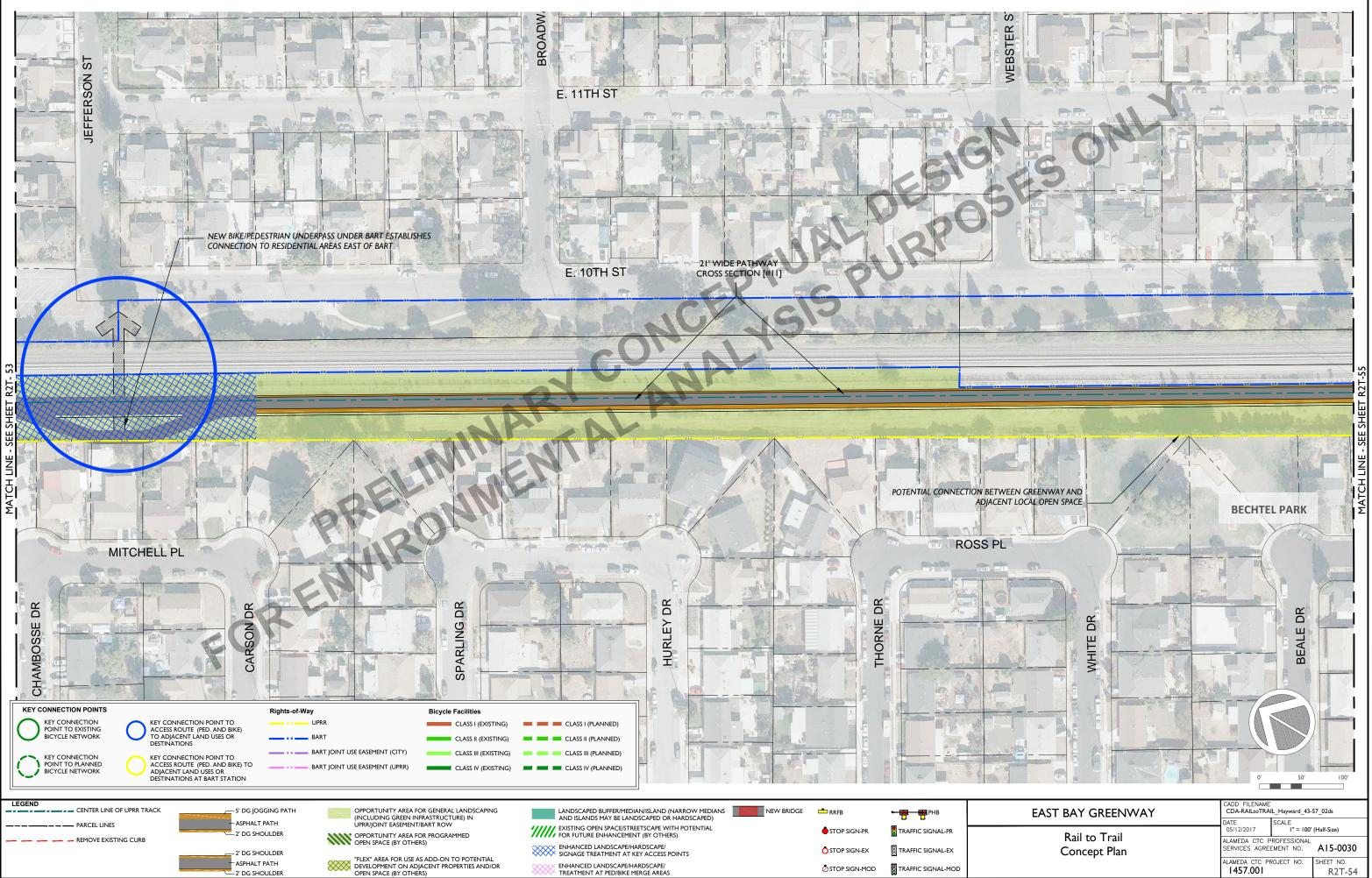
	CDA-RAILtoTRAIL_Hayward_43-57_02ds					
_	DATE	SCALE				
I" = 100' (Half-Size)						
	ALAMEDA CTC P SERVICES AGREE	A15-0030				
	ALAMEDA CTC PF	ROJECT NO.	SHEET NO. R2T-51			



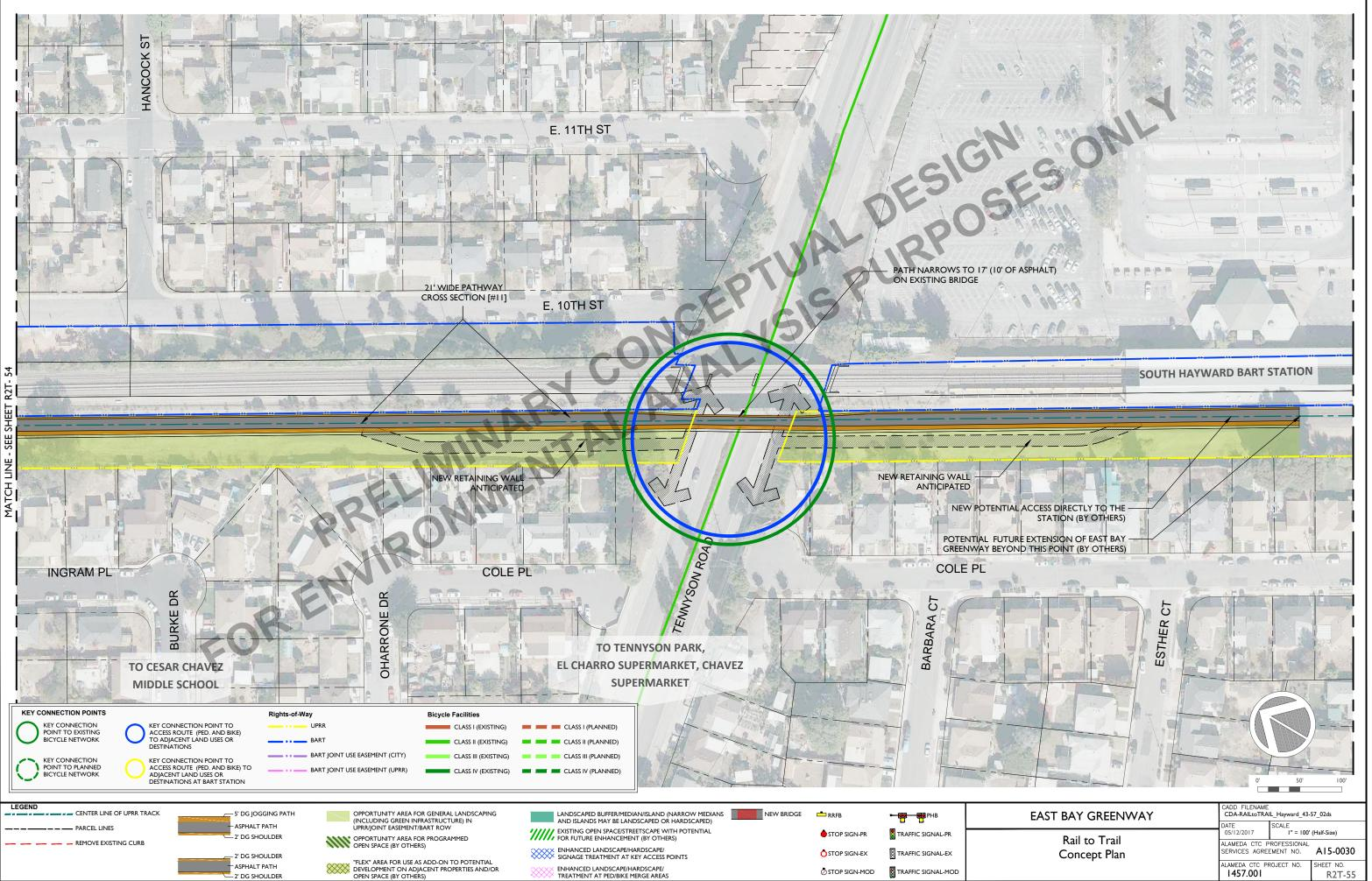
Rail to Trail	
Concept Plan	

	CADD FILENAME CDA-RAILtoTRAIL_Hayward_43-57_02ds DATE SCALE 05/12/2017 I" = 100' (Half-Size)					
_						
ALAMEDA CTC PROFESSIONAL						
	5-0030					
ALAMEDA CTC PROJECT NO. SHEET NO. 1457.001 R2T-						
	1457.001 R2T-52					

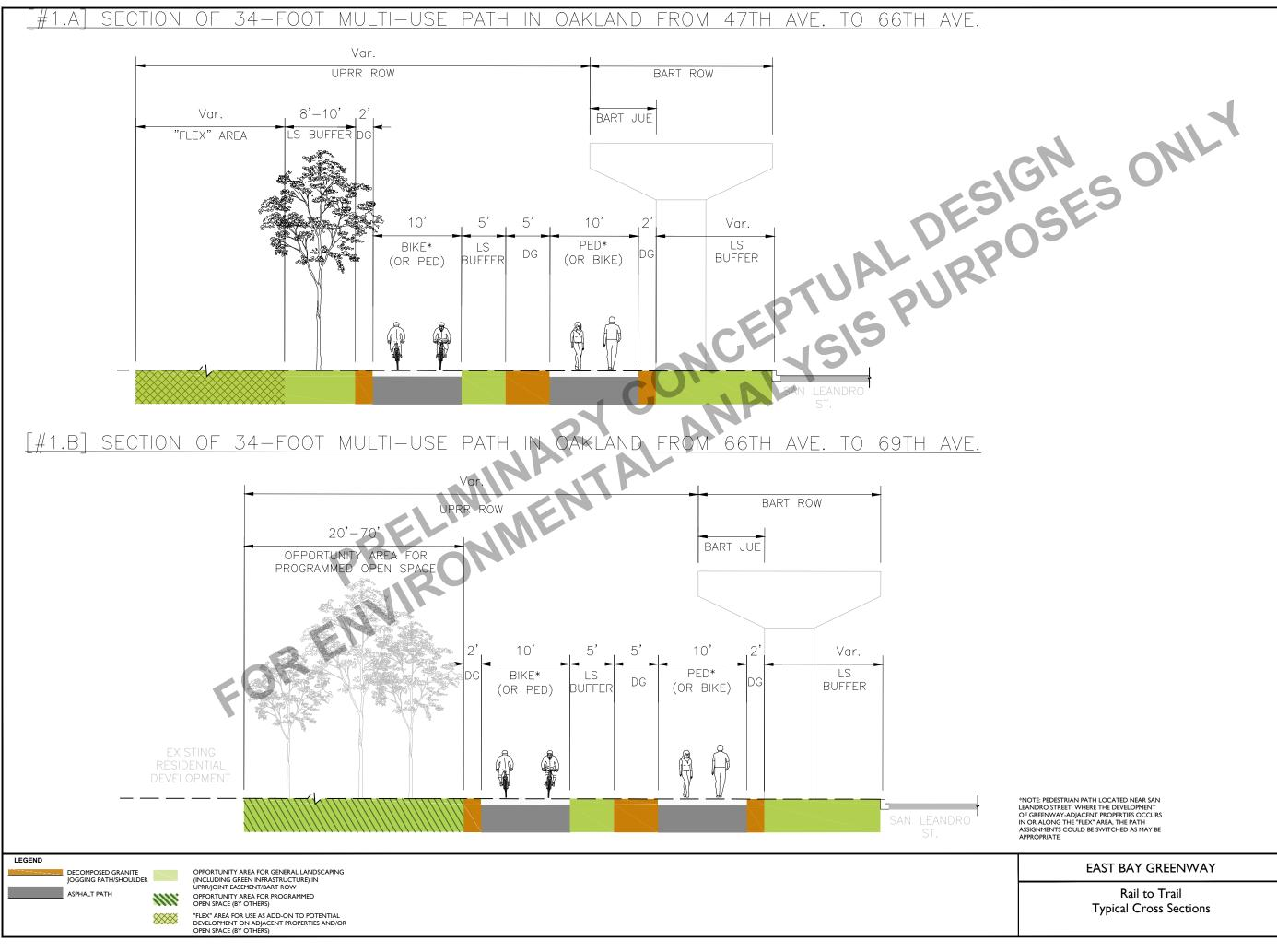




CDA-RAILtoTRA	L_Hayward_43-	57_02ds
DATE 05/12/2017	SCALE I" = 100'	(Half-Size)
ALAMEDA CTC P SERVICES AGREE		A15-0030
ALAMEDA CTC PROJECT NO. 1457.001		SHEET NO. R2T-54



EAST BAY GREENWAY	CDA-RAILtoTRA	CADD FILENAME CDA-RAILtoTRAIL_Hayward_43-57_02ds		
	DATE	SCALE	(1) ((2))	
Rail to Trail Concept Plan	05/12/2017 I" ALAMEDA CTC PROFESSI SERVICES AGREEMENT N			
	ALAMEDA CTC P 1457.001	ROJECT NO.	SHEET NO. R2T-55	




N PATH LOCATED NEAR SAN	
WHERE THE DEVELOPMENT	
ACENT PROPERTIES OCCURS	
"FLEX" AREA, THE PATH	
JLD BE SWITCHED AS MAY BE	

0'	2.5'	5'

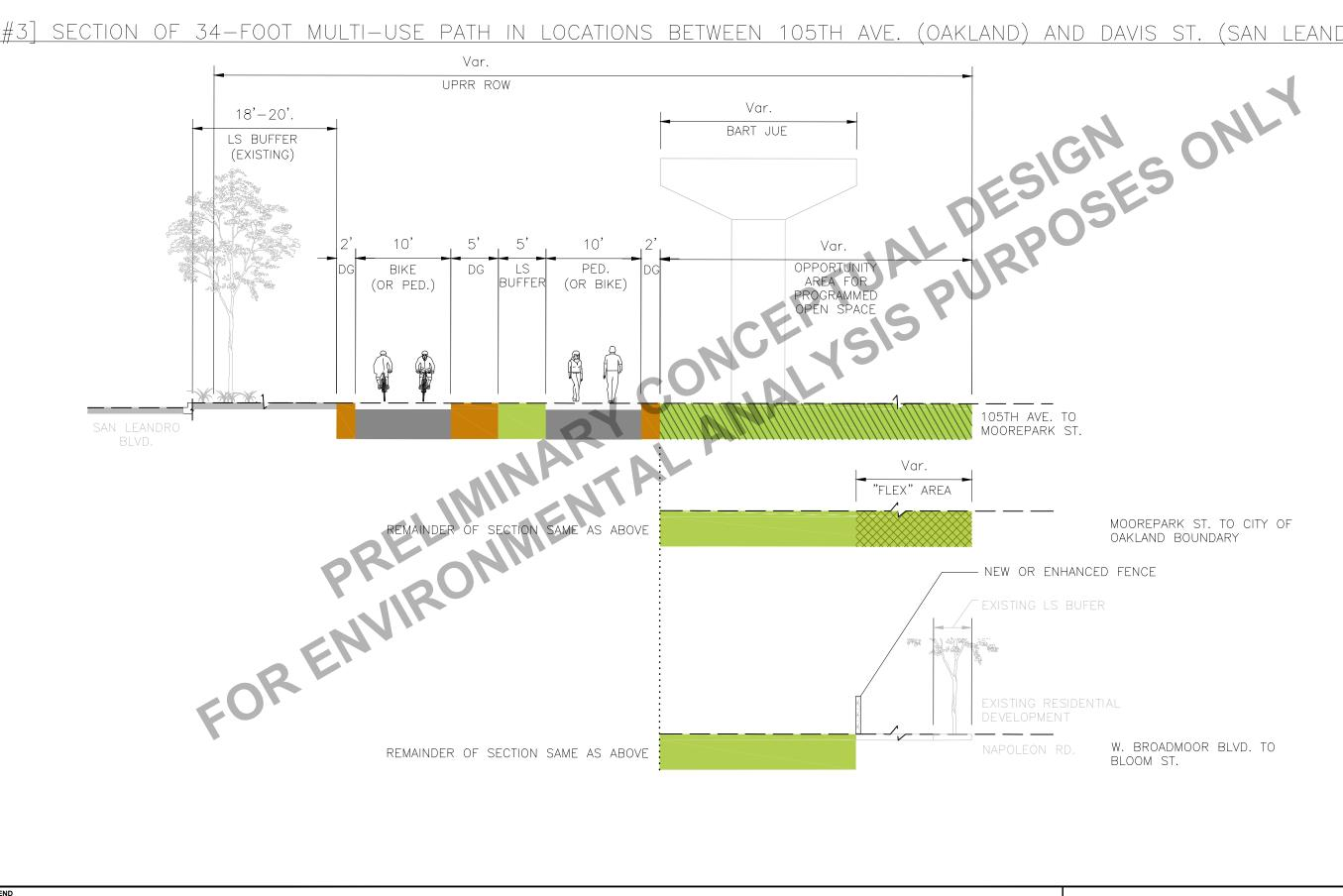
	CADD FILENAME CDA-RAILtoTRA	L_Sections-05k	m			
DATE SCALE 05/12/2017 I" = 10' (Half-Si						
ALAMEDA CTC PROFESSIONAL SERVICES AGREEMENT NO. AI5-0030						
						ALAMEDA CTC PROJECT NO. SHEET NO.
	1457.001 R2T-X01					

[#2] section of 25-foot multi-use path in oakland along existing mup between 77th ave. to 85th ave.



	0'	2.5'	5'
EAST BAY GREENWAY	CADD FILENAME CDA-RAILtoTRA		m
	DATE 05/12/2017	SCALE	1" = 10' (Half-Size)
Rail to Trail Typical Cross Sections	ALAMEDA CTC PROFESSIONAL SERVICES AGREEMENT NO. AIS		A15-0030
<i></i>	ALAMEDA CTC P 1457.001	ROJECT NO.	SHEET NO. R2T-X02





LEGEND

DECOMPOSED GRANITE **IOGGING PATH/SHOULDER** SPHALT PATH

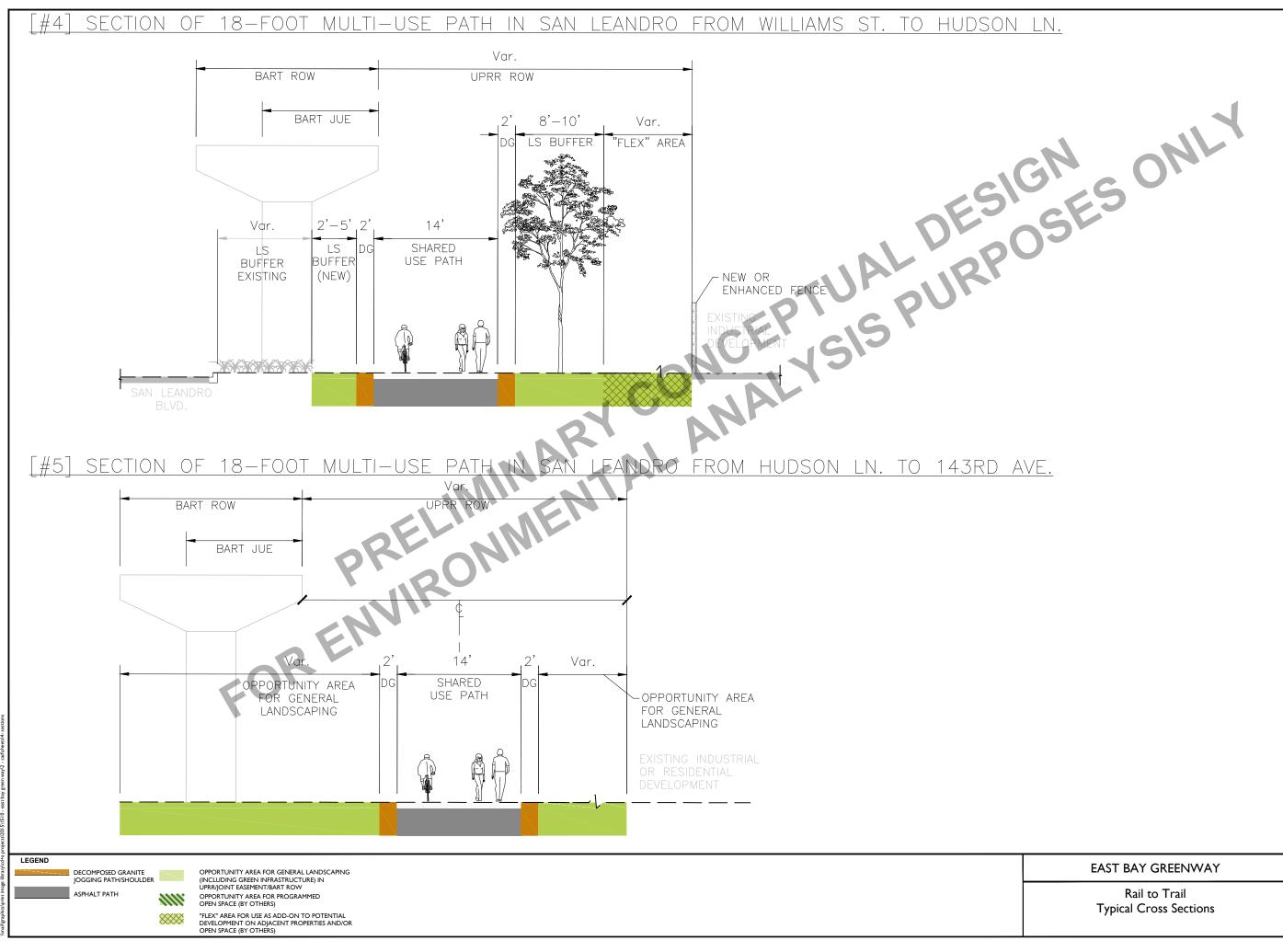
1111.

 \otimes

OPPORTUNITY AREA FOR GENERAL LANDSCAPING (INCLUDING GREEN INFRASTRUCTURE) IN UPRR/JOINT EASEMENT/BART ROW OPPORTUNITY AREA FOR PROGRAMMED OPEN SPACE (BY OTHERS) "FLEX" AREA FOR USE AS ADD-ON TO POTENTIAL DEVELOPMENT ON ADJACENT PROPERTIES AND/OR OPEN SPACE (BY OTHERS)


(SAN LEANDRO)

		2.3	
EAST BAY GREENWAY	CADD FILENAME CDA-RAILtoTRA		m
	DATE	SCALE	
Rail to Trail	05/12/2017		1" = 10' (Half-Size)
	ALAMEDA CTC F	PROFESSIONAL	
Typical Cross Sections	SERVICES AGRE	EMENT NO.	A15-0030
71	ALAMEDA CTC P	ROJECT NO.	SHEET NO.
	1457.001		R2T-X03



EAST BAY GREENWAY	CADD FILENAME CDA-RAILtoTRAIL_Sections-05km		
	DATE 05/12/2017	SCALE	1" = 10' (Half-Size)
Rail to Trail	ALAMEDA CTC F	PROFESSIONAL	()
		A15-0030	
,,	ALAMEDA CTC P	ROJECT NO.	SHEET NO.
	1457.001		R2T-X04

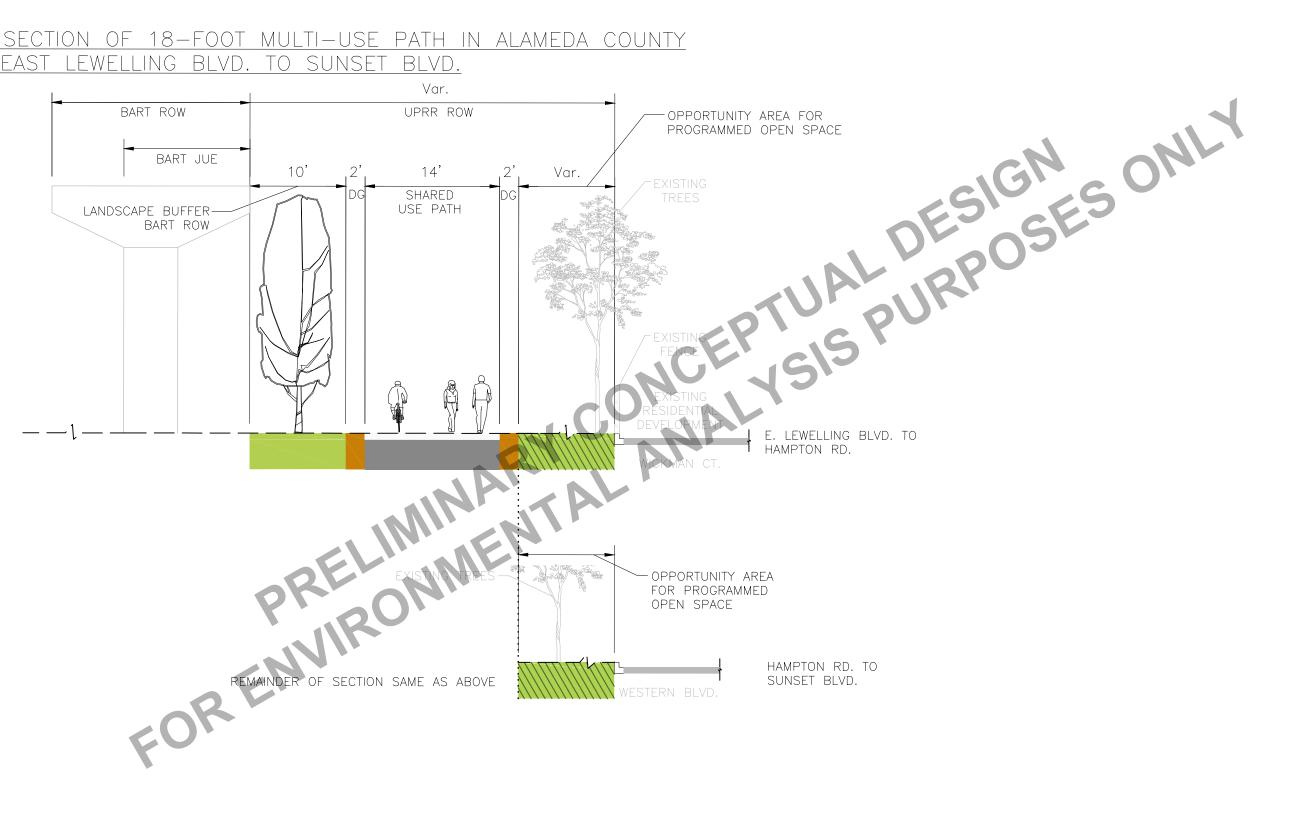
0' 2.5' 5'



EAST BAY GREENWAY	CADD FILENAME CDA-RAILtoTRAIL_Sections-05km		
	DATE	SCALE	
Rail to Trail	05/12/2017		1" = 10' (Half-Size)
Kall to Trail	ALAMEDA CTC PROFESSIONAL		
Typical Cross Sections	SERVICES AGRE	EMENT NO.	A15-0030
,1	ALAMEDA CTC P	ROJECT NO.	SHEET NO.
	1457.001		R2T-X05

2.5'





LEGEND

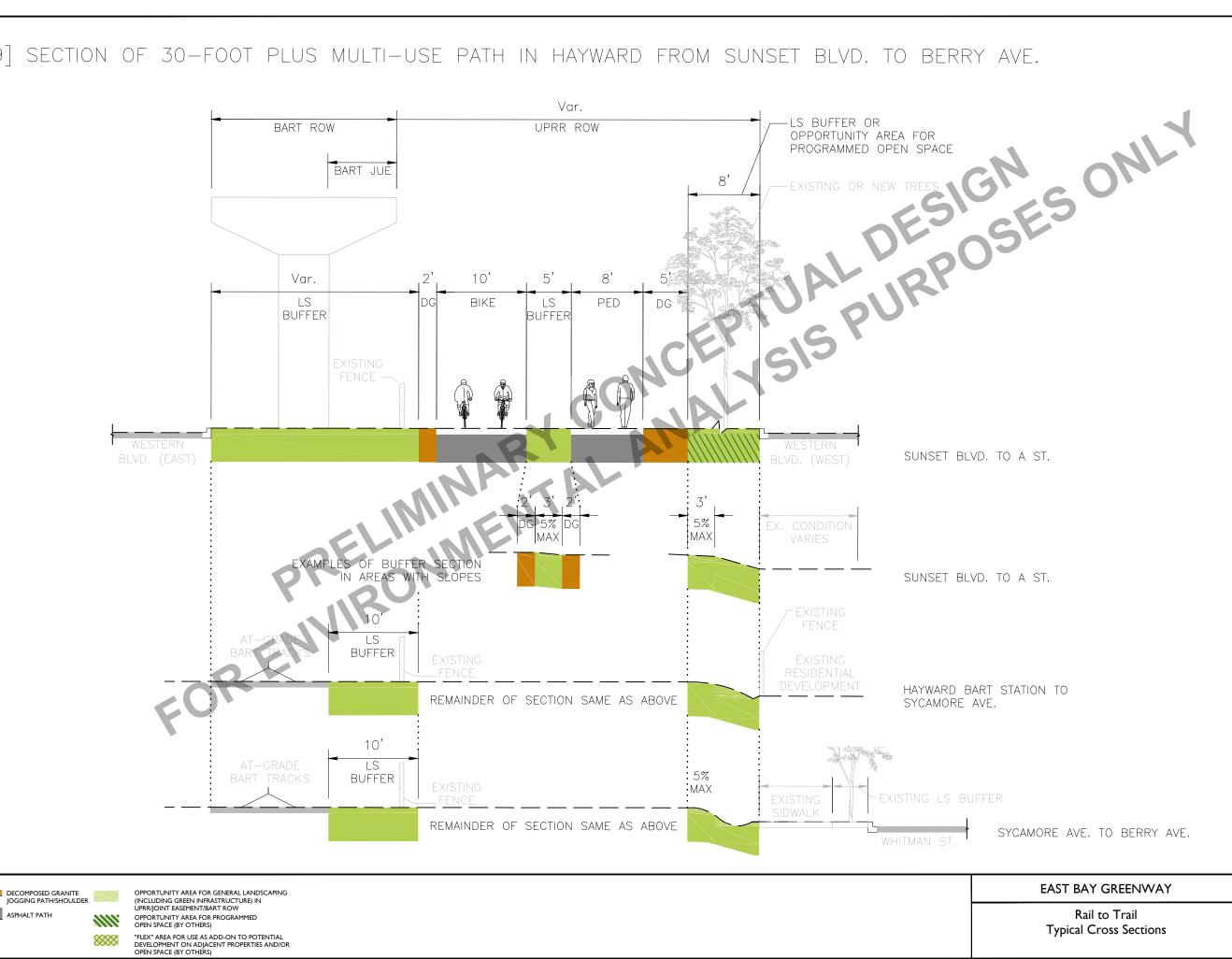
DECOMPOSED GRANITE **IOGGING PATH/SHOULDER** ASPHALT PATH

 \otimes

OPPORTUNITY AREA FOR GENERAL LANDSCAPING (INCLUDING GREEN INFRASTRUCTURE) IN UPRR/JOINT EASEMENT/BART ROW OPPORTUNITY AREA FOR PROGRAMMED OPEN SPACE (BY OTHERS) "FLEX" AREA FOR USE AS ADD-ON TO POTENTIAL DEVELOPMENT ON ADJACENT PROPERTIES AND/OR OPEN SPACE (BY OTHERS)

	0'	2.5'	5'
EAST BAY GREENWAY	CADD FILENAME CDA-RAILtoTRAIL_Sections-05km		
	DATE 05/12/2017	SCALE	I" = 10' (Half-Size)
Rail to Trail Typical Cross Sections	ALAMEDA CTC PROFESSIONAL SERVICES AGREEMENT NO. AI5-0030		
	ALAMEDA CTC PROJECT NO.		SHEET NO. R2T-X06

[#9] SECTION OF 30-FOOT PLUS MULTI-USE PATH IN HAYWARD FROM SUNSET BLVD. TO BERRY AVE.



LEGEND



SYCAMORE AVE. TO BERRY AVE.


CADD FILENAME CDA-RAILtoTRA	ADD FILENAME CDA-RAILtoTRAIL_Sections-05km			
DATE	SCALE			
05/12/2017		I" = 10' (Half-Size)		
ALAMEDA CTC PROFESSIONAL				
SERVICES AGREEMENT NO. AI5-0030				
ALAMEDA CTC PROJECT NO.		SHEET NO. R2T-X07		

2.5'

EAST BAY GREENWAY Rail to Trail

Typical Cross Sections

[#10] SECTION OF 30-FOOT PLUS MULTI-USE PATH IN HAYWARD FROM HARDER RD. TO SORENSON RD.



LEGEND

DECOMPOSED GRANITE IOGGING PATH/SHOULDER SPHALT PATH

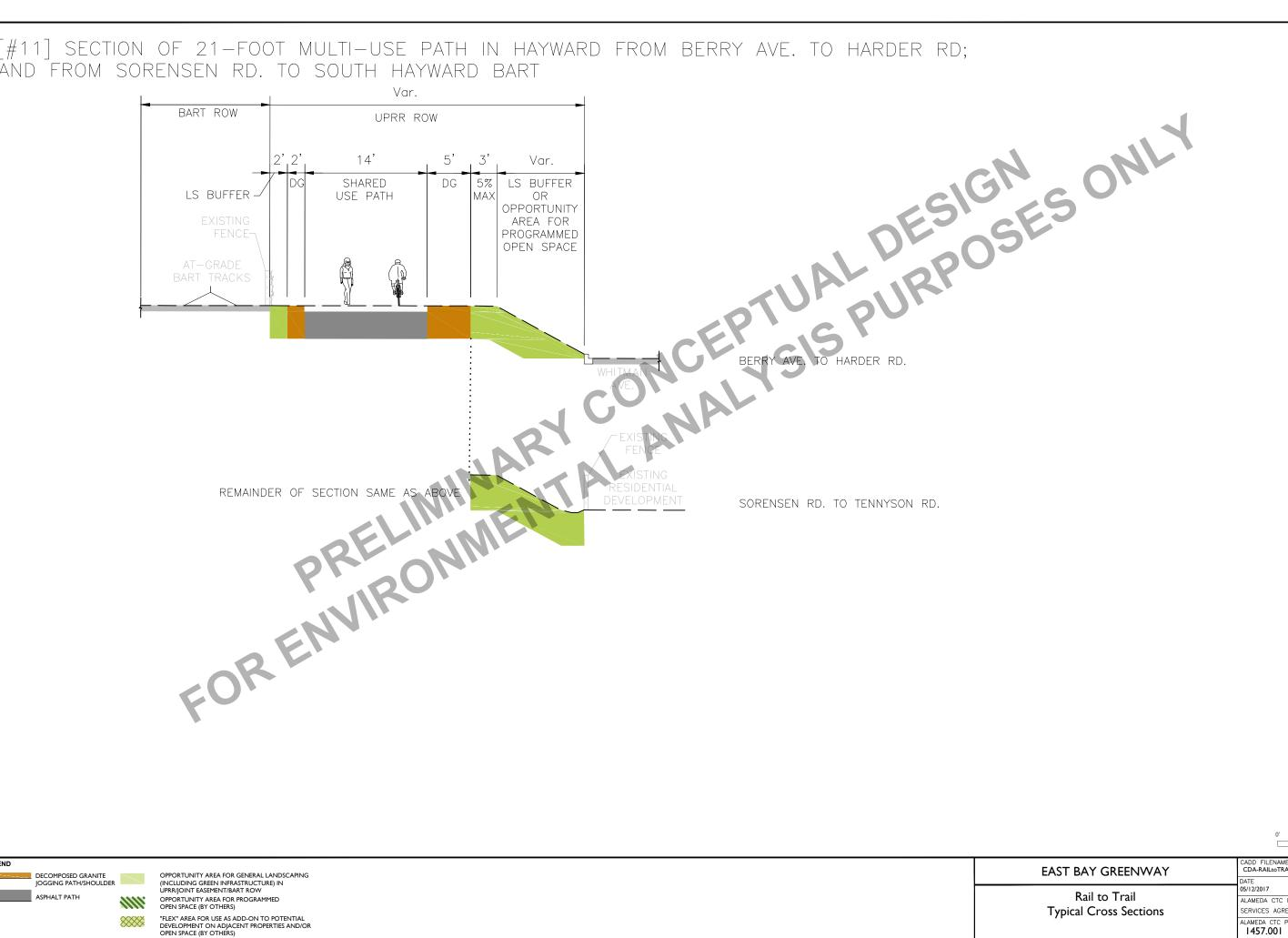
 \otimes

UPRR/JOINT EASEMENT/BART ROW OPPORTUNITY AREA FOR PROGRAMMED OPEN SPACE (BY OTHERS) "FLEX" AREA FOR USE AS ADD-ON TO POTENTIAL DEVELOPMENT ON ADJACENT PROPERTIES AND/OR OPEN SPACE (BY OTHERS)



	0'	2.5'	5'
EAST BAY GREENWAY	CADD FILENAME CDA-RAILtoTRAIL_Sections-05km		
Rail to Trail Typical Cross Sections	DATE 05/12/2017	SCALE	1" = 10' (Half-Size)
	ALAMEDA CTC PROFESSIONAL SERVICES AGREEMENT NO. AI5-0030		
	ALAMEDA CTC PROJECT NO.		SHEET NO. R2T-X08

[#11] SECTION OF 21-FOOT MULTI-USE PATH IN HAYWARD FROM BERRY AVE. TO HARDER RD; AND FROM SORENSEN RD. TO SOUTH HAYWARD BART



LEGEND



EAST BAY GREENWAY	CADD FILENAME CDA-RAILtoTRAIL_Sections-05km		
	DATE 05/12/2017	SCALE	1" = 10' (Half-Size)
Rail to Trail	ALAMEDA CTC PROFESSIONAL		
Typical Cross Sections	SERVICES AGREEMENT NO. AI5-0030		
<i>,</i> ,,			SHEET NO.
	1457.001		R2T-X09

)' 2.5'